Appendix 51

Whale Tail Interim Closure and Reclamation Plan Version 4



Meadowbank Division

WHALE TAIL PIT PROJECT

Interim Closure and Reclamation Plan

JULY 2020 VERSION_4

TABLE OF CONTENTS

Table of Conte	nts	
List of Tables		vi i
List of Figures		vii
Document Cor	ntrol	viii
1.0	SECTION 1 • PLAIN LANGUAGE SUMMARY	1
1.1	Closure and Reclamation Activities	9
1.2	Monitoring and Maintenance Plans	9
1.3	Cost Estimate	9
2.0	SECTION 2 • INTRODUCTION	10
2.1	Background	10
2.2	Regulatory Framework	13
2.3	Purpose and Scope of the Closure and Reclamation Plan	13
2.4	Goal of the Closure and Reclamation Plan	14
2.5	Closure and Reclamation Planning Team	15
2.6	Consultation and Engagement	15
2.6.1	Incorporation of Inuit Qaujimajatuqangit	15
2.7	Regulatory Instruments for Closure and Reclamation	16
2.8	Related Management Plans	18
3.0	SECTION 3 • ENVIRONMENT	19
3.1	Atmospheric Environment	19
3.1.1	Climatic Conditions	19
3.1.2	Climate Change	19
3.1.3	Air Quality	19
3.1.4	Noise	19
3.2	Physical (Terrestrial) Environment	19
3.2.1	Topography and Lake Bathymetry	19
3.2.2	Terrain and Soil	19
3.2.3	Geotechnical Characteristics	19
3.2.4	Permafrost	20

3.2.5	Hydrology	21
3.2.6	Geology	24
3.2.7	Hydrogeology	24
3.2.8	Seismicity	26
3.3	Chemical Environment	26
3.3.1	Surface Water and Sediment Quality	26
3.3.2	Water Quality	26
3.3.3	Sediment Quality	28
3.3.4	Groundwater Quality	29
3.3.5	Geochemical Characterization of Waste Rock	30
3.3.6	Geochemical Characteristics of Ore and Tailings	31
3.3.7	Geochemical Characterization of Overburden	31
3.4	Biological Environment	31
3.4.1	Vegetation	31
3.4.2	Terrestrial Wildlife	32
3.4.3	Avifauna	32
3.4.4	Aquatic Life	32
4.0	SECTION 4 • PROJECT DESCRIPTION	34
4.1	Location and Access	34
4.2	Site History	34
4.3		
4.5	Site Geology	34
4.4	Site Geology Project Summary	
		35
4.4	Project Summary	35
4.4 4.5	Project Summary Project Components Description	35 37 37
4.4 4.5 4.5.1	Project Summary Project Components Description Underground Mine Workings	
4.4 4.5 4.5.1 4.5.2	Project Summary Project Components Description Underground Mine Workings Open Pit Mine Workings	
4.4 4.5 4.5.1 4.5.2 4.5.3	Project Summary Project Components Description Underground Mine Workings Open Pit Mine Workings Waste Rock and Overburden Storage Facilities	
4.4 4.5 4.5.1 4.5.2 4.5.3 4.5.4	Project Summary Project Components Description Underground Mine Workings Open Pit Mine Workings Waste Rock and Overburden Storage Facilities Buildings and Equipment	
4.4 4.5 4.5.1 4.5.2 4.5.3 4.5.4 4.5.5	Project Summary Project Components Description Underground Mine Workings Open Pit Mine Workings Waste Rock and Overburden Storage Facilities Buildings and Equipment Mine Infrastructure	
4.4 4.5 4.5.1 4.5.2 4.5.3 4.5.4 4.5.5 4.5.6	Project Summary	
4.4 4.5 4.5.1 4.5.2 4.5.3 4.5.4 4.5.5 4.5.6 4.5.7	Project Summary Project Components Description. Underground Mine Workings Open Pit Mine Workings Waste Rock and Overburden Storage Facilities Buildings and Equipment. Mine Infrastructure Transportation Routes. Landfill and Other Waste Disposal Areas	

5.1	Definition of Permanent Closure and Reclamation	56
5.2	Permanent Closure and Reclamation Requirements	56
5.2.1	Underground Mine Workings	56
5.2.1.1	Project Component Description	56
5.2.1.2	Pre-Disturbance, Existing, and Final Site Conditions	56
5.2.1.3	Closure Objectives and Criteria	57
5.2.1.4	Consideration of Closure Options and Selection of Closure Activities	57
5.2.1.5	Engineering Work Associated with Selected Closure Activity	57
5.2.1.6	Predicted Residual Effects	58
5.2.1.7	Uncertainties	59
5.2.1.8	Closure and Post-Closure Monitoring, Maintenance, and Reporting	59
5.2.1.9	Contingencies	59
5.2.2	Open Pit Mine Workings	60
5.2.2.1	Project Component Description	60
5.2.2.2	Pre-Disturbance, Existing, and Final Site Conditions	60
5.2.2.3	Closure Objectives and Criteria	60
5.2.2.4	Consideration of Closure Options and Selection of Closure Activities	62
5.2.2.5	Engineering Work Associated with Selected Closure Activity	63
5.2.2.6	Predicted Residual Effects	64
5.2.2.7	Uncertainties	65
5.2.2.8	Closure and Post-Closure Monitoring, Maintenance, and Reporting	66
5.2.2.9	Contingencies	66
5.2.3	Waste Rock and Overburden Storage Facilities	66
5.2.3.1	Project Component Description	66
5.2.3.2	Pre-Disturbance, Existing, and Final Site Conditions	66
5.2.3.3	Closure Objectives and Criteria	67
5.2.3.4	Consideration of Closure Options and Selection of Closure Activities	68
5.2.3.5	Engineering Work Associated with Selected Closure Activity	68
5.2.3.6	Predicted Residual Effects	69
5.2.3.7	Uncertainties	69
5.2.3.8	Closure and Post-Closure Monitoring, Maintenance, and Reporting	70
5.2.3.9	Contingencies	70

5.2.4	Tailings Storage Facility	. 70
5.2.5	Buildings and Equipment	. 71
5.2.5.1	Project Component Description	. 71
5.2.5.2	Pre-Disturbance, Existing, and Final Site Conditions	. 71
5.2.5.3	Closure Objectives and Criteria	. 71
5.2.5.4	Consideration of Closure Options and Selection of Closure Activities	. 72
5.2.5.5	Engineering Work Associated with Selected Closure Activity	. 72
5.2.5.6	Predicted Residual Effects	. 73
5.2.5.7	Uncertainties	. 73
5.2.5.8	Closure and Post-Closure Monitoring, Maintenance, and Reporting	73
5.2.5.9	Contingencies	. 73
5.2.6	Mine Infrastructure	. 73
5.2.7	Transportation Routes	. 74
5.2.7.1	Project Component Description	. 74
5.2.7.2	Pre-Disturbance, Existing, and Final Site Conditions	. 74
5.2.7.3	Closure Objectives and Criteria	. 74
5.2.7.4	Consideration of Closure Options and Selection of Closure Activities	75
5.2.7.5	Engineering Work Associated with Selected Closure Activity	75
5.2.7.6	Predicted Residual Effects	. 76
5.2.7.7	Uncertainties	. 76
5.2.7.8	Closure and Post-Closure Monitoring, Maintenance, and Reporting	76
5.2.7.9	Contingencies	. 76
5.2.8	Landfill and Other Waste Disposal Areas	. 76
5.2.8.1	Project Component Description	. 76
5.2.8.2	Pre-Disturbance, Existing, and Final Site Conditions	. 76
5.2.8.3	Closure Objectives and Criteria	. 77
5.2.8.4	Consideration of Closure Options and Selection of Closure Activities	77
5.2.8.5	Engineering Work Associated with Selected Closure Activity	78
5.2.8.6	Predicted Residual Effects	. 78
5.2.8.7	Uncertainties	. 79
5.2.8.8	Closure and Post-Closure Monitoring, Maintenance, and Reporting	. 79
5.2.8.9	Contingencies	. 79

	5.2.9	Water Management Facilities	. 79
	5.2.9.1	Project Component Description	. 79
	5.2.9.2	Pre-Disturbance, Existing, and Final Site Conditions	. 79
	5.2.9.3	Closure Objectives and Criteria	. 79
	5.2.9.4	Consideration of Closure Options and Selection of Closure Activities	. 81
	5.2.9.5	Engineering Work Associated with Selected Closure Activity	. 81
	5.2.9.6	Predicted Residual Effects	. 83
	5.2.9.7	Uncertainties	. 83
	5.2.9.8	Closure and Post-Closure Monitoring, Maintenance, and Reporting	. 83
	5.2.9.9	Contingencies	. 83
	5.2.10	Quarries and Borrow Sites	. 84
6.0		SECTION 6 • PROGRESSIVE RECLAMATION	86
6.	1	Definition of Progressive Reclamation	86
6.	2	Opportunities for Progressive Reclamation	86
	6.2.1	Underground Mine Workings	. 86
	6.2.2	Open Pit Mine Workings	. 86
	6.2.3	Waste Rock and Overburden Storage Facilities	. 86
	6.2.4	Tailings Storage Facility	. 86
	6.2.5	Buildings and Equipment	. 86
	6.2.6	Mine Infrastructure	. 87
	6.2.7	Transportation Routes	. 87
	6.2.8	Landfill and Other Waste Disposal Areas	. 87
	6.2.9	Water Management Facilities	. 87
	6.2.10	Quarries and Borrow Sites	. 87
6.	3	Completed Progressive Reclamation	87
7.0		SECTION 7 • TEMPORARY CLOSURE	88
7.	1	Temporary Closure Goal and Closure Objectives	88
7.	2	Temporary Closure Activities	88
7.	3	Temporary Closure Monitoring, Maintenance, and Reporting	90
7.	4	Temporary Closure Contingency Program	90
7.	5	Temporary Closure Schedule	90
8.0		SECTION 8 • INTEGRATED SCHEDULE OF ACTIVITIES	91

9.0	SECTION 9 • POST-CLOSURE SITE ASSESSMENT	94
10.0	SECTION 10 • FINANCIAL SECURITY	95
11.0	SECTION 11 • REFERENCES	96
APPENDIX A -	- REGULATORY INSTRUMENTS	99
APPENDIX B -	- SITE HISTORY	106
APPENDIX C -	- LESSONS LEARNED FROM OTHER PROJECTS	107
APPENDIX D	– GLOSSARY OF TERMS AND DEFINITIONS	108
APPENDIX E -	- LIST OF ACRONYMS, ABBREVIATIONS, UNITS AND SYMBOLS	111
ΔPPFNDIX F -	- RECLAIM	113

LIST OF TABLES

Table 4.4-1: Mine Plan by Year – Project	37
Table 4.5-1: Vehicle Information	42
Table 4.5-2: Lake D1 and Lake D5 Construction and Decommissioning Costs	52
Table 5.2-1: Closure Objectives and Criteria – Underground Workings	57
Table 5.2-2: Closure Objectives and Criteria – Open Pits Workings	61
Table 5.2-3: Closure Objectives and Criteria – Waste Rock Storage Facility	67
Table 5.2-4: Closure Objectives and Criteria – Buildings and Equipment	71
Table 5.2-5: Closure Objectives and Criteria – Transportation Routes	74
Table 5.2-6: Closure Objectives and Criteria – Waste Management Facilities	77
Table 5.2-7: Closure Objectives and Criteria – Water Management Facilities	80
Table 8.0-1: Proposed Closure and Post-Closure Main Activities Schedule	92
LIST OF FIGURES	
Figure 1.1-1: General Arrangement Plan at End of Project Operations	2
Figure 1.1-2: General Arrangement Plan at End of Closure Stage Year 24 (2042)	7
Figure 1.1-3: General Arrangement Plan at Post-Closure Stage	8
Figure 2.1-1: Project Location	11
Figure 3.2-1: Freshwater Environment Local Study Areas	23
Figure 5.2-1: Pre-Disturbance Mine Site Conditions	54
Figure 5.2-2: Project Disturbance Footprint	55
Figure 5.2-3: Location of Borrow Pits and Quarries for the Project	85

DOCUMENT CONTROL

Version	Date	Section	Page	Revision	Author
WT	June 2016	All	n/a	Interim Closure and Reclamation	Golder
				Plan for the Type A Water Licence	Associates Ltd.
				Amendment	
2_NWB	May 2019	All	n/a	Includes updates for the Whale Tail	Golder
				Pit Expansion Project	Associates Ltd.
3_NWB	December	4.5.8	55	Inclusion of costs for Lakes D1 and	Golder
	2019			D5 to address KivIA request, and	Associates Ltd.
				adaptive management updates to	
				address CIRNAC requests as per the	
				Technical Review Process of the	
				Type A Water Licence Amendment	
4	July 2020	Throughout	Throughout	To address commitments made	Golder
				during the Type A Water Licence	Associates Ltd.
				Amendment review and issuance of	
				Type A Water Licence 2AM-	
				WTP1830	

1.0 SECTION 1 • PLAIN LANGUAGE SUMMARY

Agnico Eagle Mines Limited – Meadowbank Division (Agnico Eagle) received its Type A Water Licence Amendment (2AM-WTP1830) on May 12, 2020 to mine and mill for four more years by expanding the Whale Tail Pit Project (the Project), located on the Amaruq Exploration Property, approximately 50 km north of the Meadowbank Mine. Agnico Eagle will expand the Whale Tail open pit, develop a second open pit called the IVR Pit, and include underground mining operations (See Figure 1.1-1).

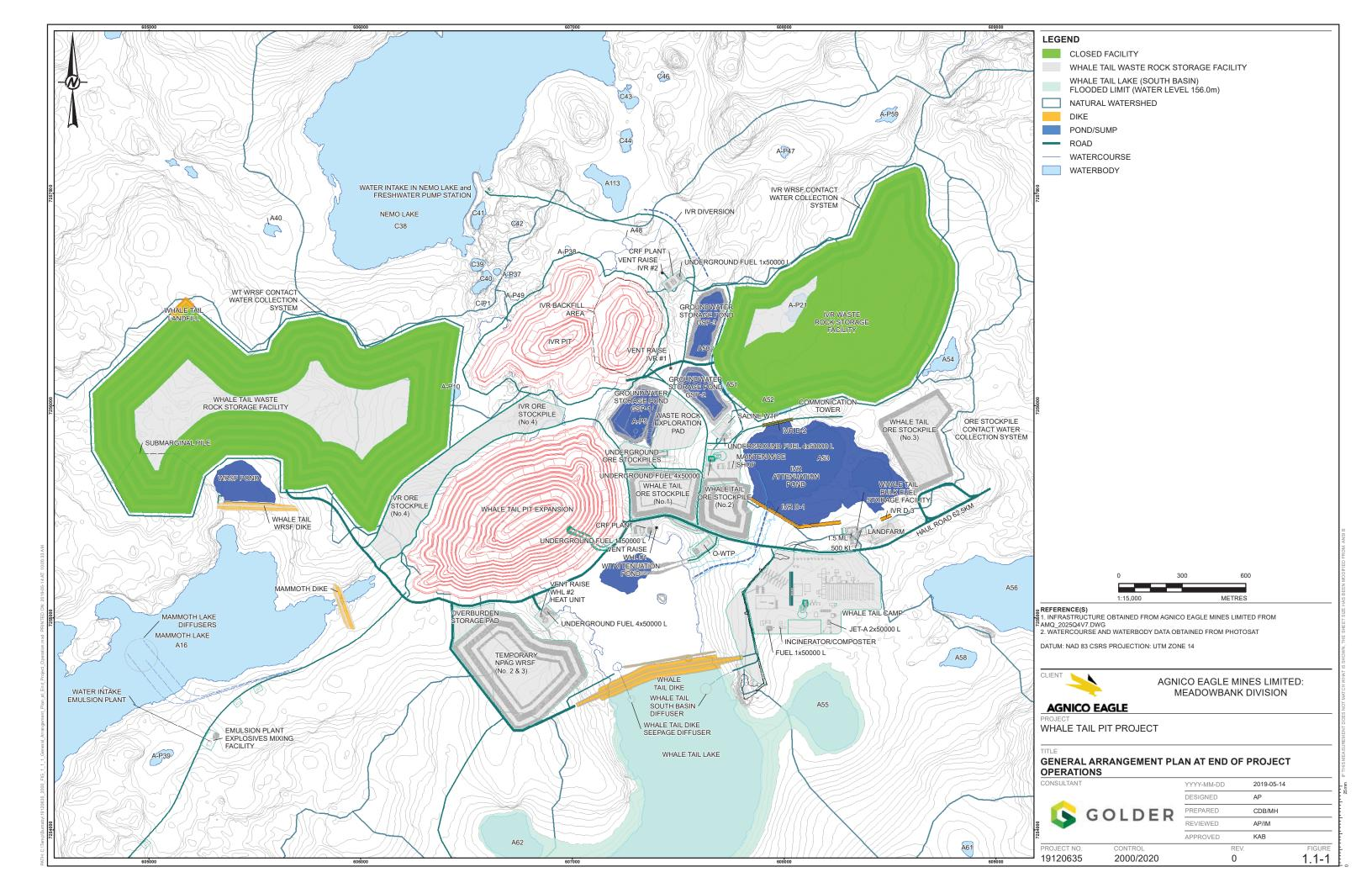
Agnico Eagle is providing this updated Interim Closure and Reclamation Plan (ICRP) for the Project to the Nunavut Water Board (NWB) address commitments made during the Type A Water Licence Amendment review and issuance of Type A Water Licence 2AM-WTP1830.

The Whale Tail site currently has in place an open pit, a camp for people, a power plant, a heli-pad, a maintenance shop, a tank farm, a place to store the ore, a place to store the waste rock, a pond for mine site water (i.e., the water that comes into contact with various parts of the mine), a system to treat water and sewage, haul roads, access roads, and collection ponds, channels, dikes, dams, and culverts to manage on-site water. Some of these facilities will be expanded to support the Project (See Figure 1.1-1).

The total tonnage for the Project will be 23.5 million tonnes (Mt) of ore. During the mining process, waste rock, which is the rock and soil removed to gain access to the ore, will be generated at the Whale Tail site and this rock and soil will be kept at the site. The ore, the rock containing the gold, will be transported by truck over a haul road to Meadowbank Mine to be milled and turned into gold. Tailings and the waste generated from the milling process at the Meadowbank Mine, will be stored in existing facilities at the Meadowbank Mine. To support the Project, the width of the existing haul road between the Meadowbank Mine and the Whale Tail site may be upgraded to double lanes from 9.5 m wide to 15 m wide for improved safety.

Agnico Eagle commenced the construction of the Project in 2018 and expects to ultimately achieve full production in 2022. The Project operational phase will span seven years, from Year 1 (2019) to Year 7 (2025). Mining activities are expected to end in Year 7 (2025) and ore processing is expected to end during Year 8 (2026).





As part of the exploration drilling program, some infrastructure has already been developed at the Project site and it will be developed further. The exploration program is being carried out following the approved Type B Water Licence and Land Use Permits. The exploration facilities include:

- an exploration camp;
- an exploration portal, ramp and two vent raises;
- a small airstrip;
- 10 km of exploration roads;
- a Groundwater Storage Pond (referred to in this document as GSP-1 at former AP-5 pond);
- a waste rock storage facility (WRSF);
- a diversion ditch located south side of the WRSF pad;
- two borrow pits;
- the supporting buildings including a laydown area, a garage, an office, a warehouse and a bulk sample storage;
- a 1,900,000 L fuel storage tank to support the underground development; and
- the access road and associated seven borrow pits.

The existing two vent raises have been renamed for the Project as WHL #1 and WHL #2.

In relation to the existing exploration facilities, Agnico Eagle transferred to this ICRP Amendment the exploration facilities listed below; which were covered under the Type B Water Licence 2BB-MEA1828 (CIRNAC 2016). The exploration facilities at the Project site that are not covered in this ICRP Amendment will remain covered under the Exploration Facilities Conceptual CRPs (Agnico Eagle 2015a; 2016a):

- the portal, the ramp and the two vent raises (WHL #1 and WHL #2);
- the WRSF;
- the supporting buildings (laydown area, garage, office, warehouse and bulk sample storage); and
- the diversion ditch located south side of the WRSF pad.

The works related to upgrading the GSP-1 for the proposed underground mine workings are also covered under this ICRP Amendment.

To support the Project, Agnico Eagle may upgrade the existing haul road from 9.5 m width to 15 m width to ensure safe passage of haul trucks. The water management infrastructure required for the haul road (i.e., bridges and culverts) have already been assessed and construction is underway under existing authorization. No additional authorizations are required for this item. No changes are proposed for the existing Meadowbank All Weather Access Road (AWAR) to Baker Lake, or to any winter road.

The Whale Tail Pit at its ultimate configuration will extend across the northern edge of Whale Tail Lake. The IVR open pit will be located northeast of Whale Tail Pit (See Figure 1.1-1).

The area that will be disturbed during construction and operations for the Project is approximately 635 hectares (ha).

The on-site infrastructure to support the Project and covered under this ICRP Amendment is listed below. Details for the Project facilities that are not discussed in detailed in this ICRP Amendment are presented in the previously approved 2016 ICRP (Agnico Eagle 2016b):



- expansion of the Whale Tail Pit;
- mining of an additional open pit, the IVR Pit;
- underground mining workings below Whale Tail and IVR pits including a temporary main ventilation system, two new vent raises (IVR #1 and IVR#2) and associated underground water management system;
- one new stockpile for ore from underground;
- expansion of the underground WRSF;
- expansion of the GSP-1;
- two new Groundwater Storage Ponds (referred to in this document as GSP-2 and GSP-3);
- a new Salt Water Treatment Plant Saltmaker (S-WTP) or low Total Dissolved Solids (TDS) treatment plant for brackish water;
- a new Salt Water Treatment Plant Saltmaker (S-WTP) or high TDS treatment plant for brine water;
- installation of a larger maintenance shop and additional wings to the Main Camp;
- an additional freshwater intake in Mammoth Lake to support explosive mixing;
- a new emulsion plant near Mammoth Lake;
- an additional above ground fuel storage tank (500,000 L capacity);
- five additional fuel storage locations (with a total capacity of 700,000 L);
- expansion of Whale Tail Ore Stockpile No. 1;
- relocation and expansion of Whale Tail Ore Stockpiles No. 2 and No. 3;
- a new IVR Ore Stockpile No.4;
- a new IVR WRSF including a contact water collection system;
- two new water discharge diffusers into Whale Tail South Basin;
- a new alternate water discharge diffuser (adaptive management);
- expansion of the Whale Tail WRSF and a new contact water collection system;
- two new temporary non-potentially acid generating (NPAG) WRSFs (No. 2 & 3);
- relocation of the overburden stockpile;
- two new Cemented Rock Fill (CRF) plants;
- three new water retention dikes (IVR-D-1, IVR D-2, and IVR D-3);
- a new Whale Tail Dike seepage pump station;
- a new IVR Diversion;
- a new IVR Attenuation Pond in the basin of Lake A-53 and associated pond pump station;
- new incinerator, composter, and landfarm;
- new transportation routes to expansion facilities including internal access roads;
- widening of the haul road from 9.5 m to 15 m; and
- additional haul road quarries and eskers borrow sources.

Figure 1.1-1 shows the locations of the Project infrastructure.

A key goal of Agnico Eagle's public consultation and engagement program has been to ensure that Agnico Eagle has the support of many interested parties who could be affected by the mine. Agnico Eagle has met with the community and with local stakeholders within the Kivalliq Region regularly to discuss the Project activities and will continue to do so.

Much of the Inuit Qaujimajatuqangit (IQ) collected for the Project has been collected over time through consultation, formal IQ workshops, community meetings, and through informal acquisition of IQ by working with local field staff. The IQ collected



included knowledge on the existing conditions, concerns on the various project impacts, and recommendations for the Project.

Agnico Eagle plans to leave the Project, in a physically and chemically stable project footprint for the long-term protection of the environment and people of Nunavut. When the mine closes, all the dikes and water diversions will be removed, and lakes will have similar amounts of water as they do now. The open pits will be flooded. Some waste rock will be returned to the underground mined out areas as backfill during the underground mining activities. The waste rock remaining on surface will be capped with clean rock.

Most active on-site closure activities will occur over a two-year period with passive closure until around Year 24 (2042). Monitoring will continue until it is confirmed that the water is safe for release to the natural environment and to ensure that the natural environment is protected.

Agnico Eagle strongly believes that considering its past performance and the current design of the Project, the company is able to complete the mining of the Whale Tail Pit and IVR Pit, to lessen any negative impacts, and to maintain and restore the site at the time of closure.

This report outlines the ICRP for the Project and it has been prepared in terms of an amendment to the previously approved 2016 ICRP (Agnico Eagle 2016b).

The "Guidelines for the Closure and Reclamation of Advanced Mineral Exploration and Mine Sites in the Northwest Territories", issued by the Mackenzie Valley Land and Water Board (MVLWB) and Aboriginal Affairs and Northern Development Canada (AANDC, now Crown-Indigenous Relations and Northern Affairs Canada [CIRNAC]) in 2013 (MVLWB/AANDC 2013), were used to prepare the ICRP. The ICRP will be updated through the detailed design and operational phases of the Project, as new information (such as monitoring results) become available.

The Project ICRP describes the plan to carry out the required closure activities, and to establish self-sustaining ecosystems with land uses similar to pre-development conditions. Progressive closure activities will take place during mining. Areas that have been disturbed by mining will be reclaimed once operations in that area are complete. The mining operation has been designed with final closure in mind. Where possible, the designs of the WRSF and water management facilities have been chosen to reduce the overall impact of the Project on the area.

If operations stop temporarily with the intent of resuming mining activities in the near future, the Project site would be placed in a care and maintenance phase. The Project may need to shut down for a short-term or indefinitely (long-term) due to economic, environmental, and/or social factors. The plans for both of these closure periods are discussed in this ICRP.

Ultimately, the mining operations will stop as these pits and underground mine workings are completed and the Project site will be closed. The work that will take place when the Project site is placed in closure is described in this ICRP.

Environmental design features and mitigation, as well as current wildlife management practices used in other mining projects in Nunavut and the Northwest Territories (e.g., Meadowbank, Ekati, Diavik, and Snap Lake mine sites) for closure, will also be used at the Project as much as possible.

There will be three main stages of closure at the Project. The main activities that take place during each stage are:

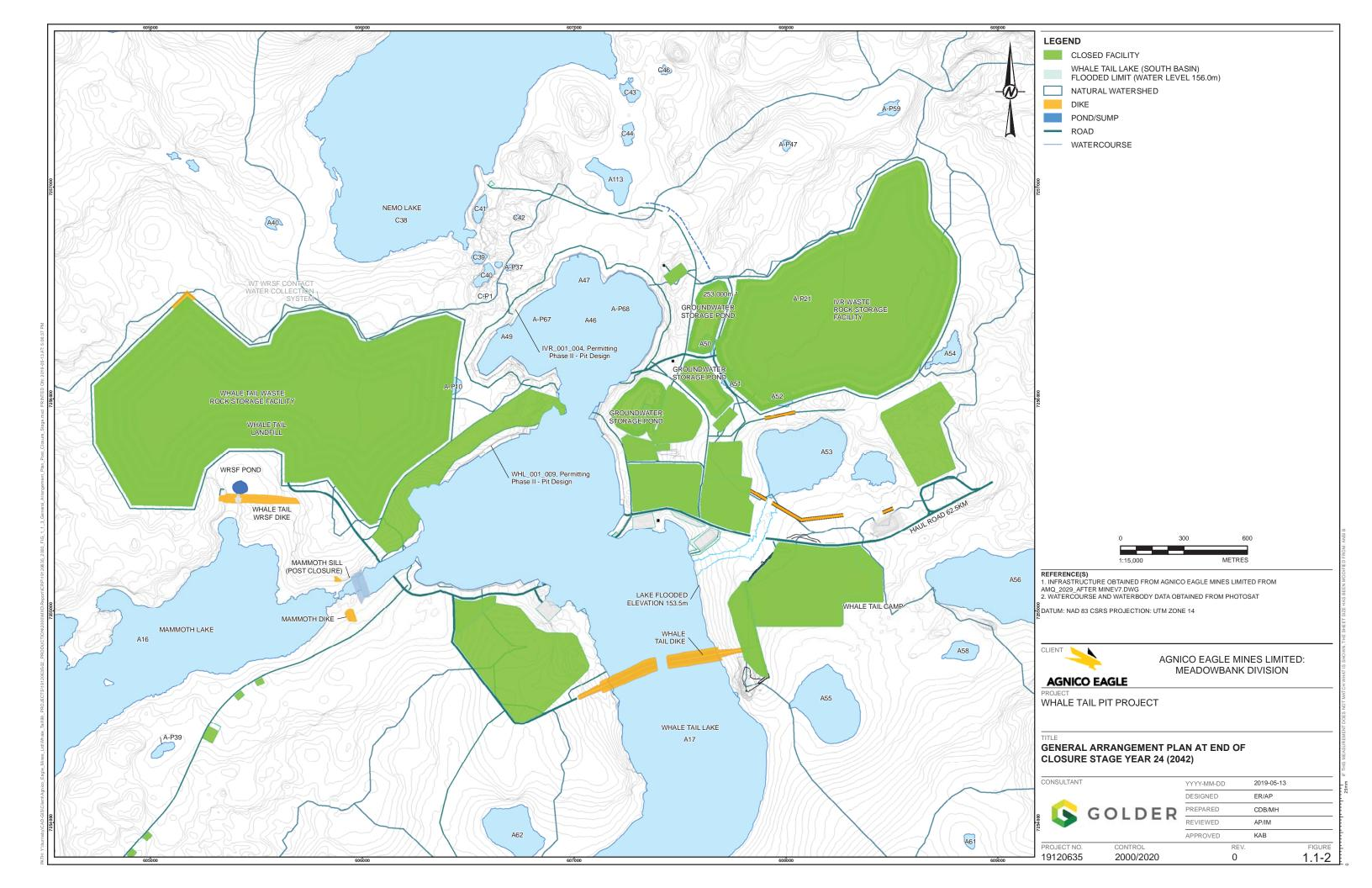


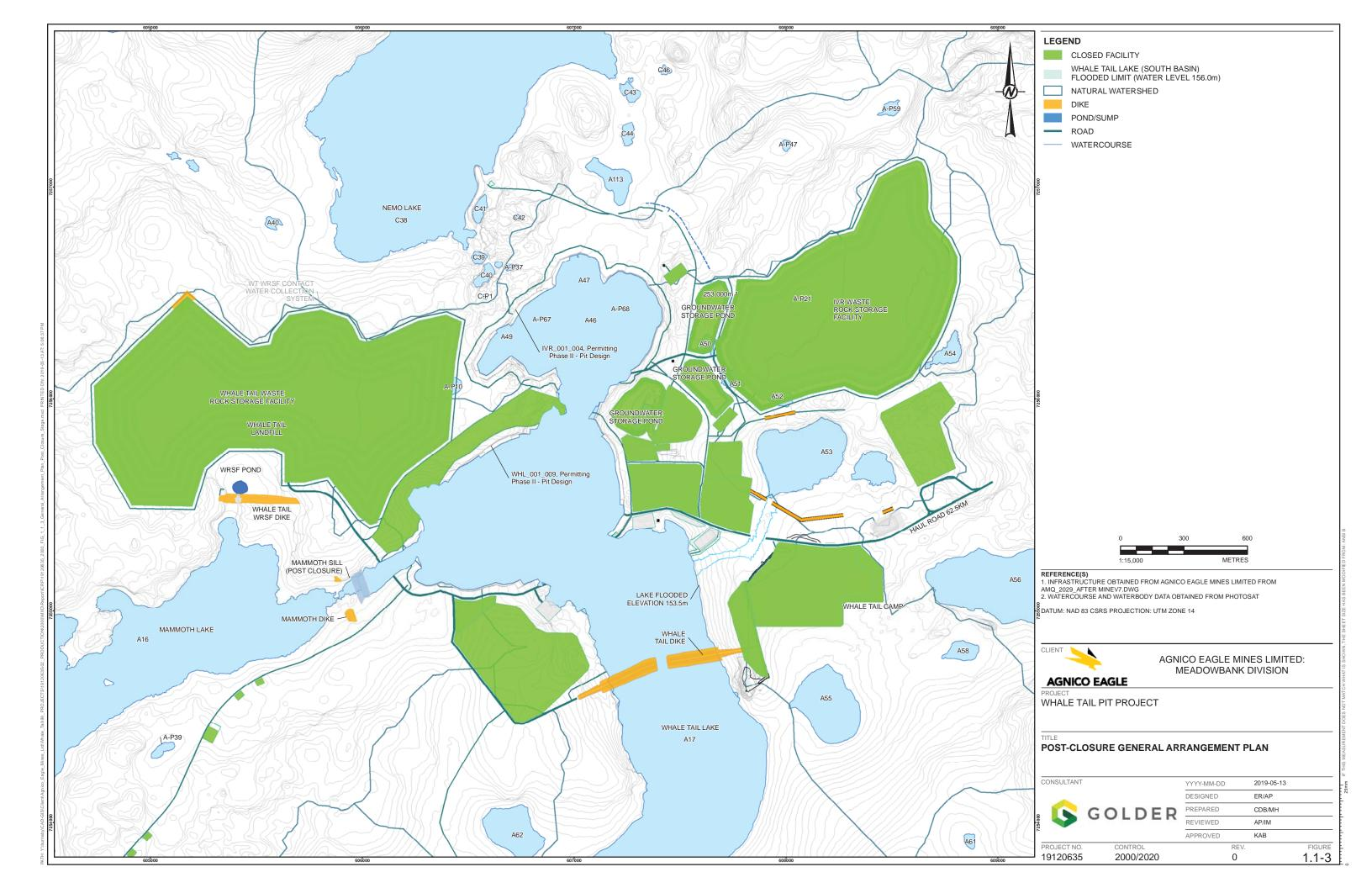
- **Progressive Reclamation Stage** (Operating Year 1 [2019] to Year 7 [2025]): during which reclamation of the WRSFs through cover placement will occur progressively during operation (Figure 1.1-1). Active care, maintenance, and monitoring will be required for the reclaimed areas of the WRSFs throughout this stage.
- Closure Stage (Year 8 [2026] to Year 24 [2042]): during which WRSF covers will be completed after completion of mine operations and processing of ore stockpiles, mining equipment will be removed, redundant infrastructure will be demolished and the flooding of the mined-out open pits and underground mine workings will occur (Figure 1.1-2) with a combination of natural runoff, seepage and contact water from the entire site, and water pumped from Whale Tail Lake (South Basin). The underground mine workings will be flooded in about 5 months (Year 8 [2026]). Flooding of the Whale Tail Lake (North Basin including the mined-out IVR Pit) to elevation 153.5 m (1 m above the original water level) is estimated to take approximately 16 years. Active care, maintenance, and monitoring will be required for the decommissioned and remaining facilities throughout this stage. Dikes will be decommissioned when water quality meets the regulatory closure objectives.
- **Post-closure Stage**: (Year 25 [2043] onwards), will commence in Year 24 (2042) after flooding of the pits is completed and water quality is acceptable for direct discharge to the environment. During this stage, continued monitoring and maintenance will be carried out at a reduced frequency, depending on the results of the monitoring and measures of success selected for closure (Figure 1.1-3).

The closure stage may be reduced dependent upon water quality results through operations and treatment levels and adaptive management measures implemented that may lead to improved water quality sooner than predicted during the closure stage, thereby allowing for the decommissioning of the dikes prior to Year 24 (2042). A reduction in timeline for the closure stage may also trigger reductions in monitoring, and financial assurances (i.e., security deposits) posted for the Project.

At closure, it is expected that the residual disturbances derived from the Project will be minor.







1.1 Closure and Reclamation Activities

The major closure and reclamation activities planned for the Project are expected to occur during the first two years of closure. The underground mining will be flooded in about 5 months Year 8 (2026). It is expected that the water level of 153.5 m of the Whale Tail Lake (North Basin including the mined-out IVR Pit) will be reached over a 16 year-period (Year 24 [2042]).

1.2 Monitoring and Maintenance Plans

Monitoring and maintenance of the reclaimed facilities will be carried out during operations and into closure. It is planned that the haul road would be maintained for a sufficient period to enable access to the site for minor maintenance required in the initial years of the post-closure period. The post-closure phase could be reduced if water quality becomes acceptable for direct discharge to the environment at an earlier date. The haul road, if not assumed by the community or a third party, will be decommissioned once future maintenance requirements at the site are anticipated to be minor such that they could be achieved with small crews sent to site via helicopter in the summer.

1.3 Cost Estimate

The cost estimate covers the closure and reclamation of all Project facilities as described in this ICRP and was prepared using RECLAIM Version 7.0, March 2014, for permanent closure of the Project.



9

2.0 SECTION 2 • INTRODUCTION

2.1 Background

Agnico Eagle Mines Limited – Meadowbank Division (Agnico Eagle) received its Type A Water Licence Amendment (2AM-WTP1830) on May 12, 2020 to mine and mill for four more years by expanding the Whale Tail Pit Project (the Project), located on the Amaruq Exploration Property, approximately 50 km north of the Meadowbank Mine. Agnico Eagle will expand the Whale Tail open pit, develop a second open pit called the IVR Pit, and include underground mining operations.

The Whale Tail site currently has in place an open pit, a camp for people, a power plant, a heli-pad, a maintenance shop, a tank farm, a place to store the ore, a place to store the waste rock, a pond for mine site water (i.e., the water that comes into contact with various parts of the mine), a system to treat water and sewage, haul roads, access roads, and collection ponds, channels, dikes, dams, and culverts to manage on-site water. Some of these facilities will be expanded to support the Project (See Figure 1.1-1).

The Project involves construction, operations, and closure, including decommissioning and the rehabilitation of the Project facilities. The Project is 100% owned by Agnico Eagle.

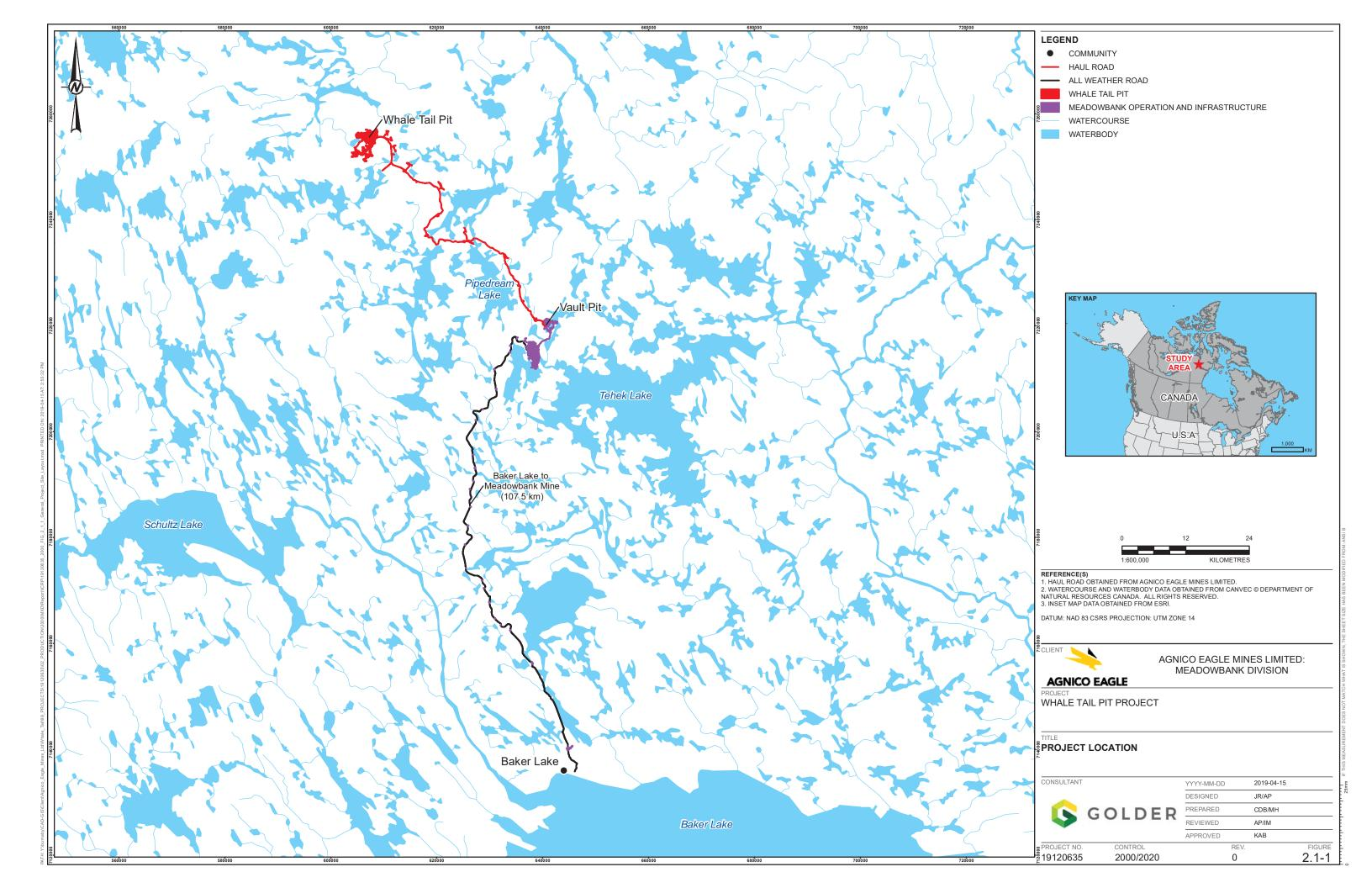
The Amaruq property is located in the Kivalliq Region of Nunavut, Canada, centered at approximately latitude 65° 24′ 36″ N, longitude 96° 41′ 41″ W. The property was acquired by Agnico Eagle in April 2013 subject to a mineral exploration agreement with Nunavut Tunngavik Incorporated. The Amaruq property is a 408 km² site located on Inuit Owned Land approximately 150 km north of the hamlet of Baker Lake and northwest of the Meadowbank Mine (Figure 2.1-1). Inuit Owned Land is governed under the Nunavut Agreement.

The Project will generate approximately 23.5 Mt of ore, 167.8 Mt of waste rock and 11.3 Mt of overburden (with very limited organic material) for a total of 179.1 Mt of waste.

To support the Project, Agnico Eagle may upgrade the existing haul road from 9.5 m width to 15 m width to ensure safe passage of haul trucks. No changes are proposed for the existing Meadowbank All Weather Access Road (AWAR) to Baker Lake, or to any winter road.

Underground mining will be mainly, long hole mining (95 %) with some mechanized cut and fill in flat areas. The configuration will be a mix of transverse and longitudinal stoping. Ore will be extracted by truck and scoop and hauled to surface through main access ramp. Waste rock from the underground mine will be temporarily stored on surface in a surface WRSF until it is used in its entirely for underground backfill. Stopes will be filled with cemented rock fill and rock fill. Excess water volumes from the underground mine will be managed through the Underground Mine Stope and Groundwater Storage Pond 1 (GSP-1) for high salinity water, and through GSP-2 for low salinity water. If necessary, excess water volumes may also be managed in GSP-3. Water will be discharged to Mammoth Lake or Whale Tail Lake (South Basin).





The Whale Tail deposit is partly located within Whale Tail Lake. The Whale Tail Pit at its proposed ultimate configuration will extend across the northern edge of Whale Tail Lake. The approach to develop the Whale Tail Pit involves isolating the pit area with three dikes (Whale Tail Dike, Mammoth Dike, and Northeast Dike). The isolated area will then be dewatered for the development and operation of the pit. The expansion of the Whale Tail Pit has not changed the concept for the dewatering of the Whale Tail Lake (North Basin). The dewatered water level will be maintained through the life of the Project by diverting most the fresh water that would otherwise come in contact with the mine site to other sub-watersheds using diversion channels and by pumping (operational dewatering) the contact water to the Operation Water Treatment Plant (O-WTP) for removal of total suspended solids and arsenic before discharge in Mammoth Lake. It is proposed that the treated water could also be discharged through two diffusers into Whale Tail Lake (South Basin) or other alternatives (adaptive management). The Northeast Dike will be decommissioned sooner to allow the mining of the IVR Pit.

The proposed approach to develop the IVR deposit involves isolating the pit area by controlling surface runoff. The isolated area will be dewatered in Year 2 (Year 2020) for the development and operation of the pit. The dewatered water level will be maintained through the life of the Project by diverting most of the clean runoff water to other sub-watersheds via the IVR Diversion and by pumping (operational dewatering) the contact water to the O-WTP for treatment before discharge through diffusers into the Mammoth Lake or Whale Tail Lake (South Basin) or other alternatives (Figure 1.1-1).

Ore from the Project will be segregated by grade. The high grade ore will be transported from the Amaruq site to the Meadowbank Mine for milling as part of the run of mine operation, while the low grade ore will be temporarily stockpiled in the ore pads until the end of the mining operations and then transported to the Meadowbank Mine for milling and processing.

Agnico Eagle will dispose of the tailings slurry from the Project at the existing Meadowbank Mine tailing storage facility (TSF), which is authorized under Project Certificate (No. 004) and Type A Water Licence (2AM-MEA1530).

There are four phases to the development of the Project:

- Construction Phase: started in Year 2018 and will focus on site preparation and the construction of infrastructure, with the development of the starter Whale Tail Pit to produce construction material. The duration of the construction phase will be about 2 years.
- Operations Phase: will span seven years, from Year 1 (2019) to Year 7 (2025). Mining activities are expected to end in Year 7 (2025) and ore processing is expected to end during Year 8 (2026). During this time, reclamation of the WRSFs will occur progressively through ongoing cover placement.
- Closure Phase: will commence after the completion of mining and will occur from Year 8 (2026) to Year 24 (2042) and will include removal of the non-essential site infrastructure and the flooding of the mined-out open pits and underground workings, as well as flooding of the Whale Tail Lake (North Basin including the mined-out IVR pit) to a water level of 153.5 m (1 m above the original water level) and decommissioning of dikes when water quality meets the regulatory closure objectives. Placement of the WRSFs cover will be completed early in this phase.
- Post-closure Phase: will commence after in Year 24 (2042) after flooding of the pits is completed and water quality
 is acceptable for direct discharge to the environment.

Infrastructure/activities at Meadowbank Mine that support the Project will be extended for another four years and will remain the same as already approved. On-site, existing facilities and infrastructure will continue to be utilized for the Project. The Project facilities to support the mining activities over the Project life are listed in Section 1.0.

The four phases of development may vary depending upon environmental, social, and economic conditions. For example, the operations phase may be expanded depending upon potential future phase development or decreased depending upon price

AGNICO EAGLE

of gold. Economics is a key driver to ongoing operations and mining. In addition, the closure phase may be reduced dependent upon water quality results through operations and treatment levels and adaptive management measures implemented that may lead to improved water quality sooner than predicted during the closure phase, thereby allowing for the decommissioning of the dikes prior to Year 24 (2042). It should also be noted a reduction in timeline for the closure phase may also trigger reductions in monitoring, and financial assurances (i.e., security deposits) posted for the Project.

2.2 Regulatory Framework

The Project is regulated by the NWB; which is also responsible for approving Closure and Reclamation Plans in the Nunavut Territory. This report outlines the ICRP for the Project and it has been prepared in the form of an amendment to the previously approved 2016 ICRP (Agnico Eagle 2016b).

The foundation of this document is the previously approved 2016 ICRP (Agnico Eagle 2016b) that was developed in accordance to the "Guidelines for the Closure and Reclamation of Advanced Mineral Exploration and Mine Sites in the Northwest Territories" issued by the Mackenzie Valley Land and Water Board (MVLWB) and Aboriginal Affairs and Northern Development Canada (AANDC, now Crown-Indigenous Relations and Northern Affairs Canada [CIRNAC]) in 2013 (MVLWB/AANDC 2013). It also addresses the Mine Site Reclamation Policy for Nunavut (AANDC 2002). The ICRP will be updated through the detailed design and operation phases as additional information and monitoring results become available and as additional community feedback is collected through ongoing public consultations.

For the purpose of development of this ICRP Amendment for the Type A Water Licence Amendment (2AM-WTP1830), Agnico Eagle has assumed that Section 3 describing the existing Environment of this document is generally consistent with previous baseline reports or as otherwise stated and updated.

Mine closure is integral to the mine design and this plan is a "living" document that will be modified as the Project progresses. Planning for permanent closure is an active and iterative process, in which the intent is to develop a final plan using adaptive management. The process begins in the mine design phase and continues through operations to closure implementation. Adaptive management enables the plan to evolve as new information becomes available through analyses, testing, monitoring, and progressive reclamation.

A general layout plan of the Project at end of operations is shown in Figure 1.1-1.

2.3 Purpose and Scope of the Closure and Reclamation Plan

The regulatory process for the closure and reclamation planning in the Nunavut Territory requires Agnico Eagle to amend the previously approved 2016 ICRP (Agnico Eagle 2016b) when changes to the mine planning are proposed and/or site-specific factors or new information resulting from reclamation research necessitate modifications to closure objectives.

This ICRP is intended to provide the NWB with a conceptual level description of all the closure concepts and related closure activities involved for the Project site following suspension of the mine operations, either temporarily or permanently. The closure concepts and closure activities as per the previously approved 2016 ICRP are also presented in this document. Where the previously approved closure activities will be modified due to the new or expanded facilities to support the Project, this is duly noted.

The closure concepts and closure activities for the Project presented in this document will be refined through the detailed design and operation phases as additional information and monitoring results become available and as additional community



feedback is collected through ongoing public consultations. The refined closure concepts and closure activities for the Project will be incorporated in future updates of the ICRP.

The Type A Water Licence (2AM-WTP1830) requires the ICRP to be updated within three (3) years of Operations (Part J, item 2). The Type A Licence (2AM-WTP1830) also requires a Final Closure & Reclamation Plan (FCRP) to be submitted at least twelve (12) months prior to the expected end of planned mining. All closure plans submitted to the Board are subject to the approval of the Board prior to implementation.

The focus of this ICRP Amendment is to:

- provide closure objectives for the Project components;
- describe closure options for temporary and permanent closure;
- identify modifications to the previously permitted closure and reclamation activities;
- identify uncertainties related to the proposed closure objectives, options, or criteria;
- · identify post-closure monitoring requirements and responsibilities for the selected closure activities;
- predict the likelihood of potential post-reclamation risks to the environment and human and wildlife health; and
- estimate the closure and reclamation liability costs and financial security for all Project facilities.

Agnico Eagle has engaged Aboriginal groups and other stakeholders since the early stages of mine planning and closure and reclamation plan development. Their inputs have been considered in the preparation of this ICRP. Refer to Section 2.5 for additional information.

2.4 Goal of the Closure and Reclamation Plan

The overall goal of closure is to return the proposed Project site and affected areas to viable and, wherever practicable, self-sustaining ecosystems that are compatible with a healthy environment and with human activities. The overall closure goal is supported by the four closure principles of physical stability, chemical stability, no long-term active care requirements, and compatibility with future land uses for each component of the Project.

The closure goals of this ICRP are to:

- address applicable requirements under the Project Type A Water Licence (No. 2AM-WTP1830);
- help protect traditional values;
- comply with applicable standards and guidelines requirements and objectives;
- protect public and employee health, safety and welfare using known, safe, and responsible reclamation practices;
- mitigate socio-economic impacts in the area where the mine is located following decommissioning and closure as practically possible;
- preserve shareholder value;
- ensure Agnico Eagle and shareholder goals are included in closure planning;
- give preference to closure solutions that do not require subsequent maintenance (i.e., "walk away" solutions) or
 else solutions that reduce maintenance requirements (example "passive water treatment");
- progressive closure of facilities, whenever possible, spaced out over the operational life of the mine as activities in areas are completed;
- establish conditions that allow the natural environment to recover from mining activities and that are compatible
 with future uses (including aesthetics and values) as agreed with local government and communities if applicable;
 and



reduce costs and long-term liabilities to Agnico Eagle, the government, and the public.

2.5 Closure and Reclamation Planning Team

The proponent of the Project is: Agnico Eagle Mines Limited (Agnico Eagle)

The address for the proponent is: Agnico Eagle Mines Limited

10200, Route de Preissac

Rouyn-Noranda, Quebec JOY 1C0

Canada

The Project site is located at: latitude 65° 24′ 36 " N, longitude 96° 41′ 41" W

Nunavut, Canada

Acting on behalf of the proponent: Golder Associates Ltd. (Golder)

6925 Century Avenue, Suite #100

Mississauga, Ontario L5N 7K2, Canada

The contact person for the Project is: Nancy Duquet Harvey

Environment Superintendent Agnico Eagle Mines Limited

Baker Lake, Nunavut, Canada, XOC 0A0

M: 819.856.4385

Email: nancy.harvey@agnicoeagle.com

2.6 Consultation and Engagement

Public consultation and engagement are legal requirements in Nunavut, an industry best practice, and an important corporate commitment. Agnico Eagle has engaged Aboriginal groups and other stakeholders since the early stages of mine planning and closure and reclamation plan development. Their inputs have been considered in the preparation of this ICRP. For additional information related to Agnico Eagles goals and objectives for Consultation refer to the FEIS Volume 1, Section 1.1.10 and Volume 2, Section 2.3 (Agnico Eagle 2016c).

Agnico Eagle has continued public consultation by meeting with local employees that live throughout the Kivalliq region, meeting in the community and local stakeholders, and regulatory agencies routinely which has allowed a better general understanding of the rights, interests, values, aspirations, and concerns of the potentially affected stakeholders, with particular reference to the local population. Through this continued consultation, Agnico Eagle has developed an operational culture that recognizes and respects these relevant interests in the planning and executing processes. Feedback from interveners, stakeholders, and community members since 2014 has been integrated into the FEIS and FEIS Addendum applications. The updated record of consultation including government engagement undertaken since June 2016 is provided in the FEIS Addendum Volume 2 (Agnico Eagle 2018a). Agnico Eagle has, and will continue to, engage with the Kivalliq Inuit Association (KivIA) and other stakeholders. FEIS Addendum Volume 2, Appendix 2-D also (Agnico Eagle 2018a) includes a summary of Project concerns raised by community members and approved project references to mitigation measures.

2.6.1 Incorporation of Inuit Qaujimajatuqangit

Inuit Qaujimajatuqangit was used in the FEIS to enhance the understanding of the environment through literature review, public interaction, and interviews.



Agnico Eagle has taken a holistic approach to collecting IQ for the Project through the LOM and is illustrated in the FEIS Addendum Volume 2 (Agnico Eagle 2018a).

Additional IQ and Project-related concerns and issues have been provided by community members and representatives (i.e., Hunters and Trappers Organization [HTO] and KivIA) since the FEIS submission was made in 2016 for the Project. This information was identified through a review of the consultation record, as well as community consultation notes for the Project (Agnico Eagle 2018a). The IQ and Project concerns have been categorized by topic (e.g., wildlife, fish, water quality) and are included in each respective discipline sections, and integrated into the assessment, where appropriate. Project concerns and mitigation measures are also listed in the FEIS Addendum Appendix 2-D, Table 2-D-2 (Agnico Eagle 2018a).

2.7 Regulatory Instruments for Closure and Reclamation

The Project is subject to the regulatory processes established under the applicable laws and regulations of Canada and of Nunavut. The Project was subject to an Environmental Assessment (EA) reconsideration established by the Nunavut Planning and Project Assessment Act and the Water Licence authorities under the Nunavut Waters and Nunavut Surface Rights Tribunal Act.

No new infrastructure is required at the existing Meadowbank Mine to support the Project.

As part of the exploration drilling program, some infrastructure has already been developed at the Project site and it will be developed further. The exploration program is being carried out following the approved Type B Water Licence and Land Use Permits. The exploration facilities include:

- an exploration camp;
- an exploration portal, ramp and two vent raises;
- a small airstrip;
- 10 km of exploration roads;
- a Groundwater Storage Pond (referred to in this document as GSP-1 at former AP-5 pond);
- a waste rock storage facility (WRSF);
- a diversion ditch located south side of the WRSF pad;
- two borrow pits;
- the supporting buildings including a laydown area, a garage, an office, a warehouse, and a bulk sample storage;
- a 1,900,000 L fuel storage tank to support the underground development; and
- the access road and associated seven borrow pits.

The existing two vent raises have been renamed for the Project as WHL #1 and WHL #2.

Agnico Eagle intends to maintain its exploration water licence; however, the following infrastructure was transferred to this ICRP Amendment and therefore, it is now covered under the Project Type A Water Licence (No. 2AM-WTP1830). The exploration facilities at the Project site that are not covered in this ICRP Amendment will remain covered under the Exploration Facilities Conceptual CRPs (Agnico Eagle 2015a; 2016a):

- the portal, the ramp and the two vent raises (WHL #1 and WHL #2);
- the WRSF;
- the supporting buildings (laydown area, garage, office, warehouse and bulk sample storage); and
- the diversion ditch located south side of the WRSF pad.



The works related to upgrading the GSP-1 for the proposed underground mine workings are also covered under this ICRP Amendment.

To support the Project, Agnico Eagle may upgrade the existing haul road from 9.5 m width to 15 m width to ensure safe passage of haul trucks. The water management infrastructure required for the haul road (i.e., bridges and culverts) have already been assessed and construction is underway under existing authorization. No additional authorizations are required for this item. No changes are proposed for the existing Meadowbank All Weather Access Road (AWAR) to Baker Lake, or to any winter road.

The Whale Tail Pit at its ultimate configuration will extend across the northern edge of Whale Tail Lake. The IVR Pit will be located northeast of Whale Tail Pit (Figure 1.1-1).

The area that will be disturbed during construction and operations for the Project is approximately 635 ha.

A summary of the on-site infrastructure and operations covered under this ICRP Amendment are outlined in Section 4.4. Details for the Project facilities that are not discussed in detailed in this ICRP Amendment are presented in the previously approved 2016 ICRP (Agnico Eagle 2016b).

Using a natural water body frequented by fish for mine waste disposal also requires a federal legislative action, specifically an Amendment under the Metal and Diamond Mining Effluent Regulations (MDMER). The MDMER was developed under subsections 34(2), 36(5), and 38(9) of the Fisheries Act to regulate the deposit of mine effluent, waste rock, tailings, low-grade ore, and overburden into natural waters frequented by fish. These regulations, administered by Environment and Climate Change Canada, apply to both new and existing metal mines. Schedule 2 of the MDMER lists waterbodies designated as tailings impoundment areas, where a water body is added to that Schedule through a regulatory amendment. Section 27.1 of the MDMER requires the project proponent to develop and implement a fish habitat compensation for the listed water body. For additional information to the potential use of fish-bearing waters for the deposition of deleterious substances at the Project refer to the Main Application Document, Section 1.9.6 (Agnico Eagle 2019a). If waste disposal is not deemed deleterious to fish or a waterbody is affected from other mining operations, then a *Fisheries Act* Authorization would then be required under Section 35. Both the application for a Schedule 2 Amendment to the MDMER and the application for a Section 35 *Fisheries Act* Authorization requires a compensation (or offsetting) plan. The proposed fisheries offsetting compensation activities for the Project are described in Agnico Eagle (2019f).

Agnico Eagle completed the dewatering of Whale Tail Lake (North Basin) in 2020 following the construction of the dike and the fish out. The expansion of the Whale Tail Pit has not changed the dewatering of the Whale Tail Lake (North Basin); however, small waterbodies and ponds within the footprint of the IVR Pit and IVR Attenuation Pond will require DFO approved fish outs followed by dewatering during the open water seasons of 2020 to 2022.

In the preparation of this ICRP, Agnico Eagle has taken into account the following:

- · comments received during public consultations;
- current existing Meadowbank Mine and approved Project ICRPs, including the progressive reclamation activities carried out to date at the Meadowbank Mine site;
- Mine Site Reclamation Policy for Nunavut (AANDC 2002);
- Mine Site Reclamation Guidelines for the Northwest Territories (AANDC 2007);
- Abandonment and Reclamation Policy for Inuit Owned Lands; and
- guidelines for the Closure and Reclamation of Advanced Mineral Exploration and Mine Sites in the Northwest Territories issued by the MVLWB and AANDC (MVLWB/AANDC 2013).



The overall approach to closure and reclamation planning for the Project conforms to accepted practices for mine closure. Selected aspects of closure and reclamation planning completed for other mining operations in the Nunavut Territory have been reviewed and incorporated, where applicable, in the development of this ICRP.

Table A-1 in Appendix A lists the known Federal and Territorial Acts and Regulations applicable to the ICRP. A list of existing authorizations for Meadowbank Mine and the Project is found in Table A-2 in Appendix A. Table A-3 in Appendix A outlines the list of primary approval requirements for the Project that Agnico Eagle has identified to date which are also relevant to this ICRP.

2.8 Related Management Plans

This ICRP should be read in conjunction with the following key plans:

- Whale Tail Pit Landfill Design and Management Plan (Agnico Eagle 2019e);
- Whale Tail Pit Haul Road Management Plan (Agnico Eagle 2020c);
- Landfarm Design and Management Plan (Agnico Eagle 2019c);
- Whale Tail Pit Water Management Plan (Agnico Eagle 2020a);
- Whale Tail Pit Waste Rock Management Plan (Agnico Eagle 2020b); and
- Conceptual Whale Tail Pit Offsetting Plan (Agnico Eagle 2019f).

An updated Meadowbank Tailings Management Plan will be provided to NWB in accordance with the existing water licence.

3.0 SECTION 3 • ENVIRONMENT

For a comprehensive summary of environmental conditions applicable to the Project refer to the FEIS Addendum Volumes 4 to 7 (Agnico Eagle 2018a). A summary of the pre-disturbance conditions of the Project is presented in the following sections.

3.1 Atmospheric Environment

3.1.1 Climatic Conditions

Climatic conditions for the Project are provided in the FEIS Addendum Volume 4 (Agnico Eagle 2018a).

Based on years with complete records, the mean annual temperature at the site is about -11.3 °C. According to Boyd (1973), the freezing index in the area was about 5600 °C-days.

3.1.2 Climate Change

Environment and Climate Change Canada (CanRCM4 climate model) predicts that the mean annual temperature will increase about 4°C to 5°C by 2085 due to climate change. The current mean annual temperature is -11.3 °C; therefore, continuous permafrost will persist in the region around the Whale Tail site notwithstanding the predicted increase. The depth of the active zone is expected to increase. Refer to FEIS Addendum Volume 4 (Agnico Eagle 2018a).

3.1.3 Air Quality

Air quality characteristics for the Project are provided in the FEIS Addendum Volume 4 (Agnico Eagle 2018a).

3.1.4 Noise

Noise and vibration characteristics are provided in the FEIS Addendum Volume 4 (Agnico Eagle 2018a).

3.2 Physical (Terrestrial) Environment

3.2.1 Topography and Lake Bathymetry

The topography surrounding the Project is generally flat with local surface relief of up to 20 m. The low terrain of the area has resulted in a diffuse drainage pattern. High flows are observed during spring runoff, while low flows and dry stream channels are typical in late summer. Whale Tail Lake drains to the south via a network of low lying lakes.

Mean annual temperatures from the bottom of the lakes in Nunavut and North West Territories (that do not freeze in winter) are 4°C.

Regional lake ice characteristics were reviewed using the Canadian Ice Database. The closest reference to Whale Tail Lake is Baker Lake (120 km to the south), which records a mean maximum lake ice thickness of 2.25 m (data from 1957 to 1990). It is expected that the mean ice thickness over Whale Tail Lake is within this range.

3.2.2 Terrain and Soil

Terrain and soil conditions for the Project are provided in FEIS Addendum Volume 5 (Agnico Eagle 2018a).

3.2.3 Geotechnical Characteristics

Geotechnical characteristics for the Project area presented herein were extracted from the Amaruq Dikes Pre-Feasibility Study – Geotechnical Investigation Report (Agnico Eagle 2015b), the Geotechnical and Water Management Infrastructure



Report (SNC 2015) and the Geochemistry report (Golder 2016). A geotechnical site investigation program was carried out in May 2015 in the areas of the proposed alignment for the Whale Tail Dike and the Mammoth Dike.

A total of 14 geotechnical boreholes were drilled. Of these, eleven were in the Whale Tail Dike area, and these holes were drilled from the ice on Whale Tail Lake. The other three boreholes were located in the Mammoth Dike area. Three thermistors were installed (i.e., two on Whale Tail Dike area and one on Mammoth Dike area) during the site investigation program.

The results from the geotechnical investigation revealed that the bedrock is encountered at shallow depth along the proposed alignment of both structures. An esker at the west abutment of the Whale Tail Dike has been identified.

The underlying overburden material encountered a till deposit underlain by bedrock in most of boreholes. The till deposit consisted mainly of a sand and gravel some silt matrix, with cobbles and boulders. The till thickness ranged between 0.4 m and 3.7 m. The bedrock was encountered at depths between 1.9 m and 6.6 m under Whale Tail Lake.

Knight Piesold completed a geomechanical site investigation program and prefeasibility open pit slope design for the IVR deposit (Knight Piesold 2017). The geomechanical site investigation included six oriented drillholes at the IVR deposit, one oriented drillhole at the Whale Tail deposit and thermistors installations in two of the drillholes. The overburden layer in the vicinity of the IVR Pit is generally expected to be thin, with observed thicknesses typically less than 10 m.

Overburden in the Project area is expected to be similar to that of the Meadowbank Mine. At the Meadowbank Mine, overburden consists of glacial till having an average thickness of 2.75 m, with local deposits over 10 m thick (CRL 2003). The glacial till varies from silty sand to gravel with minor boulders (Golder 2002). In a previous report (Golder 2005), overburden is described as silty to sand-sized with 25 to 50% pebble to boulder-sized particles. Where sampled at Whale Tail Pit (in July), the overburden was frozen below 1 m depth, and samples were collected in the surficial unfrozen zone only.

3.2.4 Permafrost

The Terrain, Permafrost, and Soils Baseline Report (Volume 5, Appendix 5-A; Agnico Eagle 2016c) describes the existing terrain, permafrost, and soils conditions in the Project area, including methods used to collect baseline data and to generate terrain and soil data and maps required to support the assessment of Project effects. Subsequent work was completed by Golder (2017, 2018a).

The Project site is located within a region of continuous permafrost. Permafrost refers to subsurface soil or rock where temperatures remain at or below 0°C for at least two consecutive years. This is synonymous with perennially cryotic ground, which may be frozen, partially frozen, or non-frozen depending on the ice/water content of the ground, and the salinity of the groundwater. The base of the permafrost is expected to be an undulating surface and the actual depth to permafrost is variable.

The land surface of the Project is underlain by permafrost except under the Whale Tail Lake where water is too deep to freeze to the bottom during winter. Taliks (areas of unfrozen ground) are expected beneath a water body where the water depth is greater than the ice thickness. Closed talik formations show a depression in the permafrost table below relatively shallower and smaller lakes. Open talik formations that penetrate through the permafrost and connect the lake waterbody with the sub-permafrost regime are to be expected for relatively deeper and larger lakes in the Project area.

Golder has carried out thermistor data review and numerical modelling of the lake talk formations for the Whale Tail Lake area (Golder 2019d). Based on the latest thermistor data available, the permafrost characteristics in the Project area are summarized below:



- The depth of permafrost in the Project site is estimated to be between 452 m and 522 m based on thermal gradients and ground temperatures at the lowest portions of the thermistor strings.
- The estimated depth of zero amplitude from the temperature profiles ranges from 18 m to 35 m.
- The temperatures at the depths of zero amplitude are in the range of -3.1 °C to -8.6 °C for on land thermistors.
- Temperatures in depth at the locations of the thermistors' tip vary between -0.35 °C and -3 °C.
- The geothermal gradient estimated based on the lowest 70 to 100 m of the thermistor strings is in the range of 0.004 °C/m to 0.052 °C/m.

The results of numerical modelling thermal assessment indicate that:

- Under the northern portion of the lake along the proposed ramp area, there is likely a closed talik formation.
- Open talik formations are probable in the southern portion of the lake where the Whale Tail Lake becomes wider.
- Permafrost depth between 480 m and 550 m for ground away from the Whale Tail Lake, and between 350 m and 450 m below surface in portions beneath the Whale Tail Lake.

The thermal model indicated that the lower 25 to 50 m of the proposed exploration ramp alignment in the northern portion of the lake may be in unfrozen ground. This range might be extended depending on salinity levels in the water that will result in depression of the water freezing point. A depression of the freezing point of about 0.2 $^{\circ}$ C (i.e., water freezing at temperature of -0.2 $^{\circ}$ C instead of 0 $^{\circ}$ C) would result in about an additional 20 to 35 m of the ramp being subject to groundwater inflow based on predictions of the extent of the cryopeg zone.

The minimum ground temperature measured by thermistor below the closed talik portion in the Whale Tail Lake is about 1°C, while ground temperature at the tip of the thermistor is -0.35°C. The increasing salinity levels will cause the freezing point of water to depress; the higher the salinity the greater the extent groundwater can flow through frozen ground. An estimation based on Andersland O.B. (2004) shows that groundwater salinity would need to be about 1.8% for the freezing point to depress to -1°C, in which condition water could potentially flow through frozen ground beneath the Whale Tail Lake and into the ramp. The average water salinity is currently estimated as 0.37% with a freezing point depression of -0.21°C, suggesting that water would not flow through the closed talik under the Whale Tail Lake at current salinity conditions. Nevertheless, close monitoring of groundwater salinity levels during operation will be required to assess the extent of groundwater flow.

The thermistors installed within the proposed footprint of the IVR Pit, which will have an ultimate base elevation of 46 masl, show that the permafrost limits will be below the base of the IVR Pit.

Based on the thermal model results and thermistor data, it is interpreted that the ultimate base of the Whale Tail open pit (i.e., -129 masl) is expected to be within the permafrost regime, and the upper portion in the talik zone beneath the lake.

There currently are no deep thermistors installed in the south portion of the Whale Tail Lake, where the existence of open or closed talik is uncertain.

3.2.5 Hydrology

Hydrology characteristics for the Project presented herein are based on the Hydrology Baseline Study (Volume 6 of the FEIS (Agnico Eagle 2016c) and FEIS Addendum (Agnico Eagle 2018a). The Hydrology Baseline Study included characterization of local watersheds and drainage patterns, flow regimes, and lake shoreline and outlet channel geomorphology, based on a desktop review of available data and five field visits in May (during frozen conditions), June, July, August, and in September



2015 (FEIS Volume 6, Appendix 6-C; Agnico Eagle 2016c). Subsequent work was completed in 2016 (FEIS Addendum Volume 6, Appendix 6-C; Agnico Eagle 2018a).

The Project site, including the haul road, is located within the Meadowbank River, Quoich River, and Thelon River watersheds. Four distinct watersheds within the Freshwater Environment local study area were defined as (Figure 3.2-1):

- the A watershed (i.e., where Whale Tail and Mammoth Lake are located) with a total drainage area of 110 km²,
- the B watershed (i.e., located just north of the A watershed, and west of Nemo Lake) with a total drainage area of 7.1 km²,
- the C watershed (i.e., where Nemo lake is located) with a total drainage area of 17.6 km², and
- the D watershed (i.e., the watershed located immediately south of the A watershed) with a total drainage area of 110.6 km². The D watershed is a sub-watershed of the Thelon River watershed. The D watershed was added to the Project to account for potential effects from the proposed alternate discharge location (adaptive management).

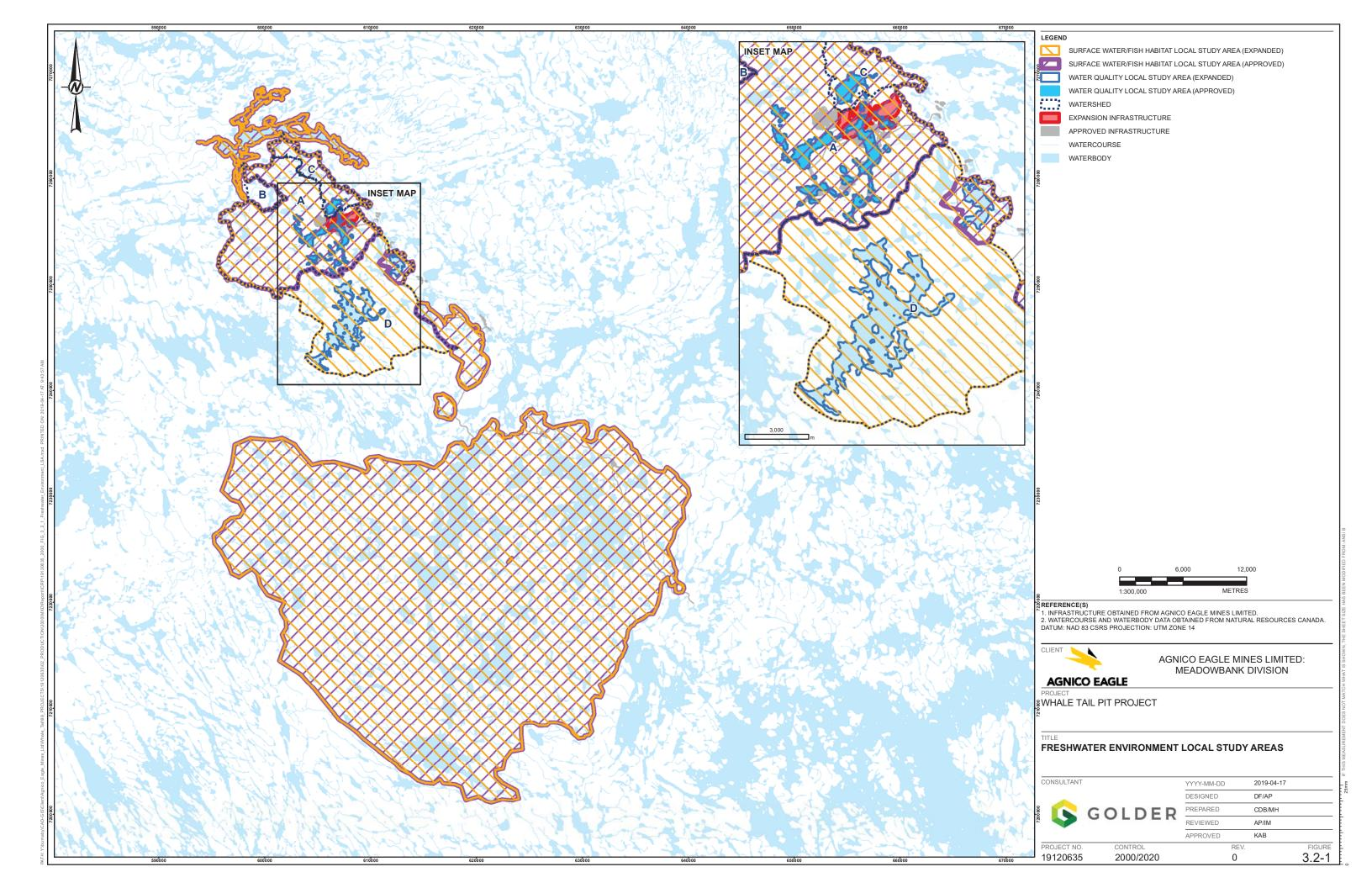
The proposed Mine Site is located within the A watershed and Lake A16 (i.e., Mammoth Lake) and the water management activities are planned in the A watershed, and the C watershed. Watersheds A, B and C each drain into Lake DS1, which drains north to the Meadowbank River (Figure 3.2-1). These watersheds comprise an extensive network of lakes, ponds, and interconnecting streams, and have lake water surface fractions (i.e., the ratio of lake surface area to watershed area) of 16% (A watershed) and 23% (C watershed).

Two types of hydrometric stations were installed in 2015, including six continuous hydrometric stations equipped with data loggers and 16 manual hydrometric stations, primarily reliant on discrete discharge and water level measurements and visual observations.

Derived mean annual water yields for lakes varied between 86 mm (i.e., Lake C38 – Nemo Lake) and 230 mm (Lake A69). The lower water yields at Lake C38 may be attributed to proportions of ineffective areas in the watersheds and the potential for shallow subsurface flow to convey water outside the assumed drainage boundaries.

The majority of the shorelines surveyed exhibit a consistent terrain type related to shorelines that have developed in morainal material. These morainal shorelines were observed at all lakes visited during the field survey. Limited areas of bedrock and shallow sloped sandy shorelines were also observed. As a general characteristic for the surveyed shorelines, the predominant materials are boulder gardens with cobbles with very limited soils or organic materials on top. The outlet channels are short relative to lake dimensions, with a low sinuosity and exhibit the same characteristics for streambed materials. This results in interstitial flow between large boulders or below the surface likely close to the bedrock, making low and moderate flows difficult to observe and measure.





3.2.6 Geology

The Amaruq property is underlain by Archean supra crustal rocks of the metamorphosed Woodburn Lake Group; the same sequence as at the Meadowbank Mine. These rocks are believed to have been deposited in a continental rift setting. They are comprised of mafic to ultramafic volcanic and volcaniclastic rocks interlayered with clastic sedimentary units that include greywacke, siltstone, mudstone, chert and banded iron formation. This rock sequence has been intruded by granitoid rocks and lamprophyres and underwent multiple deformation events and metamorphism to the upper greenschists facies. There are four Paleo-Proterozoic aged events of deformation recognized, two of which have significant effects on the geometry of the deposit.

The main lithological units associated with the Whale Tail deposit include: ultramafic komatiites, clastic sedimentary rocks, mafic volcanic rocks and felsic to intermediate intrusive rocks. Details on these lithological units are provided in (Golder 2016).

3.2.7 Hydrogeology

The primary change to the mine development affecting groundwater inflow is the inclusion of the underground workings, and the additional management of saline groundwater during mining and closure. The expanded Whale Tail Pit is somewhat larger and deeper than the original planned pit; however, the general potential effects of the Project related to this pit will be similar to the ones previously identified in the 2016 ICRP (Agnico Eagle 2016b). IVR Pit will be entirely located within permafrost and the potential effect of this pit on the groundwater flow regime will not be significant until post closure, when the permafrost below the pit is predicted to degrade, eventually forming an open talik which will connect the IVR Pit lake to the deeper groundwater flow system.

Existing conditions were described to provide context for groundwater quantity and quality assessment within the 2016 Hydrogeology Baseline Report (FEIS Volume 6, Appendix 6-A; Agnico Eagle 2016c). Additional data was collected to verify baseline data and assumptions in the predictive hydrogeological modelling (Golder 2019a).

Two groundwater flow regimes that are typically present in areas of continuous permafrost are also present at the Project site: a deep groundwater flow regime beneath the base of the permafrost; and a shallow flow regime located in an active (seasonally thawed) layer at the ground surface. With the exception of areas of taliks (areas of locally thawed ground) beneath larger lakes, the two groundwater regimes are isolated from one another by thick permafrost.

The shallow groundwater regime is active only seasonally during the summer months, and the magnitude of the flow in this layer is typically several times less than runoff from snowmelt (Woo 2011). Groundwater in the active layer primarily flows to local depressions and ponds that drain to larger lakes; therefore, the total travel distance would generally extend only to the nearest pond, lake, or stream. Water in the surface active layer is stored in ground ice during the cold season and is then released when the ice thaws in late spring or early summer, thus providing flow to surface waterbodies (Woo 2011). During the warm season, groundwater in the active layer is recharged primarily by precipitation.

Groundwater flow within the deep groundwater flow regime is limited to the sub-permafrost zone. Regionally, this deep groundwater flow regime is connected to the ground surface only by open taliks underlying larger lakes. The elevations of these lakes are expected to be the primary control of the regional groundwater flow directions in the deep groundwater flow regime, with density gradients (density differences are the results of water chemistry, specifically salinity) providing a secondary control on groundwater flow directions. Evaluation of density gradients versus elevation gradients indicates that density driven flow in this Project is not significant near the mine development, largely because the groundwater is not highly saline. The elevations of lakes with underlying open taliks in the baseline study area indicate that Whale Tail Lake is likely both a groundwater recharge and discharge zone. Hydraulic gradients are expected to range from slightly downward to

AGNICO EAGLE

slightly upward, with a downward gradient present in the north basin (flow of water from Whale Tail Lake to DS1) and an upward gradient present in the south basin (flow of water from Lake A70 to Whale Tail Lake). The Total Dissolved Solids (TDS) of groundwater (or salinity of groundwater) is expected to increase with depth, resulting in increased density of groundwater with depth. This can result in fluid density gradients which will tend to lessen the upward flow of denser groundwater water due to the buoyancy effect.

From late spring to early autumn, when temperatures are above 0°C, the active layer thaws out. Within the active layer, the water table is expected to be a subdued replica of topography, and flow directions are expected parallel the topographic surface. Project area groundwater in the active layer flows to local depressions and ponds that drain to larger lakes at velocities estimated to range from about 0.004 to 0.08 m/day.

Taliks exist beneath waterbodies that have sufficient depth such that they do not freeze to the bottom over the winter. Beneath small waterbodies that do not freeze to the bottom over the winter, a talik bulb that is not connected to the deep groundwater flow regime will form (a closed talik). When the size of a waterbody is above a critical value, the talik beneath the waterbody will be an open talik, which connects to the deep groundwater flow regime beneath the permafrost. Elongated waterbodies with central pool(s) (where the depth is greater than the range of winter ice thickness), and a width of 300 m or greater are expected to have open taliks extending to the deep groundwater flow regime at the Project site. Circular lakes with a central pool (where depth is greater than the range of winter ice thickness) and a radius of 300 m or greater are expected to have open taliks extending to the deep groundwater flow regime.

Additional data were collected to verify baseline data and assumptions in the predictive hydrogeological modelling (Golder 2019a). The data collected included:

- Installation of a Westbay well systems in the talik zone below Whale Tail Lake in 2016 and 2018 to monitor hydraulic heads, test hydraulic conductivity, and collect groundwater samples from multiple intervals in the open talik.
- Collection of 49 additional measurements of hydraulic conductivity in unfrozen areas of bedrock.
- Thermal analysis in 2017 to refine the understanding of permafrost and talik characteristics near Whale Tail Lake and to provide input into the planning of a 2017 field thermistor installation program in the northern portion of the Lake.
- Thermal analysis in 2018 to forecast the evolution of permafrost beneath Whale Tail Pit and IVR Pit post-closure.

The above data collection was used to update the conceptual hydrogeological model that concluded that:

- A downward vertical hydraulic gradient is present in the area of Whale Tail Pit. This indicates that the prediction of the Whale Tail Pit and IVR Pit lakes being a groundwater recharge boundary is reasonable.
- A closed talik is present in the northern portion of Whale Tail Lake and an open talik is present in the southern portion of Whale Tail Lake.
- The hydraulic conductivity adopted for the Project (Golder 2019a) was conservative for the prediction of groundwater effects. Subsequent packer testing indicates the permeabilities of deep sub-permafrost bedrock is lower than what was assumed in the FEIS, which resulted in updated predicted inflows and TDS quality in the underground being lower than what was previously predicted in the FEIS.



3.2.8 Seismicity

The mine site is located in an area of relatively low seismic risk. The peak ground acceleration (PGA) for the area was estimated using seismic hazard calculator from the 2010 National Building Code of Canada-Natural Resources Canada (NRC) website (NRC 2010). The estimated PGA is 0.019 g for a 5% in 50-year probability of exceedance (0.001 per annum or 1 in 1,000-year return) and 0.036 g for a 2% in 50-year probability of exceedance (0.000404 per annum or 1 in 2,475-year return) for the area.

3.3 Chemical Environment

3.3.1 Surface Water and Sediment Quality

Baseline surface water and sediment quality characteristics presented herein were extracted from the Volume 6 FEIS Addendum (Agnico Eagle 2018a).

Baseline water and sediment quality studies for the Whale Tail Pit study area and the haul road were completed in 2014 and 2017. The updated Core Receiving Environment Monitoring Program (CREMP 2018b) baseline study report prepared for the Addendum amalgamates the 2014 and 2015 monitoring data with data collected in 2016 and 2017. Additional data from the Whale Tail Pit study area core lakes and lakes under consideration for the alterative discharge location were collected in 2018.

A Mercury Monitoring Plan was developed to define supplemental sampling methods and data evaluation techniques (Agnico Eagle 2018b). A compendium of mercury data collected to-date for water, sediment, benthic invertebrates, zooplankton, and soil is available as a memorandum (Azimuth 2016).

Water quality data in the Project area were collected and analyzed for general parameters (field and laboratory), major ions, nutrients (carbon, phosphorus, and nitrogen), total and dissolved metals, and selected organic compounds. Water quality data were compared to the Canadian Council of Ministers of the Environment (CCME) Canadian Environmental Quality Guidelines (CEQG) for the protection of freshwater aquatic life (CCME 1999) and Canadian Drinking Water Quality Guidelines (CDWQG; Health Canada 2014). Health-based standards were given priority over aesthetic and operational guidelines. For additional context, the results were also qualitatively compared to the chemistry data from the reference lakes and compared against trigger and threshold values developed for the Meadowbank CREMP – Whale Tail Pit Addendum (Azimuth, 2016). For context, thresholds are considered regulatory guidelines or benchmarks below which adverse effects are not expected; triggers are early warning levels and are less than threshold values.

Sediment quality data were screened against the CCME interim sediment quality guidelines (ISQGs) and probable effect level (PEL) concentrations (CCME 2004).

3.3.2 Water Quality

The majority of water chemistry constituent concentrations were below the analytical detection limit for samples collected in 2014 and 2015.

Similar results were observed in 2016 and 2017. Chemical constituents with concentrations below the analytical detection limit included cyanides (free and total), most metals (total and dissolved), nitrate, nitrite, and ammonia. No guideline exceedances of the drinking water or aquatic life guidelines were observed for metals. Minor seasonal fluctuations were noted, as well as a slight increasing trend in specific conductivity at Whale Tail Lake (South Basin) and Mammoth lake.

26

The following sections provide a summary of results by study area.



Lakes – Whale Tail Pit Study Area and Reference Lakes

Water temperature in lakes ranged from 6.3 to 15.3°C during the summer months (2014 to 2017) with minor thermal stratification evident at some deeper locations. The water column was generally well mixed with uniform specific conductivity (generally less than 25 μ S/cm) and sufficient oxygen to support aquatic life (i.e., above the CEQG threshold). Lake water pH was circum-neutral (6.2 to 7.7) in all lakes.

Surface water collected during the open water season was characteristic of low productivity headwater lakes in the Arctic; soft, with low alkalinity, low TDS (less than 45 mg/L), low turbidity (and corresponding high Secchi depth) and low Total Suspended Solids (TSS; less than 2 mg/L).

Nutrient concentrations were generally very low in all lakes (2014 to 2017), with most samples having concentrations below detection limits. The highest concentration of ammonia was measured in Whale Tail North Basin (0.1 mg-N/L) during September 2014, while the maximum concentration of total phosphorus (0.032 mg-P/L) was measured in Lake A76 during April 2016. Most samples had ammonia and total phosphorus concentrations that were less than 0.02 mg-N/L and 0.004 mg-P/L, respectively.

Concentrations of metals were below analytical detection limits in most samples; when concentrations were quantifiable, values were below the CCME Canadian Environmental Quality Guidelines (CEQG) for the protection of freshwater aquatic life (CCME 1999) and CDWQG (Health Canada 2014). Samples collected for arsenic speciation in August 2017 contained low concentrations of the five species tested. Arsenite [As(III)] was the predominant form determined, with only minor contributions of dimethylarsonic acid (DMA) (<6% of dissolved As) determined in samples from Nemo Lake and Mammoth Lake. All other species [methylarsonic acid (MMA), As(V), AsB] were below the analytical detection limit (\le 0.020 µg/L).

There were a small number of constituents with concentrations that exceeded the Meadowbank trigger values (i.e., conductivity, hardness, calcium, magnesium, and potassium); however, triggers for these constituents were based on baseline/reference data from the Meadowbank project lakes and were provided for context only. Overall, the 2014 to 2017 water quality results from the lakes in the Whale Tail Pit study area were similar to results from the reference lakes. For some constituents (e.g., chloride, electrical conductivity), a subtle increasing trend was noted at Whale Tail South and Mammoth when comparing data obtained from 2014 to 2017; the source of which is unknown at this time.

Baselines studies were carried out in Lake D1 and Lake D5, located within the watershed D. These lakes have been identified as potential alternate discharge locations and included in the adaptive management program for the Project.

Water quality in Lake D1 and Lake D5 were similar to that observed in other lakes of the Whale Tail Pit study area. Limnology profiles and surface water samples were collected in mid-August 2018. Surface water samples were also collected in late-September, when water temperatures had dropped to near freezing. Limnology profiles in mid-August indicated that the water column was well-mixed with dissolved oxygen concentrations within CEQG ranges, circumneutral pH, and similar conductivity as observed in the other lakes (lower in Lake D1 at approximately $15 \,\mu$ S/cm compared to Lake D5 at approximately $25 \,\mu$ S/cm).

Surface water in Lake D1 and D5 during the open-water season was characterized as having soft water (hardness less than 11 mg/L), low alkalinity (less than 10 mg/L), low TDS (less than 23 mg/L), low turbidity (less than 1 NTU), and low TSS (less than 2 mg/L). Most nutrients had concentrations reported results at less than or near detection limits. The exceptions were two samples (one from each lake) collected in late September that had total phosphorus concentrations of 0.007 mg-P/L. Concentrations of metals were below detection limits in most samples; when concentrations were quantifiable, values were below the CDWQG and CEQG. Conductivity, hardness, calcium, and magnesium concentrations in Lake D5 (but not in Lake

AGNICO EAGLE

D1) were greater than the CREMP (Azimuth 2016) trigger values. One sample from each lake was collected for arsenic speciation. Concentrations of all species were less than detection limits ($\leq 0.020 \,\mu\text{g/L}$) with the exception of arsenite [As(III)] in the sample from Lake D5, which was 0.048 $\,\mu\text{g/L}$ or 37% of the total arsenic concentration.

Tributaries

In situ water quality measurements taken at the tributary stations in the Whale Tail Pit study area and the haul road study area show the water to be well oxygenated with dissolved oxygen concentrations consistently above 9.5 mg/L and low specific conductivity at all stations (i.e., less than or equal to $34 \mu S/cm$). Tributary pH was circum-neutral (6.2 to 7.3) across all stations.

Nutrient concentrations were low in the tributaries with results less than the detection limit in most samples. Ammonia was less than the detection limit in most samples with a higher maximum concentration detected in a tributary from the Whale Tail Pit study area (0.007 mg-N/L) as compared to the maximum detected in the haul road study area (0.005 mg-N/L). Phosphorus was detected more frequently in the tributary samples as compared to the lake samples. In the Whale Tail Pit study area, total phosphorus ranged from less than the detection limit to 0.004 mg-P/L and ranged from less than the detection limit to 0.007 mg-P/L in the haul road study area. The median value in tributaries (in both study areas) was 0.002 mg-P/L while the median was less than the detection limit in the lakes.

Metals were below the analytical detection limit in most samples, and when they were detected, concentrations were below the CDWQG and CEQG, with two exceptions. Aluminum was above the CWQG at two stations (A55-A17 and A5-A4) in August; all other detectable metal concentrations were less than the CEQG and the CDWQG.

Concentrations in the tributary samples did not exceed the Meadowbank triggers and thresholds.

3.3.3 Sediment Quality

Sediment collected from lakes in the Whale Tail Pit study area contained concentrations of metals as sediment from reference lakes. Arsenic and chromium concentrations exceeded either ISQG or PEL in sediment samples collected in 2014 to 2017 from the Whale Tail Pit study area (Whale Tail Lake, Mammoth Lake, Nemo Lake) and in the reference lakes (Inuggugayualik Lake and Pipedream Lake). Chromium concentrations were also above Meadowbank trigger values at Pipedream Lake, Mammoth Lake, and select locations in Whale Tail Lake. Arsenic concentrations were above Meadowbank trigger values at Inuggugayualik Lake, Mammoth Lake, and Whale Tail Lake. Maximum arsenic and chromium concentrations were observed in the north basin of Whale Tail Lake (i.e., 1,760 mg/kg arsenic dry weight and 210 mg/kg chromium dry weight). Copper concentrations were above the ISQG in most samples from lakes sampled during 2014 to 2017. Concentrations of zinc, cadmium, lead, and mercury were below ISQG guidelines at most locations and were below PEL guidelines in all samples. Similar concentrations of metals and guideline exceedances were observed for sediment obtained via grab sample compared to coring.

The particle size distribution in the top 3 to 5 cm of sediment from south Whale Tail Lake, Mammoth Lake, Pipedream Lake, and Inuggugayualik Lake was predominantly silt/clay, and characteristic of depositional areas in lakes from this region. A coarser particle size distribution was evident in samples collected from Nemo Lake and north Whale Tail Lake with sediment collected at similar depth (i.e., 8 ± 1.5 m) being predominantly silt/sand.

Sediment concentrations of hydrocarbons and polycyclic aromatic hydrocarbons were consistently low at all lakes sampled and below analytical detection limits.

Sediments collected from Lake D1 and Lake D5 in August 2018 were similar to sediment from other lakes in the Whale Tail Pit study area. As observed in the core and reference lakes, arsenic and chromium concentrations exceeded the ISQG and

AGNICO EAGLE

frequently also exceeded the PEL. Copper concentrations frequently exceeded the ISQG but did not exceed the PEL, and cadmium concentrations occasionally exceeded the ISQG. Chromium concentrations occasionally exceeded the CREMP (Azimuth 2016) trigger values in both lakes. Concentrations of lead, mercury, and zinc were below ISQG. Similar concentrations of metals and guideline exceedances were observed for sediment obtained via grab sample compared to coring. Particle size distribution was predominantly silt/clay. Concentrations of hydrocarbons and polycyclic aromatic hydrocarbons were consistently low in both lakes and below analytical detection limits.

3.3.4 Groundwater Quality

Existing conditions were described to provide context for groundwater quantity and quality assessment within the 2016 Hydrogeology Baseline Report (FEIS Volume 6, Appendix 6-A; Agnico Eagle 2016c). Additional data were collected to verify baseline data and assumptions in the predictive hydrogeological modelling (FEIS Addendum Volume 6, Appendix 6-A; Agnico Eagle 2018a and Golder 2019a).

Groundwater quality for the Project has been inferred to be similar to the Meadowbank Mine based on similar geology and permafrost conditions (Knight Piésold 2015a), namely, that the majority of groundwater inflow to the Whale Tail Pit is from a shallow closed talik. These data characterize the shallow groundwater quality (i.e., in the unfrozen portion or the talik bulb and in the shallow portion of the through talik) for the Project. Site-specific information on groundwater quality at depth (sub-permafrost) was obtained in 2016 through the installation and sampling of a Westbay system which provided groundwater flow and quality information at various depth intervals. Groundwater sampling and hydraulic head measurements of the Westbay multi-level system was undertaken in November 2018 (Golder 2019a) to supplement previous data collected from the Westbay multi-level system in 2016. This information was used to represent deep, sub-permafrost groundwater inflow to the base of the Whale Tail Pit and to the Underground workings. Consistent with previous interpretations, the IVR Pit is within permafrost and is not expected to have groundwater inflow during mining. Following reflooding and the formation of the IVR Pit lake, the permafrost is predicted to eventually melt and connect the IVR Pit lake to the deep bedrock flow system (Golder 2019a).

Shallow groundwater quality: Groundwater quality in the shallow, closed talik at the Whale Tail Pit is assumed to be that of the Meadowbank Mine as previously defined (Knight Piésold 2015a). It has high to very high hardness, neutral to slightly basic pH and good buffering capacity. As part of the FEIS Addendum, the TDS concentrations range from 193 to 1,900 mg/L. Based on the updated modelling, the TDS concentration was predicted to decrease from 120 mg/L in 2019 to 10 mg/L in 2025 (Golder 2019a). Groundwater inflow is controlled by the shallow bedrock hydraulic conductivity. Concentrations of fluoride, copper, iron, and selenium are elevated in comparison to guidelines for the protection of aquatic life and drinking water. The higher percentile values for nitrogen-containing compounds, aluminum, arsenic, boron, hexavalent chromium, molybdenum, and zinc exceed the CEQGs. Additionally, several of these parameters as well as chloride, manganese and sodium exceed aesthetic drinking water guidelines.

Sub-permafrost groundwater quality: The groundwater quality results obtained from the Westbay well system at Whale Tail provide reliable information on site-specific composition of groundwater to depths of 392 mbgs. Water quality was calculated based on analytical results received from each sample collected, from which was removed the proportion of fresh water introduced during drilling defined based on the range of fluorescein values observed during well development. Details of the test program are included in Golder (2017).

Salinity profile with depth: Site-Specific groundwater samples collected from the Westbay system in 2016 at depths between 276 m and 499 m indicate that the TDS content in the groundwater was between 3,198 mg/L and 4,100 mg/L, with an average of 3,700 mg/L (Golder 2019a). This range is slightly higher than the groundwater TDS concentration measured at



Meadowbank from shallower depths (less than 200 m vertical depth), which is expected based on the deeper sample collection. The Westbay well data along with data from other sites in the Canadian shield were used to help extrapolate the TDS concentrations to deeper depths for the Project area. Consistent with other sites in the Canadian Shield, concentrations of TDS in groundwater are inferred to increase with depth, primarily in response to upward diffusion of deep-seated brines.

3.3.5 Geochemical Characterization of Waste Rock

Geochemical characterization of waste rock presented herein were extracted from Evaluation of the Geochemical Properties of Waste Rock, Ore, Tailings, Overburden and Sediment Report (Golder 2018c). This report builds on Golder (2016), through the inclusion of additional waste rock samples to capture the expansion of Whale Tail Pit, as well as samples from IVR Pit and Underground.

The main lithological units that will be mined for the Project include: komatiites, sedimentary rocks (greywacke, iron formation and chert), basalts, and diorites. Mineralization in the Whale Tail Pit expansion, IVR Pit and underground is low sulphur, but the sulphur carries arsenic which is enriched in all waste rock types.

Most of the waste rock lithologies to be disturbed by mining of the Whale Tail Pit, Underground, and IVR Pit are non-potentially acid generating (NPAG - 79%) and include komatiite, iron formation, basalt, south greywacke and diorite. These units will not require means to control acid rock drainage (ARD).

PAG waste rock includes some komatiite and iron formation samples, as well as the chert and central greywacke units, while the north greywacke unit has a variable ARD potential. This unit occurs in all three mining zones evaluated to date. Testing is on-going to determine if this material is likely to develop acidic conditions in the long-term. To date, longer-running and additional kinetic test results suggest that the PAG rock is not likely to generate ARD at site for decades if no ARD control mechanisms were put in place (FEIS Addendum Volume 5, Appendix 5-E, Section 4.7; Agnico Eagle 2018a). This period of time is longer than the anticipated duration of mine construction and operations. ARD control mechanisms (a thermal cover of NPAG/NML waste rock) will nonetheless be implemented during mining operations. All PAG/ML waste rock developed from the Project will be permanently stored in the WRSFs.

Arsenic continues to be the principal element of environmental interest. It is released in leachate from basalt, komatiite, and iron formation waste rock at elevated concentrations relative to other waste rock and to site water quality criteria, in short-and long-term leach tests. These elevated concentrations do not mean that water contacting this rock at site will necessarily exceed the Effluent Limits (NWB 2AM-WTP1830) because conditions at site differ substantially from the aggressive leaching conditions of the laboratory tests. The arsenic is anticipated to be sourced from sulphide minerals including arsenical pyrite, arsenopyrite and trace amounts of arsenic sulfosalts (gersdorffite) observed in komatiite and iron formation but with varying degree of exposure (i.e., some sulphides are locked in). As such, preventing oxidation is expected to minimize arsenic leaching. The effects of arsenic leaching from waste rock on the quality of mine effluent are evaluated in the water quality model (Golder 2019c).

Infrastructure construction and WRSF cover material will be sourced from mine development rock, particularly the diorite and south greywacke, as well as NPAG and low leachable (NML) rock from other units. PAG and ML rock will not be used for construction. Sampling and testing of waste rock for ARD and ML will continue during mine operation to segregate suitable waste for use in construction and closure from that which will report directly to the WRSFs, as described in the Operational ARD/ML Sampling and Testing Plan (Agnico Eagle 2019b). The ARD potential of waste rock will be classified based total sulphur and total inorganic carbon and the ML potential will be inferred from the total arsenic content; all analyses will be completed at the Meadowbank onsite assay laboratory.



All waste rock from underground will be managed in the Underground WRSF prior to use as backfill in the mine such that no waste rock from underground will remain on surface after mine closure. Underground waste rock will be managed separately from the Whale Tail Pit and IVR Pit waste rock as it is anticipated to have elevated salinity associated with drilling brine and deep groundwater.

3.3.6 Geochemical Characteristics of Ore and Tailings

A geochemical characterization program investigated the geo-environmental properties of both waste rock and ore at the Project. Geochemical characterization of ore presented herein were extracted from Evaluation of the Geochemical Properties of Waste Rock, Ore, Tailings, Overburden and Sediment Report (Golder 2018c).

Ore is PAG and metal leaching and will be stored temporarily in ore pads at the Whale Tail site. All ore will be shipped off-site before closure. Ore will ultimately report to tailings after processing at the Meadowbank Mill, with tailings management at the Meadowbank Mine regulated under the Meadowbank Water Type A Water Licence 2AM-MEA1530.

3.3.7 Geochemical Characterization of Overburden

Geochemical characterization of Overburden presented herein were extracted from the Evaluation of the Geochemical Properties of Waste Rock, Ore, Tailings, Overburden and Sediment from the Whale Tail Pit Report (Golder 2018c).

The overburden and lake sediment are NPAG based on the low sulphide sulphur content. Arsenic leaching potential is low in the overburden whereas it is elevated in the lake sediments. All lake sediment will be stored permanently in the WRSFs. The overburden will be co-disposed with the waste rock in the WRSFs or it will be temporary stored in the overburden stockpile.

3.4 Biological Environment

3.4.1 Vegetation

Baseline vegetation characteristics for the Project presented herein were extracted from Section 5.4 (FEIS Addendum, Volume 5; Agnico Eagle 2018a).

The 2014, 2015, and 2016 vegetation surveys identified 181 vascular plants in the Project area, of which 150 were identified to species level and 31 were identified to genus level. A total of 99 non-vascular plants (33 bryophytes and 66 lichens) were identified from field surveys. Of these, 10 specimens were identified to genus level.

The most common and widespread vascular species found were the northern Labrador-tea (*Rhododendron tomentosum*) and mountain cranberry (*Vaccinium vitis-idea*), which were both observed in 99 of the 126 plots surveyed and present in all ELC types. The overall findings indicate that the majority of the areas surveyed consist of low-diversity vascular plant communities dominated by fewer than 10 species. The most common and widespread non-vascular species found were arctic butterfingers lichen (*Dactylina arctica* ssp. *arctica*) and green witch's hair lichen (*Alectoria ochlroleuca*) which were observed respectively in 69 and 60 of the 126 plots surveyed and present in all ELC types.

Only two federally listed plant species (i.e., the moss species Porsild's bryum [Haplodontium macrocarpum] and felt-leaf willow [Salix silicicola]) have been identified within Nunavut; these species and suitable habitat were not observed within the LSA during field programs (Dougan and Associates 2017). Of the 107 confirmed vascular species recorded during field programs, six are territorially listed as Sensitive (CESCC 2011). A full list of the vascular and non-vascular species recorded during field surveys and their CESCC status is presented in Section 5.4, Appendix 5-C (FEIS Volume 5; Agnico Eagle 2016c).



3.4.2 Terrestrial Wildlife

Baseline terrestrial wildlife for the Project presented herein were extracted from Section 5.5 – Terrestrial Wildlife (FEIS Addendum Volume 5; Agnico Eagle 2018a).

Wildlife represents important ecosystem components, and some species are protected by legislation and/or are important to IQ. In addition to the environmental monitoring information collected at the Meadowbank Mine and wildlife baseline studies completed for the Project during 2014 and 2015. In November of 2016, caribou were designated as threatened by COSEWIC (COSEWIC 2016). Recently, caribou from the Lorillard and Wager Bay herds were collared in spring (2018) and that information was collected and used to support the FEIS Addendum (Agnico Eagle 2018a).

Caribou are an important part of the Arctic ecosystem, and a key part of the culture and traditional economy of Nunavut. There are five migratory barren-ground caribou herds identified in the Kivalliq including the: Beverly, Ahiak, Wager Bay, Lorillard, and Qamanirjuaq (FEIS Volume 5; Agnico Eagle 2016c). As a result, Inuit traditionally did not live at or near the calving grounds but rather chose to remain at a distance and set up camps along the migration routes (FEIS Volume 7; Agnico Eagle 2016c). Elders have stated that there are no caribou calving grounds identified near the Project area (FEIS Volume 7, Appendix 7-A; Agnico Eagle 2016c), and according to Nagy et al. (2011), the nearest calving ground to the Project is over 100 km away. No caribou mortalities have occurred on the AWAR since 2013 Terrestrial Environment (FEIS Addendum Volume 5; Agnico Eagle 2018a) as documented between 2007 and 2017.

Other land animals important to the communities include ungulates, such as muskox, and fur-bearing species, such as Artic wolves, Grizzly bears, wolverines and raptors. Small mammals are a significant food resource for a variety of predatory mammals and birds. Several species, including Arctic hare, Arctic ground squirrel, and northern collared lemming, were observed during 2014 baseline studies.

3.4.3 Avifauna

Baseline studies near the Project in 2015 found a total density of 1.41 birds per hectare representing 13 species (FEIS Volume 5, Appendix 5-C, Section 4.3.3.1; Agnico Eagle 2016c), results which were comparable to the control area in 2015.

Project baseline monitoring continued in 2016 for the upland breeding bird species with 22 species detected at 20 Whale Tail plots with a density of 1.19 birds per hectare (Dougan and Associates 2017). A total of 23 species were detected at 20 control plots with a density of 0.75 birds per hectare (Dougan and Associates 2017).

3.4.4 Aquatic Life

Baseline aquatic life for the Project presented herein were extracted from Section 6.5 – Fish and Fish Habitat (FEIS Addendum Volume 6; Agnico Eagle 2018a).

Burbot and forage fish species (Ninespine Stickleback and Slimy Sculpin) were added to the fish and fish habitat baseline study.

Fish and fish habitat baseline studies were completed in 2014, 2015, and 2016 including the areas in close proximity to the proposed haul road and Whale Tail Pit area. Lower trophic community (phytoplankton, zooplankton, benthic invertebrates, and periphyton) baseline studies were completed in close proximity to the Whale Tail Pit in 2014, 2015, 2016, and 2017.

Fish habitat was evaluated at 28 watercourses proposed to be crossed by the haul road. Watercourse descriptions are provided in Volume 6, Appendix 6-D– Fish and Fish Habitat Section of the FEIS (Agnico Eagle 2016c). Three watercourses (at crossing km 16.0, km 23.9, and km 32.3) were classified as rivers (large, flowing open channels) with potential habitat for VCs,



such as Arctic Char and Arctic Grayling. These large rivers provide spawning, rearing, and foraging habitat for small-bodied fish, and provide migratory corridors and various habitat functions for large-bodied fish (e.g., Arctic Char, Arctic Grayling).

Five streams (at km 3.4, km 10.7, km 20.0, km 26.1, and km 43.5) may also provide potential corridors for large-bodied fish. However, the majority of the crossing locations (n = 20) only had the potential for seasonal use by small-bodied fish such as Ninespine Stickleback or Slimy Sculpin. Six watercourses (at km 2.1, km 26.1, km 28.3, km 36.2, km 41.8, km 51.2) are unlikely to support fish due to lack of surface water flows (FEIS Volume 6, Appendix 6-D; Agnico Eagle 2016c), all of which were characterized by contributing drainage areas of less than 4 km² in size. Sixteen crossing locations were on boulder-dominant stream sections, potentially restricting fish passage to upstream locations. Potential spawning habitat for Arctic Grayling (i.e., areas of gravel substrate) was identified at two watercourse crossings: km 16.0 and km 44.8.

A total of 52 fish were captured using 186 mins of fishing effort at 11 watercourse crossing locations along the haul road alignment. Five species were captured. Slimy Sculpin were the most abundant, followed by Arctic Char, Arctic Grayling, Burbot, and Ninespine Stickleback. Arctic Char were captured at three watercourses upstream of Pipedream Lake (Tasirjuaraajuk Lake), a lake that supports Arctic Char, based on IQ (FEIS Volume 7, Appendix 7-A; Agnico Eagle 2016c).

Minor route adjustments were identified for the haul road since 2015 as detailed design continued, and the road width may increase from 9.5 m to 15 m; however, no additional watercourses or waterbodies are crossed and existing crossings are either the same or have moved short distances (i.e., less than 50 m). Bathymetric surveys of 19 lakes in the LSA identified Lake A17 (Whale Tail Lake) as the largest lake by both surface area and volume. Coarse substrates (i.e., gravel, cobble, boulder, and bedrock) dominated the littoral zone of both Lake A16 (Mammoth Lake) and Lake A17 (Whale Tail Lake). The 16 small lakes surveyed for bathymetry ranged in maximum depths from 1.8 m in Lake A55 to 25.0 m in Lake A20. Surface areas ranged from 3.0 ha in each Lakes A47 and A49 to 63.0 ha in Lake A65 (FEIS Volume 6, Appendix 6-M; Agnico Eagle 2016c).

Lake Trout spawning habitat was investigated in Whale Tail Lake during late-August 2016. A total of 15 high-potential spawning shoals were identified throughout the lake, based on depth, substrate, and slope. A total of 11 underwater video cameras deployed from August 27 to 31, 2016 were used to detect fish presence at these shoals in an attempt to verify spawning shoal locations. Although no spawning was observed, Lake Trout were the most frequently observed fish species at these shoal locations, and one instance of a male Lake Trout following a female was recorded, which is behavior often associated with spawning. Data collection was limited to daylight hours due to technological constraints, which may have attributed to the lack of observed spawning behavior which most frequently takes place after dark. Lake Trout spawning was not assessed at other lakes within the Project area.

Fish habitat was assessed at 31 headwater streams of the A watershed. Potential Arctic Grayling spawning habitat (i.e., gravel substrate) was observed at two locations in Stream A63-A18, however, no Arctic Grayling eggs or adults were observed nor collected (FEIS Volume 6, Appendix 6-K; Agnico Eagle 2016c).

A total of 2,270 fish were captured during baseline sampling in lakes and streams in the RSA near the Whale Tail Pit. Seven species were captured: Arctic Grayling, Arctic Char, Lake Trout, Round Whitefish, Burbot, Slimy Sculpin, and Ninespine Stickleback.



4.0 SECTION 4 • PROJECT DESCRIPTION

4.1 Location and Access

The Project is located approximately 150 km north of the hamlet of Baker Lake (Figure 2.1-1), additional detail on the location is provided in Section 2.0.

Construction of the haul road with a top width of 9.5 m was completed in November 2018. The constructed haul road connects the Vault Pit to the Amaruq exploration camp site and may be upgraded to a double lane (15 m top width) to ensure safe passage of haul trucks as described in Section 2.0. Agnico Eagle has sole responsibility for the construction upgrade and ongoing inspection and maintenance of all of the components of the haul road, including the road bed, the bridges, the culverts, and the borrow/quarry sites used in the construction.

Meadowbank Mine relies on marine transportation (to Baker Lake) for most of its supplies including fuel, construction and operation equipment, materials and consumables, including dangerous goods, food, household goods and other non-perishable supplies. The current marine activity will simply be extended for an additional four years of operations (e.g., no additional ship trips are expected with the Project expansion).

Personnel (non-local crew) will access the Project site via the currently approved Airport Facilities at the Meadowbank Mine from which they will be transported by the haul road directly to the Project site. There are no anticipated changes to the currently approved Airport Facilities at the Meadowbank Mine. Agnico Eagle initially proposed to progressively reclaim the small airstrip at the exploration site with surface material to be reused as construction material for the Project. Upon further Project optimization, Agnico Eagle decided to use the existing airstrip as a construction access road for Whale Tail Dike. A section of the expanded haul road near the Whale Tail Pit site will be used as an emergency airstrip.

The haul road will not be publicly accessible; rather it will be only used by Agnico Eagle and its employees of its contractors.

4.2 Site History

The Project site history dates back to 2003. Exploration activities by operators are summarized in Table B-1 in Appendix B.

Table A-2 in Appendix A provides a summary of all existing licenses, permits, and authorizations for Meadowbank Mine and the Project to date, organized by agencies.

4.3 Site Geology

The Amaruq properties are underlain by Archean supra crustal rocks of the metamorphosed Woodburn Lake Group. These rocks are believed to have been deposited in a continental rift setting and include mafic to ultramafic and volcaniclastic rocks interlayered with clastic sedimentary units that include greywacke, siltstone, mudstone, banded iron formation, and chert. This rock sequence has been intruded by granitoid rocks and lamprophyres and underwent multiple deformation events and metamorphism.

The geology of the Whale Tail deposit is described in more detail in the Geochemistry Report (FEIS Addendum Volume 5, Appendix 5-E; Agnico Eagle 2018). There is some consistency between the main lithological units found at Meadowbank Mine (intermediate volcanic, iron formation, ultramafic, and quartzite) and those at the Whale Tail deposit, which include ultramafic komatiites, clastic sedimentary rocks, mafic volcanic rocks and felsic to intermediate intrusive rocks.



Three different mineralization styles are present at the Whale Tail deposit, with gold associated with pyrrhotite or arsenopyrite. Mineralization is hosted in the iron formation (as layers, lenses or disseminations), in chert (as silica flooding), and throughout the entire rock sequence (as veins).

Overburden in the Project area consists of shallow till overlying the undulating bedrock surface. There are also scattered bedrock outcrops and eskers as described in the FEIS Volume 5, Appendix 5-A (Agnico Eagle 2016c).

4.4 Project Summary

Development plans and potential impacts and benefits resulting from the Project have been presented on an ongoing basis to the general public, community organizations, community leaders, businesses, and government. The feedback obtained from this engagement activity has been incorporated in the Project planning to optimize the Project from an environmental and socio-economic point of view, including costs and operability. This is part of Agnico Eagle's approach to sustainable development in mining: to limit negative environmental and social impacts and to enhance positive impacts. Agnico Eagle has adopted a precautionary approach while developing the Project for the purpose of evaluating its potential impacts. As such, conservative assumptions have been used for design criteria and performance modelling of the Project, ensuring a robust concept and conservative impact predictions.

As part of the exploration drilling program, some infrastructure has already been developed at the Project site and it will be developed further. The exploration program is being carried out following the approved Type B Water Licence and Land Use Permits; the approved exploration facilities are listed in Sections 1.0 and 2.7.

In relation to the existing exploration facilities, Agnico Eagle transferred to this ICRP Amendment the exploration facilities listed below. The exploration facilities at the Project site that are not covered in this ICRP Amendment will remain covered under the Exploration Facilities Conceptual CRPs (Agnico Eagle 2015a; 2016a):

- the portal, the ramp and the two vent raises (WHL #1 and WHL #2);
- the WRSF;
- the supporting buildings (laydown area, garage, office, warehouse and bulk sample storage); and
- the diversion ditch located south side of the WRSF pad.

The two existing vent raises have been renamed for the Project as WHL #1 and WHL #2.

The works related to upgrading the GSP-1 for the proposed underground mine workings are also covered under this ICRP Amendment.

Construction of the haul road with a top width of 9.5 m was completed in November 2018. The width of the haul road may be upgraded to double lanes from 9.5 m wide to 15 m wide for improved safety.

The on-site infrastructure to support the Project and covered under this ICRP Amendment is listed below. Details for the Project facilities that are not discussed in detailed in this ICRP Amendment are presented in the previously approved 2016 ICRP (Agnico Eagle 2016b):

- expansion of the Whale Tail Pit;
- mining of an additional open pit, the IVR Pit;
- underground mining workings below Whale Tail and IVR pits including a temporary main ventilation system, two
 new vent raises (IVR #1 and IVR #2) and an underground water management system;



- one new stockpile for ore from underground;
- expansion of the underground WRSF;
- expansion of the GSP-1;
- two new Groundwater Storage Ponds (referred to in this document as GSP-2 and GSP-3);
- a new Salt Water Treatment Plant Saltmaker (S-WTP) or low TDS treatment plant for brackish water;
- a new Salt Water Treatment Plant Saltmaker (S-WTP) or high TDS treatment plant for brine water;
- installation of a larger maintenance shop and additional wings to the Main Camp;
- an additional freshwater intake in Mammoth Lake to support explosive mixing;
- a new emulsion plant near Mammoth Lake;
- an additional above ground fuel storage tank (500,000 L capacity);
- five additional underground fuel storage locations (with a total capacity of 700,000 L);
- expansion of Whale Tail Ore Stockpile No. 1;
- relocation and expansion of Whale Tail Ore Stockpiles No. 2 and No. 3;
- a new IVR Ore Stockpile No.4;
- a new IVR WRSF including a contact water collection system;
- two new water discharge diffusers into Whale Tail South Basin;
- a new alternate water discharge diffuser (adaptive management);
- expansion of the Whale Tail WRSF and a new contact water collection system (the WRSF includes a landfill);
- two new temporary NPAG WRSFs (No. 2 & 3);
- relocation of the overburden stockpile;
- two new CRF plants;
- three new water retention dikes (IVR D-1, IVR D-2 and IVR D-3);
- a new Whale Tail Dike seepage pump station;
- a new IVR Diversion;
- a new IVR Attenuation Pond and associated pond pump station;
- new incinerator, composter, and landfarm;
- new transportation routes to expansion facilities including internal access roads;
- widening of the haul road from 9.5 m to 15 m; and
- additional haul road quarries and esker borrow sources.

The infrastructure for the Project is described in detail below. See Figure 1.1-1 for locations.

Agnico Eagle commenced the construction of the Project in 2018 and expects to ultimately achieve full production in 2022. Agnico Eagle is permitted to mine a total of 23.5 Mt of ore from the Whale Tail Pit, the IVR Pit, and underground operations until 2026, for a total of eight-year operation for the Project.

The Project will generate 167.8 Mt of waste rock and 11.3 Mt of overburden for a total of 179.1 Mt.

As ore will be transported to Meadowbank Mine site for milling and processing, tailings (23.5 Mt for the Project) will report to Meadowbank Tailings Storage Facilities, which are authorized under the current Meadowbank Mine Certificate and Type A Water Licence.

Table 4.4-1 presents the milling schedule including mine waste production, along with the ore stockpile evolution and its maximum storage tonnage for the mine life (Project).



Year	Ore Mined (t)	Ore Processed (t)	Waste Rock Excavated (t)	Overburden Excavated (t)
2017	0	0	461,625	199,454
2018	179,003	0	1,087,633	1,236,488
2019	2,196,993	1,642,500	17,238,276	4,111,005
2020	3,070,121	3,040,090	29,701,313	2,947,149
2021	3,915,563	3,829,885	31,461,155	1,342,271
2022	4,674,860	3,070,030	31,707,096	281,150
2023	3,970,053	3,224,997	31,075,034	1,226,057
2024	4,793,044	3,238,079	24,002,432	0
2025	720,634	2,063,214	1,090,886	0
2026 ^(a)		3,411,477		
Total	23,520,271	23,520,272	167,825,450	11,343,574

Table 4.4-1: Mine Plan by Year - Project

4.5 Project Components Description

4.5.1 Underground Mine Workings

Underground operations are planned beneath both the Whale Tail Pit and the IVR Pit. Common and well-known underground mining methods will be used by Agnico Eagle. Underground mining will be mainly (95%), long hole mining with some mechanized cut and fill in flat areas. The configuration will be a mix of transverse and longitudinal stoping. The underground mine will use the existing exploration ramp, and portal, as the main connection to surface for haulage of ore and will also use the two existing exploration vent raises (WHL #1 and WHL #2). Two new vent raises; IVR #1 and IVR#2 and a temporary main ventilation system, are proposed to support the underground operations.

Trucks and scoops are the equipment that will be used for ore extraction. Stopes will be filled with cemented rock fill or rock fill.

It is proposed that the underground operation below Whale Tail Pit will extend to 658 m below the lake water surface (i.e., to 505 m below sea level) and to 234 m below the lake water surface (i.e., to 83 m below sea level) for the underground operation below IVR Pit (FEIS Addendum Volume 6, Appendix 6-A; Agnico Eagle 2018a).

Two CRF plants are proposed for the Project which will be located just east for the IVR Pit (near the IVR Diversion) and just east of the Whale Tail Pit (south of the Whale Ore Stockpile No. 1).

Waste rock from the underground mine will be temporarily stored on surface in the existing exploration underground WRSF which will be upgraded to accommodate additional waste storage as described in Section 4.5.3. Waste rock from the underground workings will be used as backfill in the mine such that no underground waste rock will remain on surface after operations.

During the operational phase of the underground mining, the anticipated average annual volume of water to be treated and discharged from the underground workings will range between 12,000 m³/yr to 127,000 m³/yr (Golder 2020a).

Runoff from underground waste rock is anticipated to contain salinity due to drilling brines (used for drilling in permafrost) and brackish groundwater below the permafrost. Salt leaching will be temporary. On-going kinetic testing has not yet shown any effect of salt on sulfide mineral reaction rate. Salt-water will be captured and treated during operations.

AGNICO EAGLE

⁽a) Assumed balance of ore in stockpile is processed in 2026.

Underground contact water will be managed separately from the runoff from surface. The infrastructure for the management of underground contact water is summarized below (see details in Section 4.5.8):

- GSP-1 (former Pond AP-5) will contain high salinity flows from underground at the start of underground mining while 20% brine is being added to drilling water; and will also receive the brine concentrate from S-WTP (brackish).
- GSP-2 will become operational in 2022 to manage excess low salinity water from the underground inflows below the base of the permafrost.
- GSP-3 is planned as a contingency for operational flexibility and adaptive management opportunities in the event of
 an increase in groundwater flows or if the underground storage is permanently or temporarily unavailable.
- High salinity water (stored in GSP-1) will be treated through the S-WTP (brine), while low salinity water (stored in GSP-2) will be treated in the S-WTP (brackish).
- Treated effluent will be discharged into Mammoth Lake or Whale Tail Lake (South Basin) via diffusers (Golder 2020a).

4.5.2 Open Pit Mine Workings

Whale Tail Open Pit

At the end of operations, the Whale Tail Pit is planned to extend approximately 282 m below current water level of Whale Tail Lake (i.e., to 129 m below sea level). The Whale Tail Pit at its ultimate configuration will extend across the northern edge of Whale Tail Lake and it will have a total footprint area of 62 ha.

As indicated in Section 3.3.5, most of the waste rock lithologies to be disturbed by mining of the Whale Tail Pit, Underground, and IVR Pit are non-potentially acid generating (NPAG - 79%). These units will not require means to control ARD. The remaining 21% of waste rock is classified as PAG. All PAG/ML waste rock developed from the Project will be permanently stored in the WRSFs.

Various lithologies show metal leaching (ML) behaviour (leachable arsenic). The overburden and lake sediment are classified as NPAG based on the low sulphide sulphur content. The leachable arsenic content in the overburden was low whereas it is elevated in the lake sediments. All lake sediments will be stored permanently in the WRSFs. The overburden will be codisposed with the waste rock in the WRSFs or will be temporary stored in the overburden stockpile (see Section 4.5.3 for details).

The geological setting of the ore body is important for open pit slope design and underground mine development. The Whale Tail Pit expansion considered comments received from interested parties during the technical review phase of the FEIS (Agnico Eagle 2016c).

Meadowbank experience indicates a preference for steeper bench faces and wider berms to comply with the Nunavut regulation of minimum 'effective' 8 m berms. The selected pit slope designs for the Whale Tail Pit follow this approach whenever possible; however, drill and blast trials will be carried out early in the mine development to validate and optimize the design.

The mine design approach for the Project pit rock zones consists of selective mining using 10 to 14.4 m benches. The final bench height will typically be 21 m and the bench face angle will vary from 65° to 75° depending on the pit wall. The inter-ramp angles will vary from 41° to 53°.

Bench scale stability was assessed for the original planned Whale Tail Pit by means of Kinematic and Limit-Equilibrium analyses to identify potential bench-scale planar, wedge and toppling instability. Consistent with the original planned Whale



Tail Pit, the design and geotechnical stability for the pit expansion will be monitored using the same best practices currently applied at Meadowbank Mine.

The Whale Tail deposit is partly located within Whale Tail Lake. The approach to develop the pit involves isolating the pit area with three dikes (Whale Tail Dike, Mammoth Dike, and Northeast Dike). The isolated area will then be dewatered during operations and the dewatered water level will be maintained through the life of the Project by diverting most of the fresh water that would otherwise come in contact with the mine site to other sub-watersheds using diversion channels and by pumping (operational dewatering) the remaining contact water to the O-WTP for treatment before discharge into Mammoth Lake. The proposed expansion of the Whale Tail Pit has not changed the concept for the dewatering of the Whale Tail Lake (North Basin). It is proposed that the treated water could also be discharged through two diffusers into Whale Tail Lake (South Basin) or other alternatives (adaptive management). The Northeast Dike will be decommissioned to allow the mining of the IVR Pit.

Agnico Eagle completed the dewatering of Whale Tail Lake (North Basin) in 2020 following the construction of the dike and the fish out. The expansion of the Whale Tail Pit will extend the duration of operations of the dewatered area of the Whale Tail Lake (North Basin). The construction of the IVR Pit will require the dewatering (and fish out) of Lake A49 and a series of shallow lakes and ponds and small watercourses north of Whale Tail Lake. Moving upstream from Whale Tail Lake, these are watercourse A46-A17, Lake A46, watercourse A47-A46, Lake A47, Lake A48, Watercourse A0-A48 and Lake A0. Use of Lake A53 for mining operations will also require approval under the *Fisheries Act*, including DFO-approved fish outs followed by dewatering during the open water seasons of 2020 to 2022.

Flow of surface water into the Whale Tail Pit area will be controlled using the Whale Tail Dike, Mammoth Dike, South Whale Tail Diversion Channel, and Northeast Dike. The Whale Tail Dike will retain water upstream from the pit area. The normal water level of Whale Tail Lake (South Basin) will be raised by 4 m to reroute water flow towards the northwest passage through the South Whale Tail Diversion Channel into Mammoth Lake. The Mammoth Dike will limit the water flow from Mammoth Lake back into the pit during important flood events. The pit area also needs to be protected from water flowing from the North-East Sector. This natural flow pathway will be blocked by the Northeast Dike, allowing the water level to rise approximately 2 m before overflowing towards Nemo Lake. The Northeast Dike (which is within the IVR Pit footprint) will be removed once construction of the IVR Pit is initiated in Year 2 (2020).

Based on bathymetry for the Project, the predicted volume of water in Whale Tail Lake (North Basin) is 3.4 Mm³ at a level of 152.5 m. The lowest point in lake is at 135 m. It is assumed that the top 5 meters will consist of fresh water with low suspended solids. The remaining water volume may contain suspended solids from the re-suspension of lake-bottom sediments which will need to be removed prior to discharge into the environment.

During the operational phase of the Project, the anticipated average annual volume of water to be managed in the Whale Tail Pit will range between 365,000 m³/yr in Year 1 (2019) to 690,000 m³/yr by the end of operations Year 7 (2025).

Contact water draining to the Whale Tail Pit sector will be pumped to Whale Tail Pit Attenuation Pond until the IVR Attenuation Pond is online in Year 4 (2022), after which it will be pumped to the IVR Attenuation Pond. All contact water will be monitored and treated as necessary before discharge during operation. See Section 4.5.8 for additional details on water management components.



IVR Pit

The proposed approach to develop the IVR deposit involves isolating the pit area by controlling surface runoff. The isolated area will be dewatered in Year 2 (Year 2020) for the development and operation of the pit. The dewatered water level will be maintained through the life of the Project by diverting most the clean water to other sub-watersheds via the IVR Diversion and by pumping (operational dewatering) the contact water to the O-WTP for treatment before discharge through diffusers into the Mammoth Lake.

At the end of operations, the proposed IVR Pit is planned to extend approximately 107 m below current water level of Whale Tail Lake (153.5 m) and will have an ultimate footprint area of approximately 43 ha.

A summary of the geochemistry characterization for the waste to be generated by the Project is provided in Section 3.3.5.

The mine design approach for the IVR Pit will be based on results from geotechnical site investigation (see 3.2.3 for more details). Consistent with the Whale Tail Pit, the pit design and geotechnical stability will be monitored using the same best practices currently applied at Meadowbank Mine. During the operational phase of the IVR Pit, the anticipated average annual volume of water to be managed from the pit will range between 85,000 m³/yr in Year 2 (2020) and 198,000 m³/yr by the end of operations Year 7 (2025) (Golder 2020a).

The IVR deposit is partly located within the footprints of Whale Tail Lake and Lakes A47 and A49. Dewatering of IVR Pit area is currently scheduled to begin in July 2020 and operation is planned to initiate in Year 3 (2021).

During operations, the contact water draining to the IVR Pit sector along with groundwater seepage from the pit will be managed to report to the IVR Attenuation Pond and from there to the O-WTP for treatment. All contact water will be monitored and treated as necessary before discharge during operation. See Section 4.5.8 for additional details on water management components.

4.5.3 Waste Rock and Overburden Storage Facilities

The WRSFs and overburden storage facilities to support the Project include the following:

- expansion of the Whale Tail WRSF to the southeast;
- a new IVR WRSF;
- expansion of the underground WRSF to the north (a temporary facility);
- two new temporary NPAG WRSFs (No. 2 & 3); and
- relocation of the overburden stockpile (temporary facility).

The ore stockpiles are described under Section 4.5.4 below.

The Project will generate approximately 167.8 Mt of waste rock and 11.3 Mt of overburden. Approximately 48.4 Mt of NPAG waste rock will be used for construction activities such as roads, pads, and water management facilities (i.e., dikes, berms, rip rap, etc.). In addition, a total of about 10.0 Mm³ will be used for the WRSFs thermal cover at closure. The remaining waste rock and overburden material from the Project will be hauled to the WRSFs or to the temporary overburden stockpile. Waste rock and overburden generated from the Whale Tail Pit will be stored in the expanded Whale Tail WRSF and the IVR WRSF. Waste rock and overburden generated from the IVR Pit is proposed to be permanently stored in the IVR WRSF. All lake sediment will be stored permanently in the WRSFs.



The temporary overburden stockpile will be located closer to the south edge of the Whale Tail Pit (see Figure 1.1-1) to support the Project. The temporary overburden stockpile will have a footprint of approximately 1.8 ha.

The underground WRSF (i.e., Waste Rock Exploration Pad) will be expanded to the north to accommodate additional storage from the Project. Waste rock from the underground workings will be used as backfill in the mine such that no waste rock will remain on surface after operations.

The original planned Whale Tail WRSF which will be located to the north-west of the Whale Tail Pit, will be expanded towards the south-east to support the Project. The IVR WRSF will be located east of the IVR Pit. The underground WRSF will remains at its current location; however, it will be expanded to the north. The WRSFs for the Project have been designed with Contact Water Collection Systems to capture and control seepage and runoff. The locations of the WRSFs and temporary overburden stockpile were selected considering environmental, social, economic, and technical aspects. The waste rock storage footprints and associated water management infrastructure for the Project have been sized for up to eight years of mining to allow for potential resource growth.

The Whale Tail WRSF will have one pile and will occupy an area of approximately 119 ha. The IVR WRSF will have one pile and will occupy an area of approximately 66 ha. The original planned Whale Tail WRSF was designed to be approximately 95 m high, with bench heights of 20 m and an overall slope of 23 degrees (2.5H:1V); an angle generally considered gentle and stable for such facility. Similar design parameters will be used for the Project WRSFs including the expanded Whale Tail WRSF. Agnico Eagle may increase overall height of the WRSFs in consideration of engineering optimization for increasing capacity.

The WRSFs are designed to reduce impacts on the environment and to consider both the physical and geochemical stability of the stored waste rock and overburden. The WRSFs are designed considering the placement of the waste and overburden in layers spread using a dozer to reduce the footprint and to limit dust generation.

The overburden will be removed first and placed into the WRSFs. As soon as waste rock material is available from the pits, the overburden (and lake sediments) will be surrounded with run of mine material to control the stability of the pile. Consistent with Meadowbank operations, a classification system will be used to identify and safely store NPAG, PAG, and ML rock. PAG mine rock will be stored at designated areas within the WRSFs for long-term chemical stability.

A summary of the geochemical properties of the overburden and waste rock including a summary of waste rock management including use of construction material is provided in the Waste Rock Management Plan (Agnico Eagle 2020b) and detailed geochemical properties are presented in Golder (2018c).

The mine landfill will be located within the Whale Tail WRSF (see Section 4.5.7 for landfill details).

A closure cover will be progressively placed over the WRSFs to limit acid generating reactions and to control the migration of contaminants. The closure cover for the Project will be 4.7 m thick based on cover thermal model results. The closure cover will be constructed with NPAG/NML waste rock and is proposed for all WRSFs. The intent of the cover is to contain the yearly active layer inside the thickness of the cover and to maintain a temperature below 0° Celsius for the underlying rock. In the unlikely scenario of insufficient NPAG/NML waste rock material available to complete the recommended cover thickness, the design would need to be reassessed with consideration for insertion of a layer of fine material in the WRSF to reduce the active layer thickness and to limit air convection processes.

By the time of permanent closure, it is expected that cover placement will have been completed over most of the sideslope areas of the WRSFs. Additional cover placement will be required on those parts of the upper side slopes where the cover has not yet been placed and on the top surface of the WRSFs. Thermistors will be installed in the WRSFs to monitor the rate of



freeze back and permafrost development in the facilities. The locations for the thermistors will be determined during the final detailed design stage. The measured temperature within the WRSFs will provide background information for the study of permafrost development within the facilities. Shallow thermistor strings will also be installed to verify that the active layer depth does not exceed the thickness of the cover layer.

4.5.4 Buildings and Equipment

The main supporting facilities for the original planned Whale Tail Pit development include:

- machinery and equipment for mining activities; and
- supporting infrastructure including: a communication tower, heli-pad, a power plant, a permanent camp (Main Camp), maintenance and on-site storage areas, a tank farm and three ore stockpiles (Ore Stockpiles No. 1 to 3).

The new or expanded main supporting facilities to support the Project expansion include:

- expansion of the Main Camp (additional wings);
- a larger maintenance shop;
- an additional above ground storage tank (500,000 L capacity);
- five additional storage locations (with a total capacity of 700,000 L);
- an additional intake in Mammoth Lake to support explosive mixing;
- expansion of Whale Tail Ore Stockpile No. 1;
- relocation and expansion of Whale Tail Ore Stockpile No. 2 and No. 3 including contact water collection system;
- a new IVR Ore Stockpile No. 4;
- a new stockpile for ore from underground; and
- two new CRF plants.

Machinery and Mobile Equipment

Agnico Eagle will use the machinery and mobile equipment already on site that is currently in use for the Meadowbank Mine and Whale Tail Pit operations, with the addition of specialized long-distance haul trucks as identified for the Project. Trucks and scoops will be required for the extraction of ore from underground mine workings. Information concerning vehicle types using the haul road is summarized in Table 4.5-1.

Table 4.5-1: Vehicle Information

Make	Model	Year	Weight Empty	Туре
Caterpillar	777F	2008	163,000 lbs.	Rock haul
Western Star	4800SB	2012	66,000 lbs.	Explosive truck
Blue Bird	VISION SL	2014	27,507 lbs.	Bus
Kenworth	T800	2013	40,000 lbs.	Fuel truck
Ford	F250	2013	10,000 lbs.	Pickup
Kenworth	C500B	2006	128,000 lbs.	Truck w/float
Western Star	6900XD	2015	188,100 lbs.	Road haul truck



Supporting Facilities

The communication tower occupies an area of approximately 6,400 m² with a height of 45.5 m.

The Power Plant is a diesel-fueled facility using reciprocating engines housed in the modular building with a floor area of 215 m². Two 1.8 MW/600 Volt (V) gensets have been relocated from the Vault Mine site to Whale Tail. An There will be an additional seven Volvo Penta diesel generators installed in the power plant to provide power for the mine site. The generators to be installed will be 500 kW units with a power factor of 85%. There will be three CAT 3516 diesel generators installed for underground mine. The generators will be 1,875 kW with 85% power factor.

Due to the remote location of the mine, the Project includes catered accommodation on-site for a total of up to 544 people, using both the existing exploration camp and additional 364 units (at the Main Camp, additional wings will be added). The Main Camp includes rooms, as well as a reception and security area, a kitchen and dining room, a laundry, recreational facilities, an administration building, and a first-aid clinic.

The camp complex is an insulated structural wood frame building resting on a structural steel frame floor on piles. The camp is located at the industrial site pad. The expanded main camp will have a total floor area of approximately 177,000 m².

Primary maintenance of mobile equipment for the Project will make use of existing infrastructure at Meadowbank Mine. For light maintenance, the industrial site includes one maintenance shop for mine equipment and one for haul trucks. A larger maintenance shop is proposed to support the Project expansion. Agnico Eagle may also include a wash bay, a machine shop, and a welding shop. The concrete foundation will be designed according to the type of bay (e.g., for a wash bay, drains in the foundation will be designed for used water with a sump for an oil separator).

The existing emulsion plant located near the Meadowbank Mine will be maintained with deliveries on an as need basis during Project operations. Agnico Eagle proposes the construction of a new emulsion plant near Mammoth Lake to support Project operations. The haul road will be used to truck explosives between Meadowbank Mine and the Project site, with a minimum amount of explosives to be stored at the Whale Tail site.

Agnico Eagle will install an additional intake in Mammoth Lake to support the Whale Tail emulsion plant operations. The use of water for explosives mixing is authorized under the water licence with source of Mammoth Lake. The intake will be constructed consistent with intake installed at Nemo Lake. Final design and construction drawings will be provided to the NWB for review 60 days prior to construction. The site will primarily use emulsion-based explosives during construction and operations to minimize the use of ammonium nitrate/fuel oil (ANFO). Presplit explosives will also be used to control the final pit walls, where required.

The explosives storage facilities will be safely located away from vulnerable facilities, as stipulated by the federal and territorial *Explosives Use Act* and *Regulations*. The minimum setback distances between the proposed explosives storage facilities and the other mine site facilities will be governed by the *Quantity-Distance Principles User's Manual*, as published by the Explosives Branch of Natural Resources Canada. Use of these setback distances will ensure that the location of these proposed facilities will meet all federal and territorial regulations regarding safe siting of such facilities. Agnico Eagle will confirm compliance with legislative requirements for siting explosive storage facilities should a decision be made to relocate the facility. Any potential storage site will be located within the local study areas assessed in the FEIS Addendum (Agnico Eagle 2018a).



The construction and operation of the Project site will require the use of fuel (P-50 Fuel Diesel ULSD-43). Fuel will be supplied by marine fuel tankers at an annual volume of 96.8 million L (95 million L of ULSD and 1.8 million of Jet A). The Bulk Fuel Storage Facility will be located east of the Main Camp adjacent to the mine operations haul road (see Figure 1.1-1).

The fuel storage capacity required for the Project is a total of 2.7 ML which will be stored in:

- one 1,500,000 L tank;
- one 500,000 L tank within the vicinity of the current Whale Tail Pit Fuel Farm; and
- 700,000 L storage capacity between five key storage locations.

The bulk fuel tank will be re-filled by a fuel truck on a regular basis throughout the year. The diesel tanks will be single-walled, constructed of welded steel, and designed, constructed, and located to meet the CCME guidelines for *Aboveground Storage Tank Systems Containing Petroleum and Allied Petroleum Products*. The fuel unloading facility will be located within a lined and bermed area sized to hold 110% of the volume of the largest tank. All other petroleum fuel and lubricant products will be delivered and stored in the original packing container from the manufacturer.

4.5.5 Mine Infrastructure

Ore from the Project will be segregated by grade. The high grade ore will be transported from the Amaruq site to the Meadowbank Mine for milling as part of the run of mine operation, while the low grade ore will be temporarily stockpiled in the ore pads until the end of the mining operations and then transported to the Meadowbank Mine for milling and processing.

Whale Tail Ore Stockpile No. 1 will be expanded, Whale Tail Ore Stockpile No. 2 and Whale Tail Ore Stockpile No. 3, will be relocated east of the IVR Pit and expanded to support the Project. The Project also includes a new IVR Ore Stockpile No. 4, to be located along the northwest side of the Whale Tail Pit, and one new stockpile for ore from the underground.

No ore will remain in the ore stockpiles by the end of operations.

The mining plan considers that higher grade ores will be processed first, and lower grade ores will be stockpiled and processed at the end of operations. During the last year of operations Year 7 (2025), only low-grade ore material stockpiled from the pits operations will be processed.

Therefore, no milling and processing infrastructure will be constructed at the Amaruq site. Other infrastructure is covered under other sections (e.g., internal roads are provided in Section 4.5.6, power plant is provided in Section 4.5.4, etc.)

4.5.6 Transportation Routes

Haul Road

In November 2015, Agnico Eagle received approval to construct an access road under the Type B Water Licence (2BE-MEA1318), to connect the Vault Pit (one of the Meadowbank Mine pits) to the Amaruq exploration camp site in support of exploration activities. Vault Pit is approximately 8 km northeast of Meadowbank Mine site. The haul road is about 64 km long with a top width of 9.5 m (the upgrade of the access road; referred to as 'the haul road', from 6.5 m width to 9.5 m width was completed in November 2018 to accommodate increased traffic rates and haul trucks). Agnico Eagle may upgrade the existing haul road from 9.5 m width to 15 m width to ensure safe passage of haul trucks.

Road surfacing for the proposed upgrade will be consistent with the current road conditions and will be constructed using waste rock, crushed rock aggregates from the quarry sites, or natural aggregate from borrow pits in esker material. These quarries/borrow pits will be expanded to obtain material for haul road expansion construction. Two new (currently

AGNICO EAGLE

unpermitted) borrow pits (Km 8 and Esker 2 (ABC)) will be needed for the expansion of the haul road. The Vault quarry/borrow pit will be expanded as part of the haul road upgrade.

Management, mitigation, and monitoring of borrow pits and quarry material will be implemented in accordance with the Whale Tail Pit Expansion Haul Road Management Plan (Agnico Eagle 2020c). As stipulated in Part B, Item 17, Agnico Eagle will review the Plans as required by changes in operation and/or technology and modify the Plans accordingly in the form of an addendum to be included in the Annual Report.

The bridges and culverts were designed at the exploration stage to accommodate potential for use of the exploration road as a haul road. The haul road has 3 bridges, 8 large open bottomed arch culverts and 28 corrugated metal-pipe round culverts to pass watercourse crossings. The bridges, open bottom arch culverts and round culverts allow for normal river and stream flow, and for fish migration at road water crossings. There are also many other localized drainage culverts to prevent erosion, reduce thaw susceptibility and washout of the road during freshet. The proposed haul road upgrade for the Project has been designed to allow for caribou crossing.

Agnico Eagle has also allowed for temporary haul road closures due to caribou migration or inclement weather by appropriately sizing ore storage stockpiles, both on-site at Whale Tail and at Meadowbank Mill.

Internal Access and Haul Roads

A network of roads (service roads and haul roads) on the Project site will be required to connect up and to access the various Project facilities. Project roads will be designed much like the Meadowbank road design as this design is suitable for the Arctic conditions.

4.5.7 Landfill and Other Waste Disposal Areas

Agnico Eagle proposes to upgrade the sewage treatment facilities for the Project to accommodate a maximum of 544 people on-site. Sewage wastewater will continue to be treated using the upgraded Sewage Treatment Plant.

Sewage will be collected from the camp and change-room facilities and pumped to the sewage treatment system. The treated sewage would then be pumped to the Whale Tail Attenuation Pond and then discharged with other site contact water for the first years of operation. Once the IVR Attenuation Pond is operational, treated sewage effluent will be discharged to the IVR Attenuation Pond and discharged with other site contact water.

The waste management philosophy on-site will be to reduce, reuse, or recycle material where practicable. Non-salvageable, non-degradable, non-hazardous, non-putrescible solid waste material generated during construction, operations, and closure will be disposed of in a solid waste landfill (as described in the Landfill and Waste Management Plan). The landfill will not receive any waste that will attract birds or wildlife and it will be maintained in such a manner that windblown litter will be minimal. Following the example of Meadowbank, the landfill will be located within the Whale Tail WRSF and it will have berms on the south and east sides to protect debris from the wind. The landfill will be covered with a minimum 2 m of NPAG waste rock at closure. The surface runoff from the landfill will be managed as part of the contact water system for the Whale Tail WRSF.

Agnico Eagle will install an incinerator and a composter on-site at Whale Tail for the Project. The composter will be at the same location as the incinerator; the proposed location is west of the Main Camp. The objective of the composter is to reduce the amount of waste incinerated (i.e., reduce fuel consumption – reduce GHG emissions). Further details are provided in the Incinerator and Composter Waste Management Plan (Agnico Eagle 2019b). Organic material will be diverted from the incinerator to the composter (except if and when there are problems with composter/maintenance). Combustible materials

AGNICO EAGLE

will be burned on site in the incinerator. Further details are provided in the Incinerator and Composter Waste Management Plan (Agnico Eagle 2019b).

The waste management philosophy for the Project is to actively work towards minimizing spills through suitable work procedures. When spills cannot be prevented and do occur, the goal will be to limit the spread of the spill, and then to deal with any contaminated material resulting from the spill. Hydrocarbon contaminated soils generated during the construction, operation, and closure phases will be adequately addressed. Agnico Eagle foresees the need to optimize project operations with construction and operation of an on-site landfarm facility to treat and manage potential hydrocarbon contaminated soils. The proposed location of the facility is provided in Figure 1.1-1. Refer to the Landfarm Design and Management Plan (Agnico Eagle 2019c) for specific details.

Materials contaminated with heavy hydrocarbons (not treatable in landfarm) (e.g., hydraulic fluid or grease) will be segregated, packaged and shipped south for treatment and/or disposal.

Hazardous wastes will be packaged for shipment off site to registered hazardous waste management facilities in the south. The accumulation of wastes will be avoided through an active waste management program. Hazardous waste will include the following:

- waste fuel: diesel fuel, oils and solvents, if not incinerated;
- · lubricants: greases and other lubricants used for equipment operation and maintenance; and
- antifreeze.

4.5.8 Water Management Facilities

The water management infrastructure for the original planned Whale Tail Pit development include (see Figure 1.1-1):

- four turbidity curtains;
- two contact water collection ponds (Whale Tail Attenuation Pond and Whale Tail WRSF Pond);
- two fresh water collection ponds (Whale Tail Lake (South Basin) and North-East Sector);
- three proposed water diversion channels (Whale Tail, East, and North, if deemed necessary);
- four water retention dikes (Whale Tail, Mammoth, Whale Tail WRSF, and North-East);
- two coffer/saddle dams;
- seven proposed culverts (Culverts 181, 182, 183, 184, 185, 186, and Mammoth Channel Culvert, if deemed necessary);
- a freshwater intake pump system at Nemo Lake;
- an Operation Water Treatment Plant (O-WTP);
- a Construction Water Treatment Plant;
- a Sewage Treatment Plant;
- pipeline and associated pump system;
- a potable water treatment plant; and
- a discharge diffuser located in Lake A16 (Mammoth Lake).

The new or expanded on-site water management infrastructure to support the Project expansion include the following (see Figure 1.1-1):

underground water management system;



- Contact Water Collection System for the new IVR Pit and expanded Whale Tail Pit;
- Contact Water Collection System for the new IVR WRSF, underground WRSF and expanded Whale Tail WRSF;
- expansion of the GSP-1;
- two new Groundwater Storage Ponds (GSP-2 and GSP-3);
- an additional freshwater intake in Mammoth Lake to support explosive mixing;
- two new water discharge diffusers into Whale Tail South Basin;
- a new alternate water discharge diffuser (adaptive management);
- three new water retention dikes (IVR-D-1, IVR D-2 and IVR D-3);
- a new Whale Tail Dike seepage pump station;
- a new IVR Diversion;
- a new IVR Attenuation Pond and associated pond pump station;
- new S-WTP (brackish) or low TDS treatment plant for brackish water; and
- new S-WTP (brine) or high TDS treatment plant for brine water.

The main objectives for water management are to reduce the flow of surface water runoff in the pits and to limit the impact on the receiving environment. In developing the water management plan, the following principles were followed:

- keep the different water types separated to the extent feasible;
- control and minimize contact water through diversion and containment;
- minimize freshwater consumption by recycling and reusing the contact and process water wherever feasible; and
- meet discharge criteria before any site contact water is released to the downstream environment.

The preferred site water management options were selected based on four aspects: society, environment, economy, and viability. The approach to develop the Whale Tail Pit consists on isolating the pit area with three dikes (Whale Tail Dike, Mammoth Dike, and Northeast Dike), and diverting Whale Tail Lake (South Basin) to Mammoth Lake. The expansion of the Whale Tail Pit does not change the concept for the dewatering of the Whale Tail Lake (North Basin).

The approach to develop the IVR deposit involves isolating the pit area by controlling surface runoff with the IVR Diversion and IVR D-1, IVR D-2, and IVR D-3 Dikes.

The Project site was divided into several management areas including contact water areas and non-contact water areas. Contact water will be collected in several ponds or sumps and pumped to attenuation ponds before being treated and discharged to Whale Tail Lake (South Basin) or alternative discharge location (adaptive management) until the end of operations. Non-contact water will be rerouted or discharged directly into the environment without treatment.

A brief summary of the Water Management Plan (Agnico Eagle 2020a) is provided below.

Non-Contact Water Management

Non-contact water is defined as surface water or runoff that is not physically or chemically affected by a mining project's development areas and/or activities. Non-contact surface water will be diverted and discharged directly into the environment without treatment.

The non-contact water sectors for the Project are (Golder 2019b):



- South Whale Tail Lake Sector: The water will flow through the South Whale Tail Diversion Channel and into Mammoth Lake.
- Northeast Sector (if required): Runoff from the Northeast Sector is diverted to Lake A16 (Mammoth Lake) from June 2019 to July 2020, prior to the initiation of the IVR Pit. The water will be diverted towards Mammoth Lake via the O-WTP until the initiation of the IVR Pit. Once the IVR Pit is initiated, the Northeast Sector is reduced to the catchment area upstream of the IVR Diversion and diverted to Lake C38 (Nemo Lake) until closure.
- East Sector (if required): To limit the flow of non-contact water into the Attenuation Pond, a diversion channel (East Channel) will collect and divert the flow of Lake A53 to Whale Tail Lake (South Basin) until IVR Attenuation Pond is initiated. Lake A53 will then become the IVR Attenuation Pond, no longer associated with non-contact water, and discussed in the next section. The East Channel will be decommissioned once the IVR Attenuation Pond is operational.

Contact Water Management

Contact water is defined as surface water or runoff that has been in contact with Project development areas and/or activities.

Contact water for the Project was categorized into the following twelve sectors (Golder 2019b):

- Quarry 1: Prior to mining activities, the natural area of Quarry 1 drains to Whale Tail Lake (North Basin). The Quarry 1 catchment is primarily used to manage contact water until Whale Tail Lake (North Basin) is dewatered and the Whale Tail Attenuation Pond becomes available. Contact water accumulated in Quarry 1 is discharged entirely to Lake A16 (Mammoth Lake) through the O-WTP. Quarry 1 subsequently becomes the Whale Tail Pit.
- Groundwater Storage Pond (GSP) Sector: A GSP system is designed to capture TDS (salt) affected waters. Up to three
 GSPs are planned to provide operational flexibility and adaptive management opportunity. GSP-1 will be used to
 store high salinity water from early mining operations through the permafrost. GSP-2 will be used to store low
 salinity water. A potential third pond GSP-3 is planned as a contingency.
- Underground Mine Sector: The Underground Mine Sector consists of the local catchment area of the underground
 mine which runs off through the mine ramp. This sector will be managed through the Underground Mine Stope and
 GSP-1 for high salinity water, and through GSP-2 for low salinity water. If necessary, excess water volumes may also
 be managed in GSP-3.
- Whale Tail Waste Rock Storage Facility Sector: Contact runoff from the Whale Tail WRSF and catchment area will be
 collected in the Whale Tail WRSF Contact Water Collection System and discharged to the Whale Tail Attenuation
 Pond. Once the IVR Attenuation Pond becomes operational in 2022, flows will discharge to the IVR Attenuation Pond
 until closure.
- North Sector: The North Sector consists of the northwest catchment area of Whale Tail Lake, just north of its natural
 lake outlet. It is intended to collect and convey contact water draining from the portion of the Whale Tail WRSF
 encroaching on the Whale Tail Lake (North Basin) watershed starting 2021, to the active attenuation pond (i.e.,
 either the Whale Tail Attenuation Pond or the IVR Attenuation Pond).
- Whale Tail Pit Sector: The Whale Tail Pit is located in the northern portion of current Whale Tail Lake, just north of the Whale Tail Attenuation Pond. Its operational runoff will be conveyed to the active attenuation pond (i.e., either the Whale Tail Attenuation Pond or the IVR Attenuation Pond).
- Whale Tail Lake (North Basin)/Whale Tail Attenuation Pond Sector: The Whale Tail Attenuation Pond Sector is located just south of the Whale Tail Pit. It is intended to manage all surface contact water until the IVR Attenuation Pond becomes operational in 2022. Collected water will be discharged to Lake A16 (Mammoth Lake) via the O-WTP during open water conditions. Prior to the pumping of underground water to surface in October 2020, contact water



from the Whale Tail Attenuation Pond will be pumped to GSP-1 during winter conditions to prevent overflow of the Whale Tail Attenuation Pond. After October 2020, this collected water will be discharged to Lake A16 (Mammoth Lake) via the S-WTP (brackish) during winter (i.e., October 2020 to April 2022). Once the IVR Attenuation Pond becomes operational, the Whale Tail Attenuation Pond will only manage contact water from its local contributing area until closure.

- IVR Pit Sector: The IVR Pit will be located just north of the Whale Tail Lake. The IVR Pit will be initiated in Q3 2020. Its operational runoff will be conveyed to the active attenuation pond (i.e., either the Whale Tail Attenuation Pond or the IVR Attenuation Pond).
- IVR Waste Rock Storage Facility Sector: The IVR WRSF will become operational once the IVR Pit is initiated. Runoff from the IVR WRSF will be captured by the IVR WRSF Contact Water Collection System prior to being pumped to the active attenuation pond (i.e., either the Whale Tail Attenuation Pond or the IVR Attenuation Pond).
- East Sector/IVR Attenuation Pond: The East Sector, inclusive of the Lake A53 catchment, is located east of Whale Tail Lake. The catchment will remain at baseline conditions until 2022, when it will become the IVR Attenuation Pond following fish out, construction of the IVR Attenuation Pond Dike, and dewatering of Lake A53. In 2018, its outlet drained naturally to Whale Tail Lake (North Basin), after which its flow will be diverted to Whale Tail Lake (South Basin) from 2019 to 2022. The IVR Attenuation Pond will be operational by freshet 2022. The IVR Attenuation Pond is intended to manage all contact water from 2022 to closure while discharging through the O-WTP during open water conditions.
- Whale Tail Lake (South Basin): Whale Tail Lake (South Basin) is located south of and adjacent to the proposed Whale Tail Dike. Whale Tail Lake (South Basin) was connected to Whale Tail Lake (North Basin) until the construction of the Whale Tail Dike in July 2018. Dewatering of Whale Tail Lake (North Basin) resulted in the flooding of Whale Tail Lake (South Basin) (to an elevation of 156 masl) and overflow into the Lake A16 (Mammoth Lake) watershed via an engineered channel during operations. From June 2021 to closure, Whale Tail Lake (South Basin) will receive effluent from the O-WTP. At the end of operations and into closure, the water level in the South Basin will be lowered permanently to 153.5 masl (i.e., 1 m above baseline level) by pumping the flooded volume into the Underground Mine and the IVR Pit.
- Industrial Camp Sector: Pads in the industrial sector are graded to redirect contact water towards the collection channel system. The contact water will continue to flow by gravity to the Whale Tail Attenuation Pond until the end of operations.
- Main Camp Sector: Water will drain from the camp sector pad and be directed toward the Whale Tail Attenuation Pond.

Freshwater Intake

Freshwater for the Whale Tail Camp will be sourced from Whale Tail Lake, Nemo Lake, and Mammoth Lake which will also support emulsion plant operations. This Mammoth Lake intake will be constructed consistent with the design of the existing intake installed at Nemo Lake.

Freshwater usage includes: potable use, fire suppression, dust suppression, drilling water (if contact water is not available), and water for the truck shop. The freshwater source was from the Whale Tail Lake during the first part of construction (i.e., Year 2018). The freshwater source for the camp use for the Project will be Lake C38 (Nemo Lake) from September 2018 to the end of operations and Whale Tail Lake (South Basin) alone at closure. Freshwater is required to flood Whale Tail Lake (North Basin) at closure and will be sourced from the Whale Tail Lake (South Basin), diverted contact water and natural inflows to Whale Tail Lake (North Basin). Agnico Eagle will endeavor to reduce the amount of freshwater required for the Project, where possible.

Freshwater will be sourced from each of the three source lakes through a freshwater intake and pump system. Freshwater use will switch from Whale Tail Lake (Lake A17) to Nemo Lake (Lake C38) for the periods mentioned above. The intakes (at Nemo Lake, South Whale Tail Lake, and Mammoth Lake) will consist of vertical filtration wells fitted with vertical turbine pumps that supply water on demand.

Freshwater will be pumped from the lakes through overland pipelines to insulated storage tanks located at the Main Camp for potable water treatment and located south of the camp for other freshwater uses. The freshwater pipelines will be high density polyethylene pipe, which will be insulated and heat traced.

The storage tank located at the Main Camp will provide both fire suppression water and freshwater storage prior to potable water treatment.

The design flow rate for the potable water for the Main Camp and accommodations (i.e., kitchen, laundry) for the Project will be 130 cubic metres per day (m³/day).

Between 33.6 m³/day and 252 m³/day will be required from Nemo Lake to meet the freshwater demands during construction and operations for camp use, truck shop, drilling water, makeup water for the underground workings, cement mixing and other miscellaneous uses. The Type A Water Licence provides a maximum quantity of water use from Nemo Lake not to exceed 209,544 m³/yr for domestic camp use, drilling, dust suppression, during construction and operations, or associate use. Therefore, the authorized volume from Nemo Lake should be adequate for the Project.

Approximately 12 m³/day will be required during closure for domestic use (consumption) and approximately 2,500 m³/yr. will be required from Mammoth Lake for explosives mixing.

The Type A Water Licence (2AM-WTP1830) provides for a maximum quantity of water use from all sources not to be exceed 700,859 m³ annually during construction and operation and a maximum of 14,855,606 m³ annually during closure.

Water Treatment Plants

A S-WTP (brackish) - or low TDS Treatment system - will be required to treat brackish water from underground inflows below the base of the permafrost. The S-WTP (brine) or high TDS Treatment system will be required to treat brine water from the GSP-1.

The Whale Tail Attenuation Pond will manage all surface contact water until the IVR Attenuation Pond becomes operational in 2021. The Whale Tail Attenuation Pond will then only manage contact water from its local contributing area until closure. Collected water will be mainly treated in the O-WTP prior discharge.

The IVR Attenuation Pond, once operational, is intended to manage contact water, and to discharge through the O-WTP.

Any water requiring treatment will be pumped to the water treatment plant(s) prior to discharge through the diffusers into Whale Tail Lake (South Basin) or other alternatives (adaptive management).

Effluent Diffusers

The Project included only one mine effluent discharge point, where discharge water was planned to be reintroduced to Mammoth Lake after final treatment (from the O-WTP) (Agnico Eagle 2016c); however, new diffusers are proposed at the Whale Tail Lake (South Basin) or other alternatives (adaptive management). The two discharge diffusers at Whale Tail Lake (South Basin) and other alternatives will be similar to the diffuser designed and authorized for Mammoth under the current Type A Water Licence.

50



Appendix A of the water balance report (Golder 2019b) presents the schematic diagrams of the water management strategy during the construction, operations, and closure phases for the Project. During the construction phase and the first two years of operation (Year 2018 to Year 2 [2020]), prior to the initiation of the Project, all contact water from the site will continue to be pumped or will continue to flow to the Whale Tail Attenuation Pond. During this period, the water stored in the Whale tail Attenuation Pond will be treated in the O-WTP and recycled to satisfy water demand for mining process and to minimize freshwater make-up requirements from Nemo Lake. Any excess water from the Whale Tail Attenuation Pond will be treated in the O-WTP prior to discharge to Mammoth Lake through the effluent diffuser during the open-water season. Dewatering flows from the underground mine will be stored on GSP-1 until the S-WTPs are commissioned. The shallow groundwater will be treated in the S-WTP (brackish) before discharging into Mammoth Lake.

In Year 2 (2020) and Year 4 (2021), all surface contact water from the site will be pumped or will flow to the Whale Tail Attenuation Pond. Water stored in the Whale Tail Attenuation Pond will be treated in the O-WTP and discharged to the Whale Tail Lake (South Basin) or alternative discharge location during open-water seasons. The exception is the winter of 2019/2020 when excess water from the attenuation Pond is pumped to GSP-1.

Once the IVR Attenuation Pond is operational and until the end of operations, all contact water from the site will be pumped or will flow to the IVR Attenuation Pond. The Whale Tail Attenuation Pond will only collect local runoff. Water stored in the IVR Attenuation Pond will be treated in the O-WTP and discharged to the Mammoth Lake, Whale Tail Lake (South Basin) or alternative discharge location (adaptive management).

Agnico Eagle may require an additional discharge point(s) for the Project. Agnico Eagle is committed to maintaining discharge criteria according to the Type A Water Licence 2AM-WTP1830. Conceptual design and modelling results for the Project for alternative discharge locations (adaptive management) at lakes D1 and D5 were provided in the FEIS Addendum submitted to the NIRB (Agnico Eagle 2018a).

Agnico Eagle has committed to ongoing baseline studies to complete additional sampling in 2020 (in addition to that completed in the summer of 2019) to include water quality and phytoplankton in D1 and D5 Lakes. Additionally, a Term and Condition (No. 67) was included in Project Certificate No. 008 Amendment 1 should a decision be made to discharge to lakes D1 or D5. The proposed Term and Condition is as follows:

Term and Condition No. 67 – Surface Water Hydrology and Surface Water Quality, Sediment Quality and Freshwater Aquatic Environment – Alternative Effluent Discharge Locations

Subject to the additional direction and requirements of the Nunavut Water Board (NWB), the Proponent shall:

- a) Conduct an evaluation of the potential aquatic effects to Lakes D1 and D5 and downstream that may result from the discharge of treated effluent. The evaluation will include:
 - Additional water quality and phytoplankton baseline data in Lakes D1 and D5
 - Updated water balance and water quality forecast
 - Updated near field and far field effluent discharge modelling
 - Updated Water Management Plan, Water Quality and Flow Monitoring Plan, and Core-Receiving Environment Monitoring Plan

b) Provide adequate rationale for the need to use the alternative discharge contingency, based on the thresholds established as per the Whale Tail Pit Expansion Project water management decision tree.



c) In the event that discharge to Lakes D1 and/or D5 is not approved to proceed by the NWB, the Proponent will develop alternative effluent management plans as part of the Water Management Plan.

The construction and decommissioning costs for the alternative discharge locations at lakes D1 and D5 are provided in Table 4.5-2.

Table 4.5-2: Lake D1 and Lake D5 Construction and Decommissioning Costs

	Lake D5	Lake D1
TASK 1 - Installation and Construction		
Supply, install pumping stations and piping systems		
Road construction	\$0	\$500,000
Pumping stations and piping	\$1,500,000	\$250,000
Installing pipeline:7 km x \$75K per km for D5	\$525,000	\$0
Installing pipeline: Lake D5 to Lake D1 is 3.5 km x S75K per km	\$0	\$262,500
Sub-Total	\$2,025,000	\$1,012,500
TASK 2 - Dismantling		
7 km of pipeline at \$340/50m section of pipeline	\$47,600	\$0
3.5 km of pipeline at \$340/50m section of pipeline	\$0	\$23,800
Scarify 3.5 km of road at \$4300 per km	\$0	\$15,050
2 pumping stations from D5 to Whale Tail open pit at \$10K per station	\$20,000	\$0
1 pumping station from D1 to D5 at \$10K per station	\$0	\$10,000
Sub-Total	\$67,600	\$48,850
TOTAL	\$2,092,600	\$1,061,350
GRAND TOTAL	\$2,092,600	\$3,153,950 ¹

Note 1 - it includes D5



5.0 SECTION 5 ● PERMANENT CLOSURE AND RECLAMATION

The pre-disturbance site conditions are summarized in Section 3.0. Figure 5.2-1 presents an aerial photo of the proposed mine site area taken in 2015. Pre-disturbance conditions are based on baseline data collection programs carried out since 2013. The expected areas of disturbance are shown on Figure 5.2-2.


The area that will be disturbed during construction and operations for the entire Project is approximately 635 ha (Figure 5.2-2). At closure it is expected that the residual disturbances derived from the Project will be minor (Figure 1.1-3).

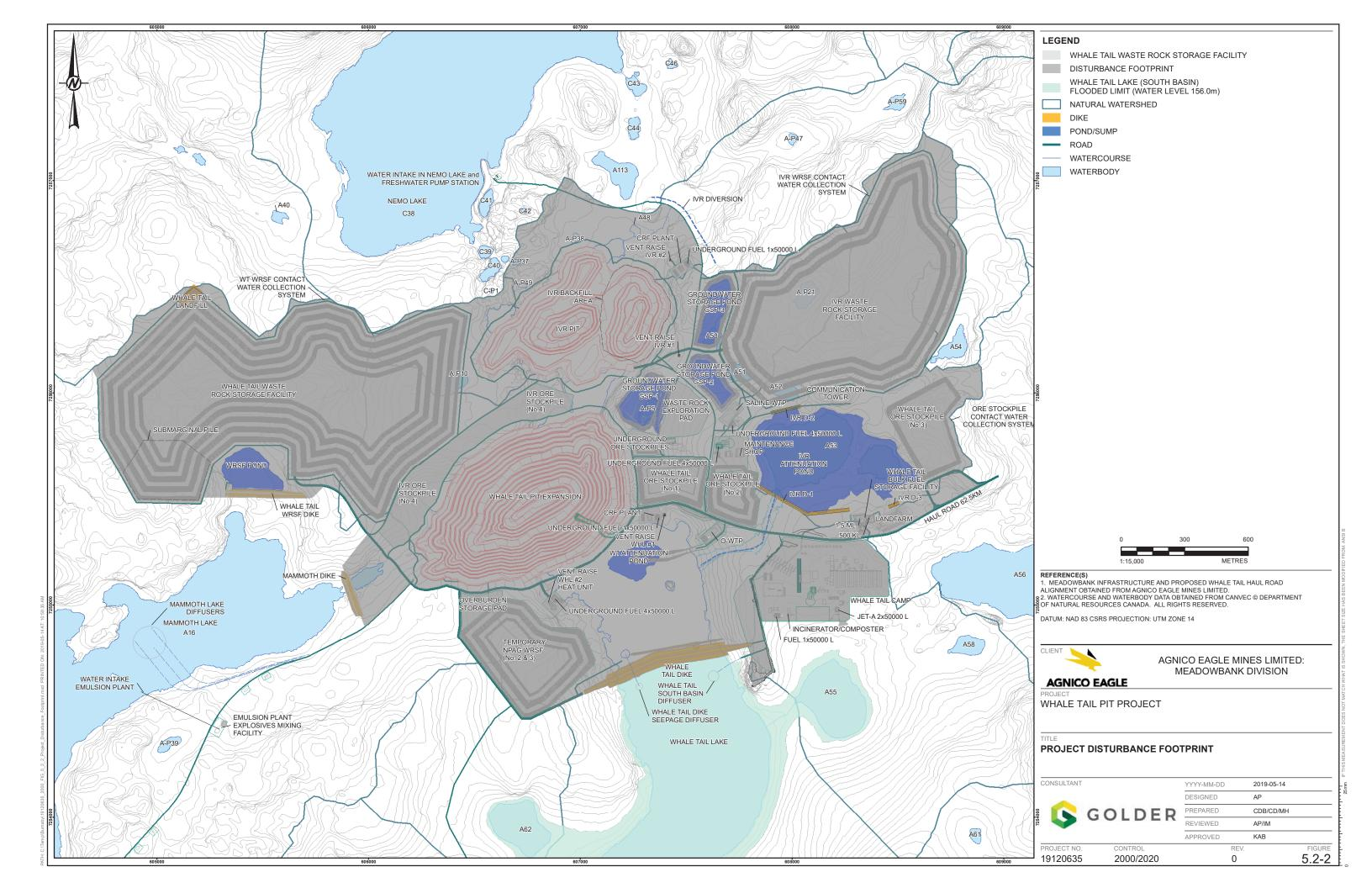
There will be three main stages of closure at the Project. Activities that take place during each stage are:

- Progressive Reclamation Stage (Operating Year 1 [2019] to Year 7 [2025]): during which reclamation of the WRSFs through cover placement will occur progressively during operation (Figure 1.1-1). Active care, maintenance, and monitoring will be required for the reclaimed areas of the WRSFs throughout this stage.
- Closure Stage (Year 8 [2026] to Year 24 [2042]): during which WRSF covers will be completed after completion of mine operations and processing of ore stockpiles, mining equipment will be removed, redundant infrastructure will be demolished and the flooding of the mined-out open pits and underground mine workings will occur (Figure 1.1-2) with a combination of natural runoff, seepage and contact water from the entire site, and water pumped from Whale Tail Lake (South Basin). The underground mine workings will be flooded in about 5 months (Year 8 [2026]). Flooding of the Whale Tail Lake (North Basin including the mined-out IVR Pit) to elevation 153.5 m (1 m above the original water level) is estimated to take approximately 16 years. Active care, maintenance, and monitoring will be required for the decommissioned and remaining facilities throughout this stage. Dikes will be decommissioned when water quality meets the regulatory closure objectives.
- Post-closure Stage: (Year 25 [2043] onwards), will commence in Year 24 (2042) after flooding of the pits is completed
 and water quality is acceptable for direct discharge to the environment. During this stage, continued monitoring and
 maintenance will be carried out at a reduced frequency, depending on the results of the monitoring and measures
 of success selected for closure (Figure 1.1-3).

The closure stage may be reduced dependent upon water quality results through operations and treatment levels and adaptive management measures implemented that may lead to improved water quality sooner than predicted during the closure stage, thereby allowing for the decommissioning of the dikes prior to Year 24 (2042). A reduction in timeline for the closure stage may also trigger reductions in monitoring, and financial assurances (i.e., security deposits) posted for the Project.

The closure measures for the above stages are described in detailed in the following sections.





5.1 Definition of Permanent Closure and Reclamation

Permanent closure is defined as the final closure of a mine site with no foreseeable intent by the existing proponent to return to either active exploration or mining. Permanent closure indicates that the proponent intends to have no further activity on the site aside from post-closure monitoring and potential contingency actions. Permanent closure does not, however, preclude the proponent or another party from pursuing opportunities at the existing site or in the area at a time beyond the foreseeable future (MVLWB/AANDC 2013).

5.2 Permanent Closure and Reclamation Requirements

This sub-section provides the permanent closure and reclamation requirements for each individual component of the Project. The components are categorized in sub-sections for clarity. The specified closure objectives may be revised with subsequent updates to the Closure and Reclamation Plan but are considered reasonable at this time to guide the advancement of closure planning. See the Water Management Plan (Agnico Eagle 2020a), and Mine Waste Rock Management Plan (Agnico Eagle 2020b), for additional details on the water management plan and water quality predictions, and the mine waste management plan.

See Figure 1.1-1 for Project component locations.

5.2.1 Underground Mine Workings

5.2.1.1 Project Component Description

The proposed Underground Mine workings are described in Section 4.5.1.

5.2.1.2 Pre-Disturbance, Existing, and Final Site Conditions

The pre-disturbance site conditions are summarized in Section 3.0. Figure 5.2-1 presents an aerial photo of the proposed mine site area taken in 2015. Pre-disturbance conditions are based on baseline data collection programs carried out since 2013.

The existing conditions at the underground mine workings area are not the same as the pre-disturbance conditions as underground exploration activities commenced in 2015. The existing underground mine workings facilities are described in detail in Section 4.5.1.

By the end of operations, the proposed underground operation below Whale Tail Pit will extend to 658 m below the lake water surface (i.e., to 505 m below sea level) and to 234 m below the lake water surface (i.e., to 83 m below sea level) for the underground operation below IVR Pit (FEIS Addendum Volume 6, Appendix 6-A; Agnico Eagle 2018a). Two new vent raises; IVR #1 and IVR#2 and a temporary main ventilation system, will be constructed to support the underground operations.

The ultimate mine development of the Project is shown on Figure 1.1-1. The expected areas of disturbance are shown on Figure 5.2-2.



5.2.1.3 Closure Objectives and Criteria

The closure objectives and closure criteria for the underground mine workings are listed in Table 5.2-1.

Table 5.2-1: Closure Objectives and Criteria - Underground Workings

Component	Closure Objectives	Closure Criteria	Actions/ Measurements
Air	N/A	N/A	N/A
Land	Eliminate access to underground mine workings and surface openings	The portal and the decline ramp will be backfilled to eliminate the access to the underground mine workings. The vent raises will be capped. CRF fill passes will be plugged	Physical inspection and monitoring
	Remove hazardous materials from the underground mine	Fuels, oils, chemicals, etc. will be removed for disposal by a licensed handler prior to flooding	Physical inspection and monitoring
Water	Eliminate access to underground mine workings and surface openings	The portal and the decline ramp will be backfilled to eliminate the access to the underground mine workings. The vent raises will be capped. CRF fill passes will be plugged	Physical inspection and monitoring
	Allow underground to flood.	Underground mine to flood with natural groundwater seepage, and a combination of natural runoff and contact water from the entire site (i.e. Groundwater ponds), and water pumped from Whale Tail Lake (South Basin).	Initial physical monitoring to check inflow, but no inspection once ventilation is turned off.
Wildlife	Eliminate access to underground mine workings and surface openings	The portal and the upper section of the decline ramp will be backfilled to eliminate the access to the underground mine workings. The vent raises will be capped. CRF fill passes will be plugged	Physical inspection and monitoring
Health and Safety	Eliminate access to underground mine workings and surface openings	The portal and the decline ramp will be backfilled to eliminate the access to the underground mine workings. The vent raises will be capped. CRF fill passes will be plugged	Physical inspection
	Ensure the stability of underground workings during operations	The underground will be designed and mined to be physically stable; selected stopes will be back-filled with CRF during mining as needed. At the end of mining a geotechnical assessment of crown pillar stability will be completed.	Meet appropriate design levels, physical inspection by a qualified engineer and monitoring
Community	Consider community land use expectations and traditional knowledge in the closure planning	Community engagement will continue to be implemented	Public engagement
	Consider transition plans	Community programs will be established to transition into closure	Physical inspection

5.2.1.4 Consideration of Closure Options and Selection of Closure Activities

Backfilling the portal and the upper portion of the decline ramp and capping of the vent raises are considered to be the only viable option for eliminating access to the underground mine workings.

5.2.1.5 Engineering Work Associated with Selected Closure Activity

Guidance on generic engineering work options or strategies for closure of underground mine workings is provided in MVLWB/AANDC (2013). The relevant engineering works associated with the permanent closure activities for the underground mine workings are discussed below:

- At the end of mining a geotechnical assessment of crown pillar stability will be completed.
- An inspection and inventory of all equipment, machinery and materials in all areas of the underground workings will be carried out to evaluate their subsequent removal and handling.
- The salvage value of equipment and machinery is expected to be limited due to the site location and high transport
 costs. Therefore, it has been assumed that all machinery and equipment have no salvage value and they will be left

AGNICO EAGLE

July 2020 57

in the underground workings. The equipment and infrastructure will be de-energized, cleaned, drained, inspected and remediated, as appropriate, to eliminate the risk of dissipation of contaminants due to potential leakages.

- Phase 1 and 2 Environmental Site Assessments (ESAs) will be carried out to identify underground areas where soils
 may be contaminated by hydrocarbons.
- Contaminated soils suitable for remediation will be excavated and hauled to the on-site landfarm for remediation.
- Waste materials will be managed on an ongoing basis during the operations stage and consequently, there will be
 relatively little accumulation of these materials on-site at closure. Any remaining waste materials, acceptable for
 landfilling will be disposed in the Whale Tail Landfill.
- Unused fuel will be used to support the reclamation activities. Waste oils and waste fuels will be burnt in the onsite incinerator.
- Any hazardous wastes, including: batteries, soils contaminated with heavy hydrocarbons and explosives, not suitable for remediation, will be removed for disposal by a licensed handler.
- The vent raises will be capped with reinforced concrete plugs to eliminate inadvertent access into the underground workings by people and animals.
- The areas around the capped vent raises and the backfilled decline ramp will be re-graded to suit the surrounding topography to the extent possible. It is anticipated that a succession of indigenous plant species will naturally revegetate the surface over time.
- The ventilation system at the exploration ramp and portal will be removed and placed in the underground workings.
- The portal, including the box cut leading to the portal, will be backfilled to eliminate access into the underground
 workings by people and animals. The opening will be filled with NPAG waste rock material for at least 20 m into the
 adit.
- The underground workings will be actively flooded with a combination of natural runoff and contact water from the GSPs and IVR Attenuation Pond, and water pumped from Whale Tail Lake (South Basin). Studies have indicated that flooding to elevation 152.5 masl will take approximately 5 months. Groundwater inflows will also passively contribute to the flooding. The pipeline and pump system used during the mine dewatering stage will be relocated to allow flooding.

Details on the contact water management system at closure are presented in Section 5.2.9.

5.2.1.6 Predicted Residual Effects

Permafrost

Based on the thermistor and modelling results, the underground operation at Whale Tail will extend through the permafrost into non-frozen ground. The underground operation at IVR will likely be contained within the permafrost zone.

Based on the permafrost assessment (FEIS Addendum, Volume 5; Agnico Eagle 2018a), mining will result in permanent alteration of permafrost within the mined-out areas. Permafrost degradation and retreat due to excavation of the mined-out areas coupled with the inflow of groundwater to the underground operations, will extend below the permafrost.

Upon closure, the underground infrastructure will be actively and naturally flooded, and the flooding will accelerate thawing of permafrost zones immediately adjacent to the mine workings. However, due to the limited footprint, flooding of the underground infrastructure is not expected to have a significant impact on the overall permafrost thawing process under the pit lake. Any degradation of permafrost in the ground surrounding the underground operations is unlikely to revert back to



the pre-excavation state as the underground shafts will be flooded naturally, and the presence of water is likely to increase permafrost degradation.

The post-closure impacts of sealed vent raises and backfilled portal and access ramp are expected to be negligible.

5.2.1.7 Uncertainties

Uncertainty was addressed in the assessment by being conservative in defining impacts, incorporating information from available and applicable literature, and using past experience in similar areas including the experience gained from the Meadowbank Mine.

There are no currently identified uncertainties associated with the closing of the surface openings to the underground or flooding the underground works. Water quality of the flooded mine is an uncertainty as the water rock interactions in the underground workings are difficult to define; however, it was assumed that the underground mine water will be fully mixed. It is likely that, due to the emptying of the GSPs into the underground workings as well as the projected groundwater inflows while flooding, that the flooded underground workings will be characterized by a higher salinity concentration. If this is the case, there is potential for the higher salinity water to settle near the base of the underground workings due to density, which would limit movement of this water towards the pit and result in better than expected near surface water quality.

Should Agnico Eagle consider reconnecting the GSPs to surface drainage, Agnico Eagle would characterize pond contents (including residual water and bed sediments), will update the water quality model, and update the closure option in the FCRP.

5.2.1.8 Closure and Post-Closure Monitoring, Maintenance, and Reporting

Guidance on monitoring and maintenance programs for closure and post-closure is provided in MVLWB/AANDC (2013). The overall post-closure monitoring and maintenance program for the Project are discussed in Section 9.0 along with the reporting requirements. The following presents the relevant post-closure monitoring and maintenance strategies for the underground facilities:

- Visual inspections of the reclaimed areas (especially at and around the sealed openings to surface).
- Check for surface expression (subsidence) of underground failure.
- Conduct geotechnical assessment of the risk within a zone on surface above any underground workings within 50 m
 of surface and mark this potential subsidence zone for future monitoring until the underground mine flooding is
 completed.
- Install and check thermistors where appropriate to monitor freeze-back in permafrost areas and to confirm that ground thermal regime returns to conditions predicted in design.
- Periodically backfill any areas of subsidence, should they occur.
- Monitor groundwater levels in the workings at start of closure period with reduced monitoring in the initial stages
 of post-closure.
- Instrumentation for groundwater levels will be placed in one or more vent raises as mining operation is completed.

5.2.1.9 Contingencies

There are no activities proposed as contingencies for the closure of the underground mine workings.



5.2.2 Open Pit Mine Workings

5.2.2.1 Project Component Description

The Open Pit workings are described in Section 4.5.2.

5.2.2.2 Pre-Disturbance, Existing, and Final Site Conditions

The pre-disturbance site conditions are summarized in Section 3.0. Figure 5.2-1 presents an aerial photo of the proposed mine site area taken in 2015. Pre-disturbance conditions are based on baseline data collection programs carried out since 2013.

The condition of waterbodies that will be impacted by the pits mining activities are presented in the Water Management Plan (Agnico Eagle 2020a). All mining components have been located to avoid or reduce impact on the local environment to the extent possible.

The existing conditions at the Whale Tail Pit are not the same as the pre-disturbance conditions as pre-stripping activities and other associated construction activities started in 2018. The existing conditions at the IVR Pit area are the same as the pre-disturbance conditions.

By the end of operations, the proposed Whale Tail Pit is planned to extend approximately 282 m below current water level of Whale Tail Lake (i.e., to -129 m below masl). The Whale Tail Pit at its ultimate configuration will extend across the northern edge of Whale Tail Lake and it will have a total footprint area of 62 ha. Within approximately 11 years, open talik is expected to form below the deepest portion of the Whale Tail Pit, and with time (approximately 50 years), the permafrost under the Whale Tail Lake will continue to thaw and the open talik that exists in the south part of Whale Tail Lake will have expanded to the north and include the area below the Whale Tail Pit Lake.

By the end of operations, the proposed IVR Pit is planned to extend approximately 107 m below current water level of Whale Tail Lake (153.5 m) and it will have an ultimate footprint area of approximately 43 ha. Following flooding and the formation of the IVR Pit lake, the permafrost is expected to melt and connect the IVR Pit lake to the sub-permafrost groundwater flow system (Golder 2019a). Modelling results confirmed that the IVR Pit lake would act as recharge boundary to the regional groundwater system once the permafrost layer beneath the lake melts (Golder 2019a). The IVR pit lake is predicted to be within permafrost during refilling and the permafrost below the pit lake to fully degrade over 1000 years.

The ultimate mine development of the Project is shown on Figure 1.1-1. The expected areas of disturbance are shown on Figure 5.2-2.

5.2.2.3 Closure Objectives and Criteria

The closure objectives and closure criteria for the pits mine workings are listed in Table 5.2-2.



Table 5.2-2: Closure Objectives and Criteria – Open Pits Workings

Component	Closure Objectives	Closure Criteria	Actions/ Measurements	
Air	Meet Nunavut Ambient Air Quality standards	Best management practices for controlling fugitive and exhaust emissions during active reclamation	Implement best practices. Routine air quality monitoring	
Land	Minimize the potential for inadvertent access by humans to slopes that are dangerous or unstable during the flooding stage	Maintain waste rock berm constructed during operations	Geotechnical inspection to assess stability of post-mining slopes and to provide setback distances where necessary	
Water	Control contaminated flow from the flooded area which includes the pits areas	Integrate a water management plan to control contaminated flow from the flooded area and have these waters meet site permit water quality objectives	Implement a system to collect and contain these waters, routine monitoring and sampling; water treatment if required	
	Outflow from the Whale Tail pit lake consistently meets water quality objectives	Following completion of flooding of the open pits, the flooded pit lake will meet water quality objectives and demonstrates steady state conditions to confirm the pit lake can be reconnected to the downstream receiving environment The pits must display seasonal water column profile conditions consistent with pit lake modelling predictions (i.e., dimictic circulation or spring and fall turnover)	Routine pit lake water quality monitoring will be undertaken during closure, and for three years into post closure. Monitoring will include physico-chemical water column profiling and water sample collection in the surface water and at depth in the pits. Collected data will be compared to modelling predictions and to closure water quality objectives Collected data will be used to calibrate and update the pit lake water quality model	
			In-situ or water treatment at the O-WTP, if required Sediment quality in the	
	Ensure IVR and Whale Tail attenuation ponds are closed out with no risk to the flooded pit lake or receiving	Sediment quality meets closure objectives to be defined in the FCRP	attenuation ponds will be characterized	
	environment		Determine appropriate management methods, if required	
	Control the rate of flooding	The dewatered Whale Tail Pit and IVR Pit will be actively flooded over a period of approximately 16 years to 153.5 m (1 m above the original water level)	Construction and operation of the active pit flooding system; routine monitoring and sampling	
Wildlife	Discourage access to pits during	Maintain waste rock berm constructed during operations. A plan will be developed to allow for reasonable exit should inadvertent access occur	Physical inspection; construction of rock barricades at pits access	
	flooding stage	Pits access ramps not used for flooding monitoring will be secured	ramps	
	Reduce the potential that water in the back-flooded area will affect wildlife health	Prior to breaching of the Mammoth Dike and the Whale Tail Dike, the water quality will be profiled. Until it is suitable for release, the most appropriate treatment method will be determined if necessary (e.g., in-situ treatment or through the O-WTP)	Routine monitoring and sampling; in-situ or water treatment at the O-WTP, if required	
Health and Safety	Allow emergency access and exit during flooding stage	A plan will be developed to allow for reasonable exit should inadvertent access occur	Physical inspection	



Component	Closure Objectives	Closure Criteria	Actions/ Measurements
	Reduce the potential for inadvertent access by humans to slopes that are dangerous or unstable during flooding stage	Maintain waste rock berm constructed during operations	Physical inspection by a qualified engineer
	Reduce the possibility that water quality in the restored Whale Tail Lake and downstream flows affect human health	The effluent water quality will be profiled. If it is not suitable for release, the most appropriate treatment method will be determined if necessary	Routine monitoring and sampling downstream
Community	Consider community land use expectations and traditional knowledge in the closure planning	Community engagement will continue to be implemented	Public engagement
	Consider transition plans	Community programs will be established to transition into closure	Physical inspection

O-WTP = operation water treatment plant

5.2.2.4 Consideration of Closure Options and Selection of Closure Activities

Closure activities for the pits were selected in consideration of the closure aspects listed below. This is considered the most appropriate closure plan based on the Meadowbank Mine experience.

Open Pit Perimeter - Wildlife Protection

The pits may be hazardous to wildlife species as wildlife may be injured by inadvertent access into the pit during the operations and flooding stage.

Environmental design features and mitigation, as well as current wildlife management practices used in other mining projects (Appendix C), will be implemented at the Project to limit wildlife injury and morbidity during the operations stage. As part of operations, a waste rock berm will be placed as part of the open pit periphery road on the side to the pits. Experience on other sites in the north has suggested that use of perimeter fences may not be appropriate because wolves can use fences to trap caribou and other prey.

Based on above, no additional closure activities have been included in this ICRP for the open pits perimeter; only monitoring of the existing berm will be carried out.

Once the water level has been restored in Whale Tail Lake to 153.5 m (1 m above the original lake level); the pits area will not represent a hazard to wildlife species as most of the pits area will be inundated.

Open Pit Stability

The pits slopes have been designed to be stable under operating conditions. At the end of mining, a geotechnical inspection will be carried out to evaluate the stability of the final pits slopes. If areas of marginal stability are identified, a setback distance will be established.

No additional closure activities (i.e., re-grading of slopes, erosion protection, re-vegetation, etc.) for the Whale Tail Pit have been included in this ICRP for the geotechnical and geochemical stability of the pit walls after closure as the pit will be flooded and most of the pit area will be inundated. Based on the water quality predictions, no additional rehabilitation is needed for the Whale Tail Pit exposed walls.

The water quality modelling has determined that, due to arsenic leaching from the lithologies in the IVR Pit high walls, rehabilitation of the exposed walls is needed to meet the water quality criteria. The exposed walls above the final water level

AGNICO EAGLE

(i.e., above 153.5 masl) will be mined at a flatter angle so that they can be covered with overburden after closure. Erosion protection will be placed over the cover.

Pits slopes below the final water will not present a hazard after closure. In areas where the wall may slightly exceed the final water level a waste rock berm will be constructed, including an appropriate setback depending on stability.

Flooding of the Open Pits

A detailed water management multiple account analysis (MAA) was completed for various options for Project water management (FEIS Volume 1; Agnico Eagle 2016c). From the options evaluated the Whale Tail Diversion Channel to reroute the water flow from Whale Tail Lake (South Basin) towards the northwest passage through the South Whale Tail Diversion Channel into Mammoth Lake watershed obtained the best score. This option was selected due to lower capital costs and lower operating costs during construction and because it was more likely to be socially accepted as it is a passive water diversion system.

Passive water management that provides this option will facilitate the closure and post-closure periods since the water accumulation from Whale Tail Lake (South Basin) will be used to re-flood the pits faster.

The water level of Whale Tail Lake (South Basin) will be raised from July 2020 to May 2026 and will discharge into Mammoth Lake through a southwest diversion channel during this period.

5.2.2.5 Engineering Work Associated with Selected Closure Activity

Guidance on engineering work options or strategies for the closure of open pits is provided in MVLWB/AANDC (2013). The relevant engineering works associated with the permanent closure activities for the open pits mine workings are discussed below.

Pit access ramps not used during the flooding stage will be secured by rock berm barricades during the closure stage, berms will be constructed around the perimeter of the pits at a given setback in accordance with applicable mine regulations and rock mechanics studies conducted for pit stability during the operations stage.

The Whale Tail Pit and the IVR Pit are designed to have stable slopes during the mine life. The pits design and geotechnical stability will be monitored using the same best practices currently applied at Meadowbank Mine.

Following completion of ore processing in 2026, site contact water including contact water in the underground mine watershed (GSP ponds) will be pumped into the underground mine; the remaining voids will be filled with Whale Tail Lake (South Basin) water. The dewatered Whale Tail Pit and IVR Pit area will be filled with a combination of natural runoff and contact water from the entire site (i.e., the Whale Tail and IVR WRSF Contact Water Collection Systems and the Whale Tail and IVR Attenuation ponds), and water pumped from Whale Tail Lake (South Basin). Contact water in the underground mine watershed (GSP ponds) will not be used for this purpose because of their anticipated higher salinity. This water will be used only to flood underground workings.

As part of the permitted Whale Tail Project Fisheries Offsetting, a sill will be constructed to increase the water level by 1 m to 153.5 masl and the Whale Tail Dike and Mammoth Dike will then be breached when the water quality monitoring results meet discharge criteria to allow water to naturally flow to the outside environment.



It is anticipated that the final volume of Whale Tail Lake (North Basin), up to 153.5 masl, will be approximately 72,000,000 m³ and it will be flooded over 16 years. The sources of this water will comprise an initial transfer of approximately 8,280,000 m³ from Whale Tail Lake (South Basin), and approximately 2,890,000 m³/year annually thereafter.

Pump sizing for flooding and a more accurate estimate for the duration of flooding will be established during the detailed design phase of the Project to optimize pumping costs and to reduce potential impacts to Mammoth Lake. Agnico Eagle will follow the DFO Water Withdrawal Protocol (DFO 2010) when withdrawing water from Whale Tail Lake (South Basin).

The walls of the open pits will have been exposed for a number of years during mine operational phase, and some weathering may have occurred. As the pits are re-flooded, the water will contact the weathered rocks, which may affect the water quality by increasing concentrations of dissolved metals. The water quality model results indicated that the dikes around the pit lake will need to remain in place until the pit lake water quality is demonstrated to meet receiving water quality criteria. The water quality modelling has determined that, due to arsenic leaching from the lithologies in the IVR Pit high walls, rehabilitation of the exposed walls is needed to meet the water quality criteria. The IVR exposed walls above the final water level will be mined at a flatter angle so that they can be covered with overburden after closure. Erosion protection will be placed over the cover. Water quality within the flooded pits and the Whale Tail Lake (North Basin) will be monitored during closure while the pits are re-flooding to verify the prediction of the water quality model.

Once the water in the re-flooded area is suitable for direct discharge to the environment, the pumping and pipelines systems will be removed. The Whale Tail Dike and Mammoth Dike will then be decommissioned, and the back-flooded area would then be maintained at a water level of 153.5 m and water from closed facilities will drain by gravity. The dikes will be breached at selected locations to a depth of approximately 3 m below average water level to account for ice formation and fish passage requirements. Excavated materials (rockfill) will be locally placed to extend shallower areas on the residual sides of the dike and breaches.

Further details on the contact water management system in closure is presented in Section 5.2.9.

5.2.2.6 Predicted Residual Effects

No discharges will occur to the downstream receiving environment during the re-flooding since all contact waters will be diverted to the Whale Tail Lake (North Basin) and IVR Pit.

The exposed Whale Tail Pit wall will be predominately comprised of south greywacke and south komatiite on the south wall, and north greywacke on the north wall, with lesser amounts of basalt, iron formation, central greywacke, and chert. The pits will be flooded at closure which will minimize sulphide mineral oxidation; thereby controlling the potential for acidic conditions to develop and also limiting arsenic release. The release of arsenic under submerged conditions from arsenic salts generated from exposure during mining is being evaluated as part of the water quality predictions (Golder 2019c). The north greywacke has a variable ARD potential and testing suggests that the delay to onset of ARD is likely to be much longer than the construction, operations and closure phases of the Project combined. However, if the north greywacke (or any other PAG/ML rock) were to be left exposed in the long-term on the highwall above the water level, a permanent control mechanism would be required.

The exposed IVR Pit wall will be predominately comprised of south komatiite and basalt with some north greywacke which has potential to release arsenic to runoff. The potential for arsenic release from the exposed pit walls was evaluated as part of the water quality predictions (Golder 2019c). Based on these predictions, a control mechanism will be implemented for



IVR Pit walls that will be exposed above the final water level. Specifically, these slopes will be mined at a flatter angle in order to allow cover placement after closure. Erosion protection will be placed over the cover.

The effects to the receiving water quality have been evaluated through water quality modelling for the Project and presented in the FEIS Addendum Volume 6, Appendix 6-H (Agnico Eagle 2018a). Given the relatively small volume and small catchment of the first three receiving Lakes (Mammoth Lake, Lake A15, and Lake A12), the water quality in these lakes averaged over the closure period is predicted improve after operations.

Once the dikes are decommissioned and the water flow is reconnected between the south and north basin, predicted concentrations of major ions, nutrients (except phosphorus), and metals in Mammoth Lake, and downstream environments, for post-closure are predicted to be lower than aquatic life guidelines.

Permanent alteration of permafrost around the mined area is expected as the net effect of the following: (1) temporary permafrost aggradation due to excavation of the open pits; (2) potential groundwater inflows to the Whale Tail Open Pit during operations when its depth extends below the base of permafrost; and (3) degradation of permafrost and enlargement of the talik below the pits due to flooding of pits.

Modelling of the thermal conditions of the Whale Tail Pit lake during flooding and into post-closure by Golder (2018a) suggests the warm pit lake temperature will impact the permafrost under the pit, and talik zones will start to occur around the pit wall and floor. Within approximately 11 years, open talik is expected to form below the deepest portion of the pit, and with time (approximately 50 years), the permafrost under the Whale Tail pit lake will continue to thaw and the open talik that exists in the south part of Whale Tail Lake will have expanded to the north and include the area below the Whale Tail Pit Lake. The IVR Pit is in an area of regional permafrost and therefore degradation of the permafrost will occur over a longer time period; thermal modelling suggests that it will take approximately 1000 years for the regional permafrost to fully melt below the IVR pit lake.

5.2.2.7 Uncertainties

Uncertainty was addressed in the assessment by being conservative in defining impacts, incorporating information from available and applicable literature, and using past experience in similar areas including the experience gained from the Meadowbank Mine. The following uncertainties were identified during closure planning for the open pits.

Water Quality

Arsenic release from exposed Whale Tail and IVR Pit walls is a source of uncertainty in the prediction of the long-term water quality of the flooded pit lake and Whale Tail Lake (North Basin).

The source of the uncertainty lies in the occurrence of arsenic in the wall rock in waste rock and its leachability, particularly with respect to the IVR Pit, which has shown through geochemical testing to leach higher amounts of arsenic than similar lithologies in Whale Tail Pit. There is also uncertainty in the hydrogeochemical and hydrological conditions that will occur in the waste stockpiles and pit walls, and in the hydrological conditions in the Pit Lake and Whale Tail Lake, neither of which have been studied in detail.

Operational water quality modelling will be completed to assess water quality predictions.

Agnico Eagle commits to identifying water quality objectives for the pit waters and thresholds for implementing treatment within the FCRP prior to the end of operations (i.e., 2026) to include:



- Characterizing pit lake water quality and limnological conditions (in profile) during and following the conclusion of flooding.
- Demonstrate that water quality in the flooded pits is stable and consistently meets water quality objectives prior to reconnecting the flooded pit lake to surface waters. Water quality monitoring conducted during and following pit flooding will be used to assess seasonal changes and water quality trends. Comparing actual site monitoring data to existing water quality predictions will demonstrate that there is no risk to aquatic life in reconnecting the flooded pits to the receiving environment.

5.2.2.8 Closure and Post-Closure Monitoring, Maintenance, and Reporting

Guidance on monitoring and maintenance programs for closure and post-closure is provided in MVLWB/AANDC (2013). The overall post-closure monitoring and maintenance program for the Project are discussed in Section 9.0 along with the reporting requirements. The following presents the relevant post-closure monitoring and maintenance strategies for the flooded area:

- visual inspections of the reclaimed areas;
- sample surface water and profiles of the flooded area; and
- inspect fish habitat in flooded area.

Further details on the contact water management system at closure is presented in Section 5.2.9.

5.2.2.9 Contingencies

The need for contingency measures in water quality control will be determined based on water quality monitoring during operations and closure before the pits are fully flooded and before Whale Tail Dike and the Mammoth Dike are decommissioned. During operations, the quality of contact water in the pits and groundwater seepage reporting from the walls of the pits and into the pit sumps will be sampled and the models will be rerun to evaluate closure conditions and need for adaptive management of flows or infrastructure closure requirement. During flooding, the surface water and profiles of the flooded area will be sampled. If the results of water quality monitoring indicate that water in the flooded area is not suitable for direct discharge, in-situ treatment would be considered.

5.2.3 Waste Rock and Overburden Storage Facilities

5.2.3.1 Project Component Description

The proposed WRSFs and temporary overburden storage facilities are described in Section 4.5.3.

5.2.3.2 Pre-Disturbance, Existing, and Final Site Conditions

The pre-disturbance site conditions are summarized in Section 3.0. Figure 5.2-1 presents an aerial photo of the proposed mine site area taken in 2015. Pre-disturbance conditions are based on baseline data collection programs carried out since 2013.

The waterbodies that will be impacted by the WRSFs and temporary overburden storage facilities are presented in the Water Management Plan (Agnico Eagle 2020a). All mining components have been located to avoid or reduce the impact on the local environment to the extent possible.

Construction activities were initiated in 2018 at the Whale Tail WRSF area. At the end of operations, the proposed Whale Tail WRSF will occupy an area of approximately 119 ha and will have a maximum height of approximately 95 m.



The existing conditions at the IVR WRSF area are the same as the pre-disturbance conditions. At the end of operations, the IVR WRSF will occupy an area of approximately 66 ha and will have a maximum height of approximately 60 m.

The existing Underground WRSF will be expanded to the north to accommodate additional storage from the underground operations. By the end of operations, all of the waste rock stored in the Underground WRSF will be returned underground for use as backfill, with no underground waste rock remaining on surface at the end of mine life.

Construction activities were initiated in 2018 at the permitted temporary NPAG WRSF area. The existing conditions at the proposed NPAG WRSFs areas are the same as the pre-disturbance conditions. It is expected that the material stored in the temporary NPAG WRSFs will be used for various reclamation activities at closure.

The existing conditions at the proposed temporary overburden stockpile area are the same as the pre-disturbance conditions. At the end of operations, it is expected that the material from the temporary overburden storage stockpile will have been used for different purposes during the construction and operation stages.

The ultimate mine development of the Project is shown on Figure 1.1-1. The expected areas of disturbance are shown on Figure 5.2-2.

5.2.3.3 Closure Objectives and Criteria

The closure objectives and closure criteria for the WRSFs are listed in Table 5.2-3.

Table 5.2-3: Closure Objectives and Criteria – Waste Rock Storage Facility

Component	Closure Objectives	Closure Criteria	Actions/ Measurements			
Air	Meet Nunavut Ambient Air Quality standards	Best management practices for controlling fugitive and exhaust emissions during active reclamation.	Implement best management practices. Routine air quality monitoring			
Land	Confirm the WRSFs slopes and top are stable	The Whale Tail WRSF and IVR WRSF will be designed for closure and will account for seismic and permafrost conditions	Physical inspection by a qualified engineer, and monitoring			
	Confirm runoff and seepage is collected	The runoff and seepage from the Whale Tail WRSF and IVR WRSF will continue to be collected by the WRSF collection systems and redirected to Whale Tail Lake North Basin during active closure (flooding). Water will be monitored during the 16 years of flooding until results demonstrate that water quality conditions from the WRSFs are acceptable for direct discharge	Physical inspection. Routine monitoring and sampling Treatment if required			
Water	Reduce water quality impacts	A thermal cover to limit acid rock drainage and migration of contaminants	Place thermal cover of NPAG/NML rock on the Whale Tail and IVR WRSF surface during progressive reclamation and at closure. Install thermistors to verify the predicted performance of the cover			
	Confirm contact water from the WRSFs comply with water licence	A thermal cover to limit acid rock drainage and migration of contaminants	Routine monitoring and sampling of contact water to comply with the water licence			



Component	Closure Objectives	Closure Criteria	Actions/ Measurements
	Ensure the WRSFs surfaces are safe for wildlife	WRSFs at post-closure will not compromise wildlife safety as the WRSFs will be covered with NPAG/ML rock and graded	Physical inspection
Wildlife Health and	Minimize the possibility that water from the WRSFs will affect wildlife health	The runoff and seepage from the Whale Tail WRSF and IVR WRSF will continue to be collected by the WRSF collection systems and redirected to Whale Tail Lake North Basin during active closure (flooding). Water will be monitored during the 16 years of flooding until results demonstrate that water quality conditions from the WRSFs are acceptable for direct discharge to the environment.	Routine monitoring and sampling
Health and Safety	Ensure the WRSFs are safe for monitoring and physical inspections	WRSFs at post-closure will not compromise people's health	Routine monitoring and physical inspection
Community	Consider community land use expectations and traditional knowledge in the closure planning	Community engagement will continue to be implemented	Public engagement
	Consider transition plans	Community programs will be established to transition into closure	Physical inspection

WRSF = waste rock storage facility

5.2.3.4 Consideration of Closure Options and Selection of Closure Activities

Construction / development of WRSFs with long-term stable slopes and placing the cover in a progressive manner is considered the most appropriate closure plan based on Meadowbank experience.

No other options for the WRSFs closure have been considered.

5.2.3.5 Engineering Work Associated with Selected Closure Activity

Much of the closure and reclamation of the WRSFs will take place progressively during operations with the placement of the cover over the WRSFs slopes. The remaining closure and remediation requirements of the WRSFs will be completed after operations cease. Details of the closure activities are provided in the following subsections. The engineering works associated with the progressive closure activities for the WRSFs are described in Section 6.2.3. Figure 1.1-1 shows the expected advance of WRSFs progressive reclamation by the end of the mine life.

Guidance on engineering work options or strategies for closure of WRSF is provided in MVLWB/AANDC (2013). The relevant engineering works associated with the permanent closure activities for the WRSFs are discussed below.

The WRSFs will be designed for long-term stability. Thus, no additional re-grading of the side slopes will be required at closure to enhance stability. It will be necessary to contour the top surface to ensure positive drainage and to prevent ponding.

A thermal cover will be progressively placed on the surface of the WRSFs as discussed in Section 4.5.3. Based on the cover thermal model results, the Whale Tail WRSF and the IVR WRSF will be covered with a 4.7 m thick closure cover which will be constructed with NPAG/NML waste rock. The intent of the cover is to contain the yearly active layer inside the thickness of the cover and to maintain a temperature below 0° Celsius for the underlying rock. The objective of the cover is the control of acid generating reactions and of migration of contaminants. The segregation of the PAG/NPAG and ML/Non-ML waste rock will occur during the operation of the mine. The covering of the top of the WRSFs will be mostly completed progressively during operations using rock hauled directly from the open pits or from a storage of NPAG (and non-ML to the extent possible)

AGNICO EAGLE

waste rock which will have been previously classified as NPAG and NML according to the guidance of the ARD/ML Sampling and Testing Plan.

Cover design will be revised during the detailed design phase of the Project and will be finalized during the operation phase of the Project based on the performance of the cover placed as progressive reclamation. It will also consider operational experience at other northern mine sites including the Meadowbank Mine, and available design guidelines including MEND Report 1.61.5c – Cold Regions Cover System Design Technical Guidance Document (MEND 2012). Thermistors will be installed to verify the predicted performance of the cover.

The contact water management system for the WRSFs will be maintained during the closure period. The water collected from the WRSFs will be monitored until water quality monitoring demonstrates that water flowing from this facility is acceptable for direct release to the environment. Agnico Eagle has confirmed in an extensive monitoring program as part of the final design of the Whale Tail WRSF and IVR WRSF waste rock thermal cover which was accepted by the NWB in December 2019 (Agnico Eagle 2019d). The proposed monitoring program will be updated as needed during operations, closure, and post-closure stages.

Once water quality is acceptable for direct release based on criteria established through the water licensing process, the WRSF contact water management systems will be decommissioned (see Section 5.2.9 for decommissioning details).

All temporary stockpiles areas will be re-graded to suit the surrounding topography to the extent possible. It is anticipated that a succession of native community will naturally re-vegetate the areas over time.

5.2.3.6 Predicted Residual Effects

The following residual effects are predicted at the WRSFs after reclamation:

- The Whale Tail WRSF and the IVR WRSF will both remain as permanent features on the landscape. The vegetation
 communities which formerly occupied the areas will be permanently lost but it is expected that some of the native
 plant community will re-vegetate the WRSFs' cover surfaces over time.
- No significant adverse impact on the continued opportunity for traditional and non-traditional use of wildlife in the region is anticipated with the closure of the WRSFs or temporary overburden stockpiles.
- Runoff from the Whale Tail WRSF and the IVR WRSF and discharge from Whale Tail Lake (North Basin) will enter and
 mix into Mammoth Lake. Concentrations outside the mixing zone of the WRSFs contact water plume are predicted
 to meet receiving water quality criteria.

5.2.3.7 Uncertainties

The following uncertainties have been identified during closure planning of the WRSFs:

WRSFs Cover

The cover of waste rock is assumed to effectively host the active thaw depth in perpetuity over the entire WRSFs. Experience at Meadowbank Mine suggest there is likely to be very little water reporting to the base of the WRSFs during operations.

Water quality monitoring will be carried out during the operations stage to confirm the predictions.

Permafrost Development

The thermal conditions within the WRSFs will stabilize in time. The Thermal profile at closure will depend on the actual waste placement plan and schedule, initial waste temperatures when placed, and thermal conditions of the original ground before



the waste materials are placed. For this reason, thermistors will be installed in the WRSFs to monitor the rate of freeze back and the progress of permafrost development in the facilities during the operations stage. In addition, shallow thermistor strings will be installed in the cover as it is progressively placed to verify the cover performance, (i.e. that the active zone thickness is less than the design cover thickness).

The locations for the thermistors will be determined during the final detailed design stage. Temperature readings will be taken according to the Water Licence to track permafrost development within the WRSFs during operations and closure. The monitoring schedule will be reviewed and modified annually, as required, to reflect changes in operations and/or technology. The measured temperature within the WRSFs will provide background information for the study of permafrost development within the facilities.

Re-vegetation Considerations

The WRSFs will be allowed to naturally re-vegetate.

5.2.3.8 Closure and Post-Closure Monitoring, Maintenance, and Reporting

The overall post-closure monitoring and maintenance program for the Project are discussed in Section 9.0 along with the reporting requirements. The following presents the relevant post-closure monitoring and maintenance strategies for the WRSFs (guidance on generic monitoring and maintenance programs for closure and post-closure is provided in MVLWB/AANDC [2013]):

- periodic inspections will be performed by a geotechnical engineer to visually assess stability and performance of the WRSFs:
- ground conditions in the WRSFs will be monitored to confirm permafrost conditions are being established as predicted;
- thermistor data will be monitored to determine thermal conditions within the WRSFs to confirm predicted
 permafrost aggradation/encapsulation and to verify that the thickness of the active zone is less than the design
 thickness of the cover;
- water quality from controlled discharge points around the WRSFs will be monitored to confirm that drainage is performing as predicted and is not adversely affecting the environment; and
- any seepage areas from the toe of the WRSFs will be identified and monitored.

Further details on the contact water management system in closure are presented in Section 5.2.9.

5.2.3.9 Contingencies

The Adaptive Management Plan for closure will be updated to revisit contingencies to address the possibility that the WRSF cover(s) does not perform as expected. This will occur as part of the FCRP as mentioned in the ICRP, Section 9.0.

5.2.4 Tailings Storage Facility

Tailings from the Project will report to Meadowbank Tailings Storage Facility (TSF). All tailings produced by Meadowbank Mine will be deposited in accordance with the approved Mine Waste Rock and Tailings Management Plan. Closure of the TSF is covered under the Meadowbank Mine ICRP.



5.2.5 Buildings and Equipment

5.2.5.1 Project Component Description

The proposed buildings and equipment are described in Section 4.5.4.

5.2.5.2 Pre-Disturbance, Existing, and Final Site Conditions

The pre-disturbance site conditions are summarized in Section 3.0. Figure 5.2-1 presents an aerial photo of the proposed mine site area taken in 2015. Pre-disturbance conditions are based on baseline data collection programs carried out since 2013.

The existing conditions at the buildings area are not the same as the pre-disturbance conditions as construction of buildings and installation of equipment for the Project was initiated in 2018.

The ultimate mine development of the Project is shown on Figure 1.1-1. The expected areas of disturbance are shown on Figure 5.2-2.

The expected area of disturbance associated with the proposed on-site and off-site Project facilities including the mine infrastructure described in Section 5.2.6 is approximately 635 ha.

5.2.5.3 Closure Objectives and Criteria

The closure objectives and closure criteria for the buildings and equipment are listed in Table 5.2-4.

Table 5.2-4: Closure Objectives and Criteria – Buildings and Equipment

Component	Closure Objectives	Closure Criteria	Actions/ Measurements
A:	Meet Nunavut Ambient Air Quality standards	Best management practices for controlling fugitive and exhaust emissions during active reclamation	Implement best practices. Routine air quality monitoring
Air	Meet Nunavut Ambient Air Quality standards emissions during active reclamation Control dust generation from demolition and active reclamation activities Maintain required site infrastructure during active reclamation Clean up and remove machinery, materials and equipment will be removed salvage where economic to do so Metals will be separated and shipped off-site as scrap economical to do so or disposed on-site in designated non-hazardous materials Remove all hazardous wastes Remove all fuels, chemicals and industrial wastes Remove surface infrastructure Remove surface infrastructure Any above-ground infrastructure will be offered to the louit Association (the land owner) at closure for poter	Best management practices to control dust	Implement controls and routine air quality monitoring
	infrastructure during active	Reduce the use of facilities after closure to promote early decommissioning	Physical inspection
	*	Machinery, materials and equipment will be removed off-site for salvage where economic to do so	Physical inspection
Air -		Metals will be separated and shipped off-site as scrap if economical to do so or disposed on-site in designated areas for non-hazardous materials	Physical inspection
	· · · · · · · · · · · · · · · · · · ·		Physical inspection
	•	During or prior to closure, site inventory of all these products will be updated	Physical inspection
		Any unused petroleum products or chemicals will be sold, returned to suppliers or disposed by a licensed handler. Excess fuel or oil will be burned in the on-site incinerator	
	Remove surface infrastructure	Any above-ground infrastructure will be offered to the Kivalliq Inuit Association (the land owner) at closure for potential re-use elsewhere; otherwise, it will be dismantled and demobilized from site or disposed in the landfill	Physical inspection

ACNICO EAGLE

July 2020 71

Component	Closure Objectives	Closure Criteria	Actions/ Measurements
		Remaining concrete foundations and slabs will be punctured and left in place and then covered with soil and the area will be regraded to promote natural drainage	
	Remove contaminated soils	An assessment will be carried out to identify areas where soils may be contaminated by hydrocarbons	Physical inspection
		A more detailed investigations will be carried out of the potential soil contaminated areas (i.e., Phase 1 and 2 ESA investigations) to determine the extent of the contamination	Environmental Site Assessment
		Selected hydrocarbon contaminated soils will be excavated and hauled to the on-site landfarm for remediation	Physical inspection
Water	Ensure runoff is channeled through the watershed	Surfaces will be re-graded to promote natural drainage	Physical inspection and monitoring
Wildlife	Ensure the remaining surface areas are safe for wildlife use and access	Remaining areas will be scarified and remaining concrete foundations and slabs will be punctured and left in place and then covered with soil	Physical inspection
Health and Safety	Ensure reclaimed areas support continuation of human land use activities	Human land use of the reclaimed area at post-closure will not compromise people's health	Routine monitoring and physical inspection
Community	Consider community land use expectations and traditional knowledge in the closure planning	Community engagement will continue to be implemented	Public engagement
·	Consider transition plans	Community programs will be established to transition into closure	Physical inspection

5.2.5.4 Consideration of Closure Options and Selection of Closure Activities

If not properly reclaimed, wildlife maybe injured by entering reclaimed areas with depressions if subsidence occurs. Environmental design features and mitigation, as well as current wildlife management practices used in other mining projects will be implemented at the Project to limit wildlife injury such as re-contouring reclaimed areas to reduce hazards to wildlife. Buildings not required for post-closure activities will be dismantled and disposed in the landfill. Redundant equipment will be demobilized from the site if economic to do so or disposed in the landfill.

This is considered the most appropriate closure plan based on the Meadowbank Mine experience; no other closure options were considered.

5.2.5.5 Engineering Work Associated with Selected Closure Activity

Guidance on engineering options or strategies for closure of buildings and general infrastructure is provided in MVLWB/AANDC (2013). The relevant engineering works associated with the permanent closure activities for the supporting building and equipment removal are discussed below.

- Equipment used for closure activities (e.g., trucks, backhoes, etc.) will be removed from the Project site once they
 are no longer required. Most of the mobile equipment will be removed once the closure stage is complete. A small
 subset of equipment will be retained on-site to support any maintenance requirements during the post-closure
 stage.
- Phase 1 and 2 ESAs will be carried out to identify areas where soils may be contaminated by hydrocarbons; contaminated soils will be excavated and hauled to the on-site landfarm for remediation.
- Salvageable buildings and surface structures will be dismantled and demobilized from the site. The buildings will be offered to the KivlA (the land owner) at closure for potential re-use elsewhere.

AGNICO EAGLE

July 2020 72

- Non-salvageable buildings and structures will be dismantled, or demolished, and inert non-hazardous materials will be disposed in the landfill area in the Whale Tail WRSF.
- Hazardous wastes will be removed for disposal by a licensed handler.
- Any above grade concrete structures will be demolished, and the rubble will be disposed of in the Whale Tail WRSF landfill. Any slabs on grade will be punctured and then left in place and covered with soil or non-potentially acid generating/non-metal leaching waste rock. Any subgrade foundations will be left in place.
- All disturbed site areas will be re-graded to suit the surrounding topography. In areas where the original ground surface was lowered for site grading or structural requirements, the slopes will be stabilized and contoured. Cover materials may be required for erosion and dust control. It is anticipated that a succession of indigenous plant species will naturally re-vegetate the surface over time.
- Fuel not required during the closure and reclamation activities will be sold, returned to suppliers, or burned in the on-site incinerator.
- Empty fuel tanks will be cleaned and certified, then they will be cut into strips and the steel sold as scrap if economically viable or deposited into the landfill.

5.2.5.6 Predicted Residual Effects

No significant residual effects have been identified for after closure of the supporting buildings but changes to terrain caused by the construction and subsequent reclamation of the facilities could result in some alteration or loss of plant populations and plant communities.

5.2.5.7 Uncertainties

The pre-disturbance terrain is covered by discontinuous vegetation interspersed with few bedrock outcroppings. The reclamation plan will be designed to encourage a natural succession of indigenous plant species within disturbed site areas. Grading and contouring would be done, where appropriate, to control soil erosion and to promote re-vegetation by natural colonization.

Active revegetation has not been planned at this time as part of the reclamation plan given the cold climate setting of the Project. Additional research on active revegetation may be considered in future iterations of the closure activities.

5.2.5.8 Closure and Post-Closure Monitoring, Maintenance, and Reporting

Guidance on generic monitoring and maintenance programs for closure and post-closure is provided in MVLWB/AANDC (2013). The overall post-closure monitoring and maintenance program for the Project are discussed in Section 9.0 along with the reporting requirements. The following presents the relevant post-closure monitoring and maintenance strategies for the supporting buildings and equipment:

- periodic inspections will be performed to visually assess the reclaimed areas; and
- all buildings and equipment left on-site during closure will be maintained until no longer required, at which time they will be removed from the site or demolished and disposed in the Whale Tail WRSF landfill.

5.2.5.9 Contingencies

There are no activities proposed as contingencies for the closure of the buildings and equipment.

5.2.6 Mine Infrastructure

No milling and processing infrastructure will be constructed at the site as described in Section 4.5.5.

AGNICO EAGLE

5.2.7 Transportation Routes

5.2.7.1 Project Component Description

The proposed transportation routes are described in Section 4.5.6.

The haul roads within the open pits and between the open pits and underground portal and the ore pads will become redundant when mining ceases. The haul roads to the WRSFs will be maintained until the closure of the WRSFs is completed. The internal access roads, as needed, will be active until water quality meets discharge criteria during post-closure.

The Project may require the expansion of the approved 9.5 m wide haul road to a proposed 15 m wide haul road. The road allows Agnico Eagle to use Meadowbank infrastructure to the fullest extent possible and optimize operations.

5.2.7.2 Pre-Disturbance, Existing, and Final Site Conditions

The pre-disturbance site conditions are summarized in Section 3.0. Figure 5.2-1 presents an aerial photo of the proposed mine site area taken in 2015. Pre-disturbance conditions are based on baseline data collection programs carried out since 2013.

Ten km of roads were constructed on-site as part of the exploration activities surrounding the camp and communication tower. Approximately 33 km of additional roads have been constructed and approximately 7 km of additional roads will be required to support the Project.

The ultimate mine development of the Project is shown on Figure 1.1-1. The expected areas of disturbance are shown on Figure 5.2-2.

5.2.7.3 Closure Objectives and Criteria

The closure objectives and closure criteria for the transportation routes are listed in Table 5.2-5.

Table 5.2-5: Closure Objectives and Criteria – Transportation Routes

Component	Closure Objectives	Closure Criteria	Actions/ Measurements			
Air	Meet Nunavut Ambient Air Quality standards	Best management practices for controlling fugitive and exhaust emissions during active reclamation	Implement best practices. Routine air quality monitoring			
	Control dust generation from decommissioning and active reclamation activities	Best management practices to control dust	Implement controls and routine air quality monitoring			
Land	Scarify and re-grade redundant roads to a state compatible with the desired end use	Haul road surfaces will be scarified, culverts and bridges removed, and surfaces will be re-graded to promote natural drainage. Same will be done with internal access roads above flooding level.	Physical inspection			
Water	Ensure runoff is channeled through the watershed	Scarified surfaces will be re-graded to promote natural drainage	Physical inspection			
Wildlife	Ensure the remaining surface areas are safe for wildlife use and access	Scarified surfaces will be re-graded	Physical inspection			
Health and Safety	Ensure reclaimed areas support continuation of human land use activities and do not become a source of contamination	Human land use of the reclaimed area at post- closure will not compromise people's health	Routine monitoring and physical inspection			
Community	Consider community land use expectations and traditional knowledge in the closure planning	Community engagement will continue to be implemented	Public engagement			
	Consider transition plans	Community programs will be established to transition into closure	Physical inspection			



5.2.7.4 Consideration of Closure Options and Selection of Closure Activities

Consultation was undertaken in development of the road and road selection alternatives were discussed with community representatives (FEIS Volume 7, Appendix 7-A; Agnico Eagle 2016c). Agnico Eagle modified the road route to take into account community preference and traditional knowledge and are working with the Department of Culture and Heritage to respectfully mitigate existing cultural heritage sites and have avoided all burial sites.

Haul Road Decommissioning

Agnico Eagle has committed to decommission the haul road once the Project reclamation has been completed and the site no longer requires ongoing care and maintenance. However, the community may want the haul road to remain open to allow public access with minimal restrictions. Consequently, Agnico Eagle will continue to operate the haul road as a privately-operated road with unrestricted public access for as long as access is required to the Project site.

For a third party to take over the road(s) following closure of the Project, that third party would have to complete its own arrangements with the landowners (the KivlA and the hamlet), and its own environmental assessment and permitting process covering future use. Agnico Eagle does not own the land on which the roads are constructed and, thus, cannot transfer future ownership or use privileges to any third party. Agnico Eagle must complete its obligation to decommission and reclaim all roads unless directed otherwise by a combination of the landowners and other regulatory agencies who issued permits/authorizations for the roads.

5.2.7.5 Engineering Work Associated with Selected Closure Activity

Guidance on generic engineering work options or strategies for closure of transportation routes is provided in MVLWB/AANDC (2013). The relevant engineering works associated with the permanent closure activities for the transportation routes are discussed below.

- The roads not required for post-closure monitoring, and not assumed by the community or by a third party after consultation, will be decommissioned and the terrain will be restored. Decommissioning of the haul road will start from the site.
- Decommissioning will occur by loosening compacted surfaces and flattening side slopes.
- The road surfaces will be scarified, allowing the native plant community to naturally establish itself on the former road surface.
- Slopes will be stabilized against potential erosion.
- If necessary, wildlife access will be provided at suitable intervals by re-grading the embankment shoulders to provide flatter slopes.
- All bridges and culverts will be removed, and original drainage patterns will be restored.
- Stream crossings will be rehabilitated as they are encountered during the progression of the road decommissioning work.
- Cross-drain structures (cross-ditches) will also be installed where necessary between culvert sites. Where armouring
 rock (rip-rap) is required, this rock will be NPAG and non-metal leaching for the protection of aquatic life. Where
 affected watercourses are fish bearing, the timing of work will be restricted to within the designated DFO fisheries
 work window.
- The loosening of compacted surfaces will be accomplished by ripping the road bed using a dozer with a "ripper" attachment on the back. Successive passes with the dozer longitudinally along the road beds will eliminate the level road surfaces and make travel difficult. It is anticipated that, in this way, the abandoned roads will not be useable



by wheeled vehicles (i.e., cars, trucks, and pick-up trucks). The road beds would still be useable by all-terrain vehicles or snowmobiles after final reclamation.

5.2.7.6 Predicted Residual Effects

No significant residual effects have been identified for after closure of the transportation roads but changes to terrain caused by the construction and subsequent reclamation of the facilities could result in some alteration or loss of plant populations and plant communities. The former haul road will also provide a snowmobile or ATV access corridor. This could result in added hunting pressure along the corridor.

5.2.7.7 Uncertainties

Refer to Section 5.2.5.7 with regards to revegetation.

It may not be visually apparent if PAG bedrock has been exposed along the corridor of the Project haul road.

5.2.7.8 Closure and Post-Closure Monitoring, Maintenance, and Reporting

Guidance on generic monitoring and maintenance programs for closure and post-closure is provided in MVLWB/AANDC [2013]. The overall post-closure monitoring and maintenance program for the Project are discussed in Section 9.0 along with the reporting requirements. The following presents the post-closure monitoring and maintenance strategies for the transportation routes

- periodic inspections will be performed to visually assess the reclaimed areas; and
- all roads to be used during closure will be maintained until they are no longer required.

5.2.7.9 Contingencies

If exposures on the Project haul road corridor result in acidification of surface water, then such impacts will be assessed, and an appropriate mitigation strategy will be put in place.

5.2.8 Landfill and Other Waste Disposal Areas

5.2.8.1 Project Component Description

The proposed landfill and other waste disposal areas are described in Section 4.5.7.

5.2.8.2 Pre-Disturbance, Existing, and Final Site Conditions

The pre-disturbance site conditions are summarized in Section 3.0. Figure 5.2-1 presents an aerial photo of the proposed mine site area taken in 2015. Pre-disturbance conditions are based on baseline data collection programs carried out since 2013.

The existing waste disposal currently authorized under 2BE-MEA1318 consists of incineration of waste, use of a greywater sump, use of latrine pits, and trench disposal of contaminated water. Any hazardous waste is placed into totes for hauling off site.

A new landfarm, incinerator, and composter are planned to be constructed in 2021. The approved landfill is located within the Whale Tail WRSF.

The ultimate mine development of the Project is shown on Figure 1.1-1. The expected areas of disturbance are shown on Figure 5.2-2.



5.2.8.3 Closure Objectives and Criteria

The closure objectives and closure criteria for the waste management facilities are listed in Table 5.2-6.

Table 5.2-6: Closure Objectives and Criteria – Waste Management Facilities

Component	Closure Objectives	Closure Criteria	Actions/ Measurements		
Air	Meet Nunavut Ambient Air Quality standards	Best management practices for controlling fugitive and exhaust emissions during active reclamation	Implement best practices Routine air quality monitoring		
All	Control dust generation from decommissioning and active reclamation activities	Best management practices to control dust	Implement controls and routine air quality monitoring		
	Treat light hydrocarbon contaminated soil in the new onsite landfarm	Light petroleum hydrocarbon contaminated soil will be treated in the on-site landfarm area during the active closure stage, after that the landfarm will be decommissioned.	Physical inspection, Phase II ESA		
	Clean up and remove sewage plant	Once the active closure stage is completed, all salvageable components or materials will be cleaned up and removed offsite for salvage or disposed of in the on-site landfill	Dhariadianashia		
Land Water Wildlife	materials	Metals will be separated and shipped off-site as scrap if economical to do so or disposed on-site in the Whale Tail WRSF landfill	Physical inspection		
Land	Remove all hazardous wastes	Hazardous wastes will be removed for disposal by licensed handler as per operational practices			
Land	Remove sewage system infrastructure	Any above-ground infrastructure will be demolished, and the non-hazardous debris will be disposed in the Whale Tail WRSF landfill	Physical inspection		
	Remove all non-hazardous wastes	Remaining concrete foundations and slabs will be punctured, left in place and covered with soil. The area will be re-graded to promote natural drainage	Physical inspection		
	Landfill is encapsulated in the Whale Tail WRSF	The landfill area will be covered at the end of active closure stage	Physical inspection		
Water	Ensure runoff is channeled through the watershed	Surfaces will be re-graded to promote natural drainage	Physical inspection		
Wildlife	Ensure the remaining areas are safe for wildlife use and access	Keep wildlife out of the landfill while it is active using day covers. The remaining areas will be re-graded to reduce hazards to wildlife	Physical inspection		
Health and Safety	Ensure reclaimed areas support continuation of human land use activities	Human land use of the reclaimed area at post-closure will not compromise people's health	Routine monitoring and physical inspection		
Community	Consider community land use expectations and traditional knowledge in the closure planning	Community engagement will continue to be implemented	Public engagement		
	Consider transition plans	Community programs will be established to transition into closure	Physical inspection		

5.2.8.4 Consideration of Closure Options and Selection of Closure Activities

Landfill

The landfill for non-hazardous solid waste will be maintained in such a manner that windblown litter will be controlled. Following the example of Meadowbank Mine, the landfill will be located within the Whale Tail WRSF to avoid the disturbance of additional land area and to centralize waste disposal for monitoring. The concept is similar to that of a landfill in which waste is buried. The surface runoff from the landfill will be managed as part of the Whale Tail WRSF contact water

AGNICO EAGLE

management system. After the landfill is no longer required, the wastes will be covered with a 2 m NPAG cover and integrated into the overall contours of the Whale Tail WRSF.

Wildlife Protection

If not properly reclaimed, wildlife maybe injured by entering reclaimed areas. Environmental design features and mitigation, as well as current wildlife management practices used in other mining projects will be implemented at the Project to limit wildlife injury. This will include the use of day covers to keep wildlife out while the landfill remains in active operation followed by covering and re-contouring the reclaimed area to reduce hazards to wildlife.

This is considered the most appropriate closure plan based on the Meadowbank Mine experience; no other closure options were considered.

5.2.8.5 Engineering Work Associated with Selected Closure Activity

Guidance on generic engineering work options or strategies for closure of waste management facilities is provided in MVLWB/AANDC (2013). The relevant engineering works associated with the permanent closure activities for the waste management facilities are discussed below.

- The leachate from the landfill is anticipated to be of very low ionic strength (dilute) due to controls on materials to be placed in the landfill. Moreover, drainage from the landfill is largely expected to freeze within the Whale Tail WRSF, with little to no seepage reporting to the water collection infrastructure.
- A minimum of 2.0 m thick NPAG waste rock cover will be placed over the landfill (integrated with the cover over the
 other parts of the surrounding Whale Tail WRSF). The cover will be placed at the end of active closure, when the
 landfill is no longer required. The surface will be graded to encourage drainage and to prevent ponding.
- The hazardous waste and contaminated soil (soil not treated through the on-site landfarm, (i.e., soil contaminated with heavy hydrocarbons or other contaminants not suitable for remediation in the landfarm)) will be segregated, packaged, and shipped south for treatment and/or disposal. Therefore, there will be little to no accumulation of such wastes during mine operations or closure at the Project site, subject to seasonal shipping considerations.
- Inert, non-combustible wastes will be disposed in the Whale Tail WRSF landfill.
- Domestic waste will be composted or burned in the on-site incinerator during operation and active closure as part of camp maintenance.
- Waste oils, solvents, and other hydrocarbons on-site will be burned in the on-site incinerator if approved (chlorinated substances will not be burned).
- The landfarm will be operational until Year 22 (2040). The remediated material from the landfarm will be excavated and placed in the Whale Tail WRSF landfill area below the final cover. After removal of all remediated material and the liner, and prior to closure and reclamation of the landfarm, the berm and base will be sampled to determine if these soils are free from Petroleum Hydrocarbons contamination. If the soils meet the required criteria, the landfarm area would then be re-graded to provide a positive surface drainage. If they do not meet the required criteria, the contaminated material will be shipped off-site for treatment and disposal. The surrounding berm will be breached to avoid water accumulation on the landfarm.

5.2.8.6 Predicted Residual Effects

No significant residual effects have been identified for closure of the waste management facilities but changes to terrain caused by the construction and subsequent reclamation of the facilities could result in some alteration or loss of plant populations and plant communities.



5.2.8.7 Uncertainties

Refer to Section 5.2.5.7 with regards to revegetation.

5.2.8.8 Closure and Post-Closure Monitoring, Maintenance, and Reporting

Guidance on generic monitoring and maintenance programs for closure and post-closure is provided in MVLWB/AANDC (2013). The overall post-closure monitoring and maintenance program for the Project are discussed in Section 9.0 along with the reporting requirements. The following presents the post-closure monitoring and maintenance strategies for the waste management facilities

- periodic inspections will be performed to visually assess the reclaimed areas;
- all waste management facilities to be used during active closure will be maintained until they are no longer required;
 and
- visual observations for cracking or slumping of the landfill cover and for underlying waste material pushing its way
 up through the cover will be completed periodically.

5.2.8.9 Contingencies

If the cover over the landfill deforms to an unacceptable degree, it will be regraded.

5.2.9 Water Management Facilities

5.2.9.1 Project Component Description

The proposed water management facilities are described in Section 4.5.8.

5.2.9.2 Pre-Disturbance, Existing, and Final Site Conditions

The pre-disturbance site conditions are summarized in Section 3.0. Figure 5.2-1 presents an aerial photo of the proposed mine site area taken in 2015. Pre-disturbance conditions are based on baseline data collection programs carried out since 2013.

The waterbodies that will be impacted by the open pit mining activities for the Project are presented in the Water Management Plan (Agnico Eagle 2020a). All mining components have been located to avoid or reduce impacts on the local environment to the extent possible.

The ultimate mine development of the Project is shown on Figure 1.1-1. The expected areas of disturbance are shown on Figure 5.2-2.

5.2.9.3 Closure Objectives and Criteria

The closure objectives and closure criteria for the water management facilities are listed in Table 5.2-7.

79



Table 5.2-7: Closure Objectives and Criteria – Water Management Facilities

Component	Closure Objectives	Closure Criteria	Actions/ Measurements		
Air	Control dust generation from active reclamation activities	Best management practices to control dust	Implement controls and routine air quality monitoring		
	Maintain surface water drainage control systems	Maintain water management components until they are no longer required	Physical inspection		
	Ensure dikes and dams are stable	Dikes and dams will be breached once water quality meets licence criteria for direct discharge	Physical inspection by qualified engineer		
	Remove surface infrastructure (i.e.,	Whale Tail Lake, Nemo Lake, and Mammoth Lake freshwater intakes and distribution systems will be reclaimed	Physical inspection		
	pipelines, culverts, pump systems, WTP)	Components or materials will be cleaned up and salvageable materials removed	Physical inspection		
l and		Any above ground pipelines will be dismantled, and associated distribution equipment will be salvaged or disposed of in the Whale Tail WRSF landfill	Physical inspection		
Land		Reclaimed areas will be re-graded	Physical inspection		
		Any culverts and equipment will be removed from site for salvage or disposed of in the Whale Tail WRSF landfill	Physical inspection		
		Any above ground infrastructure will be demolished, and the non-hazardous debris will be disposed in the Whale Tail WRSF landfill	Physical inspection		
		Any concrete slabs on grade will be perforated and covered and the areas will be re-graded to promote natural drainage. Foundations will be left in place.	Physical inspection		
	Remove all hazardous wastes				
Water	Ensure runoff is channeled through the watershed	Surfaces will be re-graded to promote natural drainage	Physical inspection		
	Runoff and seepage to the receiving environment will	Runoff and seepage to the receiving environment during closure with or without treatment will comply with water licence	Routine monitoring and sampling		
	comply with water licence conditions	conditions	Runoff and seepage during closure will be collected and treated until it complies with water licence conditions. Once water licence conditions are met collection and treatment will no longer be required and runoff and seepage will flow directly to the receiving environment		
			Collected runoff and seepage data during closure will be used to calibrate and update site and receiving environment water quality models		
	Remove facilities when treatment is no longer required	When water quality from the mine components is deemed suitable for direct discharge to the environment the dikes will be breached	Routine monitoring and sampling		
Wildlife	Discourage wildlife from entering the facilities	Wildlife will be discouraged from entering the facilities until water quality is acceptable	Routine water quality sampling		



Component	Closure Objectives	Closure Criteria	Actions/ Measurements
Health and Safety	Ensure the remaining areas are left in a healthy state that supports continuation of human land use activities	Human land use of the reclaimed areas at post-closure will not compromise people's health	Routine monitoring and physical inspection
Community	Consider community land use expectations and traditional knowledge in the closure planning	Community engagement will continue to be implemented	Public engagement
	Consider transition plans	Community programs will be established to transition into closure	Physical inspection

5.2.9.4 Consideration of Closure Options and Selection of Closure Activities

If not properly reclaimed, wildlife may be injured entering reclaimed areas. Environmental design features and mitigation, as well as current wildlife management practices used in other mining projects will be implemented at the Project to limit wildlife injury. This will include re-contouring reclaimed areas to reduce hazards to wildlife.

This is considered the most appropriate closure plan based on the Meadowbank Mine experience; no other closure options were considered.

5.2.9.5 Engineering Work Associated with Selected Closure Activity

Guidance on generic engineering work options or strategies for closure of water management facilities is provided in MVLWB/AANDC (2013). The relevant engineering works associated with the permanent closure activities for the water management facilities are discussed below.

Freshwater Intake and Potable Water Treatment Plant: the pumps will be removed from the freshwater intake for salvage if economic to do so. Above grade buildings will be demolished and the debris will be disposed in the Whale Tail WRSF landfill. The potable water treatment plant will be dismantled and salvaged or disposed of in the Whale Tail WRSF landfill when it is no longer required. Any slabs on grade from the potable water treatment plant will be left in place, perforated and covered. The areas will be re-graded to promote natural drainage and natural re-vegetation.

O-WTP and Mammoth Lake Effluent Diffusers: The O-WTP will be decommissioned once it is no longer required at the end of operations. Any concrete slabs on grade from the O-WTP will be perforated and covered, and the area will be re-graded to promote natural drainage and natural re-vegetation. The effluent pipelines and diffusers will be pulled out of the lakes, cut up into pieces and disposed of in the Whale Tail WRSF landfill.

TDS Treatment: The low TDS Treatment system or S-WTP (brackish) and high TDS Treatment system or STP (brine) will be decommissioned once they are no longer required (i.e., at the end of underground mine operations). Any concrete slabs on grade from the system will be perforated and covered, and the area will be re-graded to promote natural drainage and natural re-vegetation.

Dikes/Dams: The Northeast Dike will be decommissioned in Year 2 (2020), once the IVR Pit is initiated. The remaining water retention and dewatering berms/dams (i.e., WRSF Dike and IVR dikes) will be kept intact to provide a barrier between the facilities and surrounding lakes until the water quality (seepage and runoff collected from facilities, and from the flooding

AGNICO EAGLE

area) is considered acceptable for release to the environment without treatment. Once this is achieved, the remaining dikes will be decommissioned.

The Whale Tail Dike and Mammoth Dike will be decommissioned at selected locations to a depth of approximately 3 m below the minimum water level at Whale Tail Lake to account for ice formation and fish passage requirements for the dewatering dikes and to the original surface for the other containment structures.

Consideration will be given to breach staging, with above-water portions of the dike/dam in the decommissioned area removed during winter periods, when there will be little surface water flow, thereby minimizing the potential release of sediments to the neighboring lakes. The remainder of the breach would be completed during the following freshet. Exposed surfaces within the breach opening above normal lake water levels will be covered with erosion protection consisting of NPAG and non-ML materials when needed. These materials will also be used below the water surface.

It is expected that the breaching of the dikes will be sequenced as follows, see Section 5.2.2 for additional details on flooding of the Whale Tail Lake North Basin:

- Year 2 (Year 2020): The Northeast Dike will be decommissioned to allow development of the IVR Pit (Figure 1.1-1).
- Year 24 (Year 2042): The Whale Tail Dike, IVR dikes, Whale Tail Dike Seepage Pump Station and the Mammoth Dike
 will be decommissioned to re-establish the natural water flow in the Whale Tail Lake area once the Whale Tail Lake
 level has reached 153.5 m (1 m above the original water level) and water quality meets licence limits for release to
 the environment without treatment.
- The Whale Tail WRSF Dike will be decommissioned allowing the complete re-establishment of the natural drainage patterns for the Project. It is expected that the Whale Tail WRSF water quality meets licence limits for release to the environment without treatment.

Channels and ponds: The channels and ponds for contact water will be maintained as required in closure until site water quality monitoring results indicate that the water can be released directly to the environment without further treatment. No closure measures are necessary for the freshwater bypass channel from Whale Tail Lake (South Basin) to Mammoth Lake because its invert elevation will be above the final water level in the lake.

When they are no longer required, all water management infrastructure will be re-contoured and/or surface-treated according to site-specific conditions to minimize erosion from surface runoff to and enhance the site area for natural revegetation and wildlife habitat post-closure.

A sill will be constructed in the Mammoth Lake, upstream of the Mammoth Dike, to increase the water level by 1 m to 153.5 masl.

This ICRP assumes that the groundwater storage ponds and IVR Attenuation Pond will be backfilled with NPAG rock at closure. Other alternatives will be evaluated prior to closure.

Pipelines, culverts, pumps: Pipes, culverts and pipes will be maintained as required in closure until site water quality monitoring results indicate that the water can be released directly to the environment without further management. All water management infrastructure will be dismantled and salvaged or disposed of in the Whale Tail WRSF landfill when it is no longer required. Reclaimed areas will be re-graded to promote natural drainage and natural re-vegetation.



Diversion channels: The diversion channels will be maintained as required in closure until site water quality monitoring results indicate that the water can be released directly to the environment without further management.

The channels will be re-contoured and/or surface-treated according to site-specific conditions to minimize erosion from surface runoff to and enhance the site area for natural re-vegetation and wildlife habitat post-closure.

Water quality predictions: As described in Sections 5.2.2.6 and 5.2.3.5.

5.2.9.6 Predicted Residual Effects

No significant residual effects have been identified for closure of the water management facilities but changes to terrain caused by the construction and subsequent reclamation of the facilities could result in some alteration or loss of plant populations and plant communities.

5.2.9.7 Uncertainties

The following uncertainties were identified during closure planning of the water management facilities:

Natural Re-vegetation

Refer to Section 5.2.5.7.

Water Quality

The water quality predictions provide an estimate of water quality under fully mixed conditions where the effluent and downstream lake overflows are being mixed instantaneously in the downstream receiving water body. In reality, mixing will occur over time and spatially within a mixing zone.

Operational water quality modelling will be completed to assess water quality predictions.

5.2.9.8 Closure and Post-Closure Monitoring, Maintenance, and Reporting

Guidance on generic monitoring and maintenance programs for closure and post-closure is provided in MVLWB/AANDC (2013). The overall post-closure monitoring and maintenance program for the Project are discussed in Section 9.0 along with the reporting requirements. The following presents the post-closure monitoring and maintenance strategies for the water management facilities

- · water management points that were not anticipated will be identified and monitored;
- ongoing inspection and maintenance of the O-WTP and TDS Treatment systems will be conducted as long as they remain in operation;
- periodic inspections will be performed to visually assess the reclaimed areas;
- unstable areas will be identified and monitored; and
- all water management facilities to be used during closure will be maintained until they are no longer required.

5.2.9.9 Contingencies

Based on the water quality predictions, it is expected that the water quality in the flooded area will be acceptable to allow decommissioning of the Whale Tail Dike and the Mammoth Dike in Year 24 (2042).

The need for contingency measures in water quality control will be determined based on water quality monitoring during operations and closure before the pits are fully flooded and before Whale Tail Dike and the Mammoth Dike are decommissioned. During operations, the quality of contact water in the pits and groundwater seepage reporting from the

AGNICO EAGLE

walls of the pits and into the pit sumps will be sampled and the models will be rerun to evaluate closure conditions and need for adaptive management of flows or infrastructure closure requirement. During flooding, the surface water and profiles of the flooded area will be sampled. If the results of water quality monitoring indicate that water in the flooded area is not suitable for direct discharge, in-situ treatment would be considered.

5.2.10 Quarries and Borrow Sites

Construction of the exploration access road utilized a series of quarry sites from which road construction material was sourced. These quarries have been expanded to obtain material for haul road construction, and for the Project components if needed.

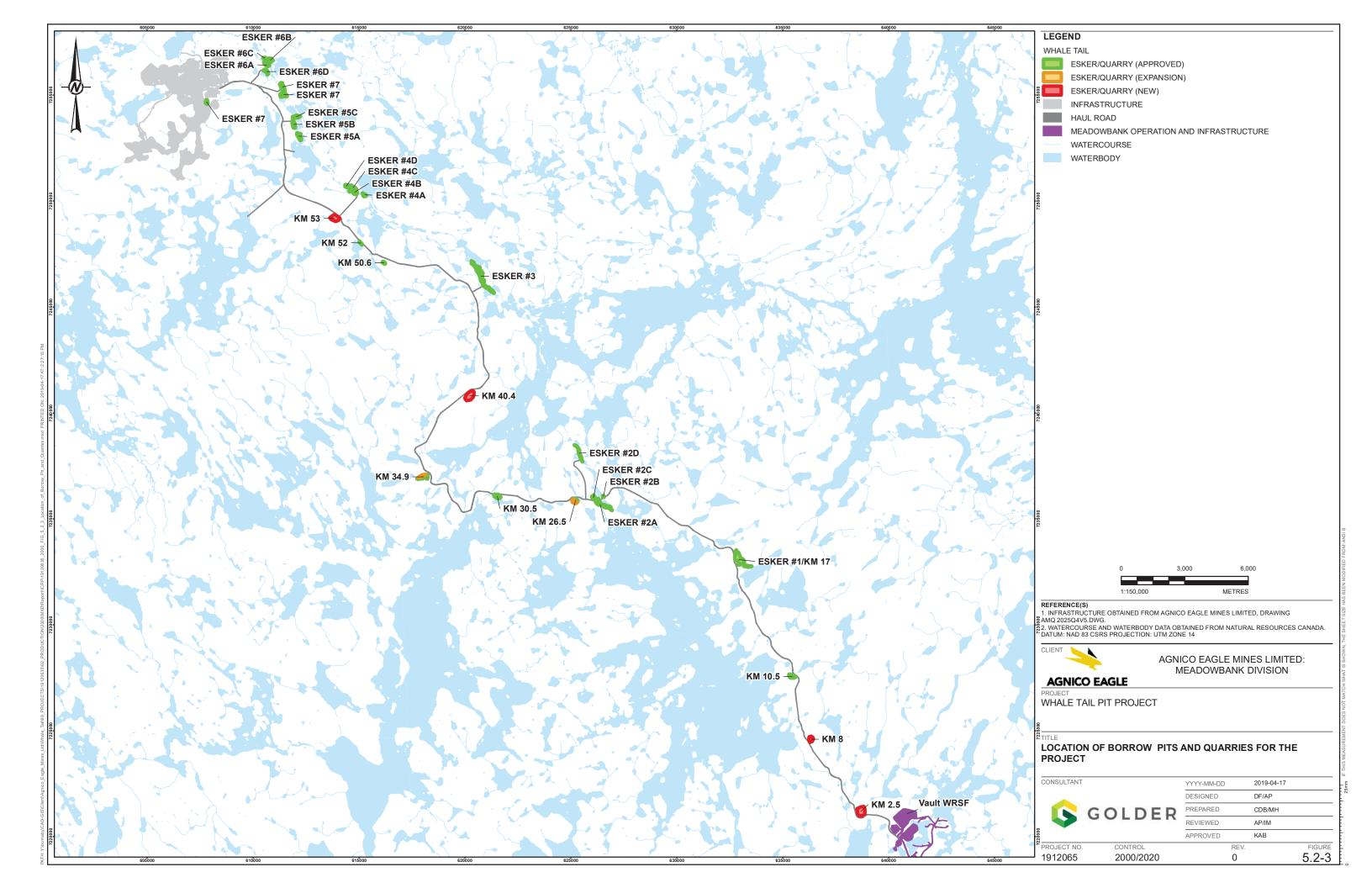
Additional borrow/quarry material will be needed for the haul road upgrade as described in Section 4.5.6.

The borrow site locations that have been identified for the road construction and upgrade are shown on Figure 5.2-3.

Agnico Eagle intends to use suitable open pits waste rock where practical to minimize or eliminate the need for additional rock quarries.

The reclamation of the borrow sites are covered in the Exploration Facilities Conceptual CRPs (Agnico Eagle 2015a, 2016a).





6.0 SECTION 6 • PROGRESSIVE RECLAMATION

6.1 Definition of Progressive Reclamation

Progressive reclamation takes place prior to permanent closure to reclaim components and/or to decommission facilities that are no longer required for the Project, because the activity has been completed, or the facilities no longer serve a purpose. Progressive reclamation can be completed during operations with the available resources to reduce future reclamation costs, to reduce the duration of environmental exposure, and to enhance environmental protection. Progressive reclamation may shorten the time for achieving closure objectives and may provide valuable experience on the effectiveness of certain measures that might be implemented during permanent closure (MVLWB/AANDC 2013).

6.2 Opportunities for Progressive Reclamation

The key closure activities that have been identified for progressive reclamation are summarized in the following sections for each individual component of the Project. The components are categorized in sub-sections for clarity. The progressive reclamations activities provided in this CRP will be updated in future versions of the ICRP to include new opportunities for progressive reclamation identified during operations.

6.2.1 Underground Mine Workings

Some of the underground workings will be backfilled with CRF or rock fill to provide support during underground operations. This will result in the progressive removal of all rock from the underground WRSF before mining ends.

6.2.2 Open Pit Mine Workings

The IVR exposed walls above the final water level will be mined at a flatter angle so that they can be covered with overburden after closure.

No other progressive reclamation activities have been identified for the open pits at this time.

6.2.3 Waste Rock and Overburden Storage Facilities

Closure and reclamation of the Whale Tail WRSF and IVR WRSF will take place progressively during operations with the placement of the cover over the WRSFs sideslopes. See Section 5.2.3.5 for cover design details.

The WRSFs will be designed for long-term stability. Thus, no additional re-grading or construction will be required for stability.

It will not be possible to progressively reclaim the uppermost bench or the top surface of the WRSFs, because these will be active until mine closure occurs.

6.2.4 Tailings Storage Facility

Tailings from the Project will report to Meadowbank TSF. Closure of the TSF is covered under the Meadowbank Mine ICRP.

6.2.5 Buildings and Equipment

Potential progressive reclamation activities for the buildings and equipment include:

- demobilize, remove, and decommission equipment and facilities as the facilities are identified as no longer being required for operations; and
- reduce inventories of consumables leading up to the end of operations.



6.2.6 Mine Infrastructure

No progressive reclamation activities have been identified for the mine infrastructure at this time.

6.2.7 Transportation Routes

No progressive reclamation activities have been identified for the proposed transportation routes at this time.

6.2.8 Landfill and Other Waste Disposal Areas

The landfill, landfarm, incinerator, and composter will be in active use throughout the mining period and also during the active closure period to receive materials from decommissioning. The final closure of the landfill, incinerator, and composter will occur at the end of the closure stage. It will not be possible to carry out progressive reclamation of the landfill.

No progressive reclamation activities have been identified for the other waste disposal areas identified in Section 5.2.8 at this time.

6.2.9 Water Management Facilities

The Northeast Dike will be reclaimed in Year 2 (2020), once the IVR Pit is initiated.

6.2.10 Quarries and Borrow Sites

The quarries and borrow sites no longer required for operations will be progressively reclaimed. The closure activities are discussed in Section 5.2.10.

6.3 Completed Progressive Reclamation

Progressive reclamation has not been carried out at the Project site to date.



7.0 SECTION 7 • TEMPORARY CLOSURE

Temporary closure occurs when an advanced mineral exploration or mining operation ceases with the intent of resuming activities in the near future. Temporary closure could be due to an unplanned closure or a planned closure of certain facilities in a complex mining project (MVLWB/AANDC 2013).

The Project operation is planned to be continuous for the full proposed operating period. However, the mine may need to shut down for a short-term or indefinitely (long-term) due to economic, environmental and/or social factors. The plans for both of these closure periods are discussed below. Notification of temporary closure would be presented to the staff and the local population with at least 30 days' notice; if the conditions allow, a longer notice period will be provided where possible.

7.1 Temporary Closure Goal and Closure Objectives

The goal of temporary closure is ongoing protection of the environment, and regulatory compliance during the shutdown period. Temporary closure measures deemed necessary will depend upon the duration and extent of site activities/presence during the temporary closure. It is anticipated that water management and treatment facilities will function at the same level during temporary shutdown periods as during operations.

7.2 Temporary Closure Activities

The following temporary closure scenarios have been considered:

<u>Short-term temporary closure:</u> this would apply to any anticipated short term shut down or closure period of less than one year and could last for a period of weeks or several months (up to 12 months) based on economic, environmental, and social factors.

Long-term temporary closure: or indefinite shutdown is a cessation of mining and processing operation for an indefinite period of time greater than one year. The intention is that the mine will resume operations as soon as possible after the cause for the indefinite shutdown has been addressed. The site must maintain safety and environmental stability during this time. Possible causes for an indefinite shutdown could include prolonged adverse economic conditions or extended labour disputes. A decision on the estimated length of the indefinite shutdown would be made after the initial one-year period. Decisions on possible extensions to the indefinite shutdown would be made every 6 months thereafter and would be based on the conditions at that time. At present, the maximum length of time or number of extensions for interim shutdown before moving to final closure has not been defined.

The proposed short-term and long-term temporary closure activities are presented in the following subsections.

Short-term Temporary Closure

The following summarizes the measures that will be taken as required during a short-term temporary closure:

- Warning signs and berms will be erected as needed around the pit perimeters.
- Dewatering of the pits and any underground areas will continue as conducted during operations since flooding and subsequent dewatering may adversely impact stability of the pit walls or underground workings.
- Environmental monitoring and sampling will continue at regular intervals as set out in the Project operations and monitoring program and in accordance with all applicable licenses, permits, and authorizations.



- Routine geotechnical stability monitoring and maintenance will continue at a reduced rate compared to that
 conducted during operations. The pits areas and underground mine workings will be inspected routinely to check
 for rock falls, changes to groundwater inflows and overall integrity.
- All mobile equipment except for small service equipment required for pits inspections and underground workings will be removed from the mine workings and placed in secure on-site storage.
- Fuel, lubricants, and hydraulic fluids will be removed from the pits areas and stored in designated areas.
- Fluid levels in all fuel tanks will be recorded and monitored regularly for leaks, or fuel will be removed from the site.
- An inventory of chemicals and reagents, petroleum products, and other hazardous materials will be conducted. These materials will be secured appropriately, or the materials will be removed from the site.
- All explosives will be relocated to the main powder magazine and secured, disposed of, or removed from the site.
- Surface water management facilities will be maintained to manage contact water runoff.
- All contact water will be treated and discharged as per operations.
- Monitoring of water quality of the collection ponds will continue as per during operations.
- Unused water distribution lines will be drained but would be left in place.
- Minimum staffing levels will be maintained to carry out care and maintenance.
- The camp will be operated at reduced staffing level.
- Critical facilities (camp) will have nominal heat to prevent freezing of the facilities and possible damage.
- The sewage treatment plant and potable water treatment plant will continue to operate as needed.
- Hazardous wastes on-site will be collected and stored in an appropriate area for annual disposal to a registered disposal facility.
- In most circumstances, the haul road will continue to be open. The status of the road during such periods would be assessed by Agnico Eagle on a case-by-case basis.

Long-term Temporary Closure

The following summarizes the measures that will be taken as required in addition to the short-term temporary closure activities previously mentioned during a long-term temporary closure:

- Environmental and geotechnical monitoring and sampling will continue at the regular level as set out in the mine operations and monitoring program, and in accordance with all applicable licenses, permits and authorizations.
- Pumps and mobile equipment in the pits and underground workings will be relocated and the pits and underground workings will be allowed to begin flooding passively (from rainfall and groundwater inflow).
- If necessary, the working faces of the WRSFs slopes will be graded to ensure stability and drainage to the contact water management system adjacent to the waste rock storage facilities. As the WRSFs will be designed and operated for long-term stability, it is anticipated that any grading required will be limited to areas of recent dumping. The WRSFs will be monitored to ensure the site stays in compliance with any permits and/or licences.
- The dikes will be monitored and maintained. None of the dikes will be breached under temporary closure.
- Surface water control structures will be maintained as required. In areas where water quality is suitable for discharge, natural drainage courses may be re-established.
- Unused water distribution lines will be drained. Unused lines on surface will be removed and placed in a secure lay down area to reduce impacts on wildlife.
- Dependent on the cause of the closure, the haul road may be allowed to become inaccessible during the winter for
 cars and trucks. If Agnico Eagle requires continued presence on-site, then it is likely Agnico Eagle would maintain the
 road open in some manner over the winter.



7.3 Temporary Closure Monitoring, Maintenance, and Reporting

Monitoring and reporting during the short-term and long-term temporary closure will continue at the regular level as set out in the mine operations and monitoring programs, and in accordance with all applicable licenses, permits and authorizations.

The numbers of personnel on-site would be reduced to reduce operation costs. The staff present at site during temporary closure would be sufficient in number and expertise to successfully carry out care, maintenance and monitoring duties, and to address and remediate any potential problems that may arise. Sufficient equipment and supplies/reagents would be left on-site for any maintenance or reclamation activities that may need to take place.

7.4 Temporary Closure Contingency Program

The key staff present at site during temporary closure would be sufficient in number and expertise to successfully address and remediate any conditions or unforeseen events that may arise through the monitoring programs. The key staff at the site would also have access to external consultants and advisors, as required.

The contingency options and actions for events or incidents defined for operations would be also implemented during the temporary closure (i.e., spill responses and reports).

7.5 Temporary Closure Schedule

The temporary closure schedule would depend on when temporary closure occurs (i.e., what year of the operations stage and the time of year) and its duration, both of which are commonly uncertain. Therefore, the schedule for the activities presented in Section 7.2 would be developed as temporary closure advances. The sequence of activities for short-term and long-term temporary closure would, in summary, be as follows:

- Restrict access to the site, buildings, and infrastructure to authorized personnel as required.
- Carry out an inventory of chemicals and reagents, petroleum products, and other hazardous materials and secure the inventory appropriately or remove some of it from site.
- Post warning signs and berms as needed around the open pit perimeters.
- Remove all mobile mining equipment (except for small fleet of service equipment required for open pits and underground inspections) and place them in secure on-site storage.
- Temporary closure of unnecessary facilities and systems.
- Continue with environmental and geotechnical monitoring and sampling required for care, maintenance and monitoring at the regular level as set out in the mine operations and monitoring program, and in accordance with all applicable licenses, permits, and authorizations.



8.0 SECTION 8 • INTEGRATED SCHEDULE OF ACTIVITIES

This ICRP is based on permitting level design for many facilities and correspondingly the closure schedule for the overall Project is based on the preliminary closure methods and strategies discussed in the above sections. It is anticipated that the schedule will be refined throughout the Project life as the designs are advanced, and the closure methods and strategies are further developed. All schedules are subject to changes in mine plans and market conditions. The proposed preliminary closure schedule for the Project is presented in Table 8.0-1 and includes the following:

- Following completion of mining, the underground mine workings will be filled with a combination of natural runoff, groundwater seepage and contact water from the site (e.g., Groundwater Storage Ponds), and water pumped from Whale Tail Lake (South Basin) in Year 8 (2026).
- Following completion of mining in Year 8 (2026), the IVR Pit and Whale Tail Pit will be allowed to flood passively with a combination of natural runoff and contact water from the site.
- Following completion of underground mine workings flooding, the IVR Pit and the Whale Tail Pit will be flooded actively with water pumped from Whale Tail Lake (South Basin).
- In Year 24 (2042), the final water level of 153.5 m will be reached in the Whale Tail pit lake.
- The Whale Tail Attenuation Pond will be re-filled in Year 8 (2026) with contact water draining by gravity from the site.
- The Whale Tail Attenuation Pond will continue collecting water from various sectors. Eventually, it will start overflowing into the Whale Tail Lake North Basin.
- Contact water in the IVR Attenuation Pond will be pumped to re-fill the underground mine workings starting in Year 8 (2026). Once empty, the IVR Attenuation Pond will be backfilled with NPAG rock material in Year 9 (Year 2027).
- Contact water in the groundwater storage ponds will be pumped to re-flood the underground mine workings in Year 8 (2026). Once empty, the Groundwater Storage Ponds will be decommissioned in Year 9 (2027). Various reclamation activities will be evaluated prior to closure. Backfilling with NPAG rock material has been used as an initial assumption.
- The camp and other supporting facilities will be removed in stages.
- The freshwater pipeline pumping system from Nemo Lake will be dismantled in Year 8 (2026), after which time freshwater will be obtained from Whale Tail Lake (South Basin).
- The Mammoth Lake diffuser, Whale Tail Lake South Basin diffusers and other alternative diffusers will be dismantled in Year 8 (2026).
- The freshwater pipeline and pumping system from Whale Tail Lake (South Basin) will be dismantled in Year 24 (2042).
- The TDS Treatment system will be dismantled in Year 9 (2027).
- The Northeast Dike will be breached in Year 2 (2020).
- The South Whale Tail Lake Dike and Mammoth Lake Dike will be decommissioned in Year 24 (2042). A sill will be constructed in Mammoth Lake in Year 9 (2027).
- The O-WTP will be dismantled in Year 8 (2026) and rubble will be disposed of in the on-site landfill facility.
- Monitoring will be carried out for a minimum of 3 years after flooding of Whale Tail South Basin or until Year 27 (2045).

The schedule will be updated in subsequent ICRPs but will generally follow the present outline.



WHALE TAIL PIT PROJECT INTERIM CLOSURE AND RECLAMATION PLAN

Table 8.0-1: Proposed Closure and Post-Closure Main Activities Schedule

July 2020

Table 6.0-1. Proposed Closure and Post-Closure			Operating Stage (Progressive Reclamation)								Closure	Post-Closure Stage					
Component	Description	Year 1 (2019)	Year 2 (2020)	Year 3 (2021)	Year 4 (2022)	Year 5 (2023)	Year 6 (2024)	Year 7 (2025)	Year 8 (2026)	Year 9 (2027)	Year 10 (2028)	Year 11-Year 18 (2029-2036)	Year 19-Year 23 (2037-2041)	Year 24 (2042)	Year 25 (2043)	Year 26 (2044)	Year 27 (2045)
Machinery and Mobile Equipment	- Decommission machinery and equipment and ship off-site (leaving only on-site equipment required for closure and post-closure activities) it has been assumed that all machinery and equipment from the underground mine workings have no salvage value and they will be left in the underground workings - Remove equipment used for closure activities (e.g. trucks, backhoes)								Х					X			
	- Remove equipment used for long-term maintenance (e.g. backhoes)																Х
Nemo Lake Freshwater Pumping System	- Decommission system				-				Χ								
Mammoth Lake Freshwater Pumping System	- Decommission system	•															Х
South Whale Tail Lake Freshwater Pumping System	- Decommission system													Χ			
	- Active flooding of underground workings with contact water GSPs and IVR Attenuation Pond, water pumped from Whale Tail lake (South Basin) and groundwater inflows								Х								
Underground Mine Workings	- Remove ventilation system									Χ							
	- Cap vent raises with a concrete plug									Χ							
	- Backfill portal with NPAG waste rock material									Χ							
Whale Tail Pit	- Passive flooding of pit area with contact water draining from Industrial sector, Main Camp sector and Whale Tail Attenuation Pond sector and non-contact water from north sector and groundwater inflows								Year 8 to 24					х			
	- Place warning signs around Pit perimeter and maintain berm from perimeter road								Χ								
	- Passive flooding of pit area with contact water draining from IVR WRSF, Whale Tail WRSF and IVR Pit sector and non-contact water from Northeast sector								Year 8 to 24								
IVR Pit	- Active flooding of pit area with non-contact water from Northeast sector and Whale Tail Lake (South Basin)								Year 9 to 24								
	- Place warning signs around pit perimeters and maintain berm from perimeters road								Χ								
	- Cover placement		•	•	Υ	ear 1 to	9										
Whale Tail WRSF	- Passive discharge of WRSFs contact water into the pits									•	Year 8	3 to 24					
IVR WRSF	- Breach Whale Tail WRSF Dike - Decommission Whale Tail WRSF Pond													х			
Underground WRSF NPAG WRSF	- Re-grade areas of former WRSFs to promote natural drainage and natural re-vegetation							Х									
Overburden Stockpiles	- Re-grade areas of former Overburden Stockpiles to promote natural drainage and natural revegetation							Х									
Mine Infrastructure and Support Buildings	- Decommission facilities and re-grade areas as needed					Year 8 to 24											
willie illitastructure and Support buildings	- Decommission landfarm												Х				
	- Breach Northeast Dike		Х														
Water Management Facilities	- Breach IVR dikes													Χ			
	- Breach South Whale Tail and Mammoth dikes													Χ			
	- Remove pumping system from the Whale Tail Attenuation Pond, IVR Attenuation Pond and GSPs									Χ							
Water Management Facilities	- Decommission GSPs and IVR Attenuation Pond									Χ							
water management facilities	- Decommission TDS Treatment									Χ							
	- Decommission O-WTP									Χ		<u> </u>					

WHALE TAIL PIT PROJECT INTERIM CLOSURE AND RECLAMATION PLAN

	nponent Description		Operating Stage (Progressive Reclamation)							Closure Stage ^b							Stage
Component		Year 1 (2019)	Year 2 (2020)	Year 3 (2021)	Year 4 (2022)	Year 5 (2023)	Year 6 (2024)	Year 7 (2025)	Year 8 (2026)	Year 9 (2027)	Year 10 (2028)	Year 11-Year 18 (2029-2036)	Year 19-Year 23 (2037-2041)	Year 24 (2042)	Year 25 (2043)	Year 26 (2044)	Year 27 (2045)
	- Decommission Mammoth Lake effluent diffuser								Х								
	- Decommission Whale Tail Lake South Basin effluent diffusers or alternative diffusers								Χ								
	- Construction of sill in Mammoth Lake									Х							
Haul Road	- Decommission of remaining haul road ^a																Х
Monitoring									Moni	itor floo	ding are	as and o	contact v faciliti		porting f	rom clos	ed mine

^a Assumed for 20 years after operations; however, closure schedule dependent on monitoring results. Activities will occur when contact water quality satisfies water license criteria for direct discharge and/or access to the site is no longer required

^b The closure stage may be reduced dependent upon water quality results through operations and treatment levels and adaptive management measures implemented that may lead to improved water quality sooner than predicted during the closure stage, thereby allowing for the decommissioning of the dikes prior to Year 24 (2042). A reduction in timeline for the closure stage may also trigger reductions in monitoring, and financial assurances (i.e., security deposits) posted for the Project

9.0 SECTION 9 • POST-CLOSURE SITE ASSESSMENT

The ICRP is a "living" document and includes a commitment to adaptive management and monitoring during all stages of the mine life to demonstrate the safe performance of the Project facilities and to reduce any contamination on the site or in the adjacent area after operations cease. Monitoring during operations and in closure will identify non-compliant conditions; allow timely maintenance and clean up as needed; allow timely planning for adaptive and corrective measures; and enable successful completion of the ICRP. In this way, the Project is not anticipated to contribute residual impacts to the environment after closure and reclamation (FEIS Volume 2; Agnico Eagle 2016).

Monitoring programs and adaptive management will be initiated during construction and operations to provide additional baseline information on which to base the FCRP document. The adaptive management plans to be used in closure, and that will be presented in the FCRP, will follow the actions completed during operations and will be coordinated with the existing operational monitoring programs (e.g., Aquatic Effects Monitoring Plan, Terrestrial Ecosystem Management Plan) to set appropriate trigger levels, and mitigation plans and actions. Pit flooding alternatives will also be incorporated into the FCRP.

Monitoring and maintenance programs that are implemented during the closure and post-closure phases of the Project life will use the data collected during operational monitoring. The data collected in operation will assist with defining measures of success at closure and the performance of the reclamation and closure efforts. The data collected during post-closure monitoring will allow the procedures and activities to be adjusted or modified as necessary to confirm ongoing environmental protection, and will ultimately determine when final closure is complete, the closure objectives for the Project have been achieved, and the Project site and affected areas have been returned to viable and, wherever practicable, self-sustaining ecosystems that are compatible with a healthy environment and with human activities (Section 2.4).

It is anticipated that the post-closure monitoring stage will be 3 years.

It is planned that the haul road would be maintained for sufficient period to enable access to the site for minor maintenance required in the initial portion of the post-closure period. The haul road will be decommissioned once maintenance requirements at the Project site are anticipated to be minor and could be achieved with small crews sent to site via helicopter in the summer (see Section 5.2.7 for details on haul road closure). It is anticipated that the need for ongoing maintenance would be reduced with time and will not be required once the site is physically and chemically stable.

Reports requirements for closure and reclamation of all components of mine sites including submission schedule are outlined in the MVLWB/AANDC (2013) guidelines.



10.0 SECTION 10 • FINANCIAL SECURITY

The permanent closure and reclamation cost estimate for the Project has been prepared to a conceptual level considering the Project layout and infrastructure (Appendix F).

The cost estimate covers the closure and reclamation of all Project facilities as described in this report and was prepared using RECLAIM Version 7.0, March 2014, for permanent closure of the Project. Notes are provided in the estimate sheets to provide details on the estimates. References to the "Approved Project" correspond to the previously approved financial assurance for the original planned Project layout and infrastructure as included in the superseded Water Licence 2AM-WTP1826.

The total closure cost estimate for the Project is \$50,663,508 and corresponds to the financial assurance approved in the Type A Water Licence 2AM-WTP1830.

11.0 SECTION 11 • REFERENCES

- AANDC (Aboriginal Affairs and Northern Development Canada). 2002. Mine Site Reclamation Policy for Nunavut. Formerly Indian and Northern Affairs Canada (INAC).
- AANDC. 2007. Mine Site Reclamation Guidelines for the Northwest Territories. Formerly Indian and Northern Affairs Canada (INAC). January 2007.
- Agnico Eagle. 2015a. Amaruq Exploration Access Road Conceptual Closure and Reclamation Plan. Version 1, February 2015.
- Agnico Eagle. 2015b. Amaruq Dikes PFS Geotechnical Investigation Report Instrumentation Monitoring and Field Observation Summary. May 2015.
- Agnico Eagle. 2016a. Conceptual Closure and Reclamation Plan and Reclaim Estimate. Water Licence 2BE-MEA1318. Amaruq and Meadowbank Exploration Projects. Version 6. March 2016.
- Agnico Eagle. 2016b. Conceptual Closure and Reclamation Plan and Reclaim Estimate. Version WT, June 2016.
- Agnico Eagle. 2016c. Whale Tail Pit Project, Nunavut. Final Environmental Impact Statement. Submitted to the Nunavut Impact Review Board. 2016.
- Agnico Eagle. 2018a. Whale Tail Pit Expansion Project. Final Environmental Impact Statement Addendum. Submitted to the Nunavut Impact Review Board. December 2018.
- Agnico Eagle. 2018b. Whale Tail Pit CREMP Addendum Appendix A: Mercury Monitoring Plan for Whale Tail South Area. July 2018.
- Agnico Eagle. 2019a. Main Application Document NWB Water Licence 2AM-WTP1826 Amendment and Supporting Documents. May 2019.
- Agnico Eagle. 2019b. Whale Tail Pit Incinerator and Composter Waste Management Plan. April 2019. Version 1 NWB.
- Agnico Eagle. 2019c. Whale Tail Pit Landfarm Design and Management Plan. April 2019. Version 1.
- Agnico Eagle. 2019d. Whale Tail WRSF Expansion and IVR WRSF Design Report and Drawings. 60-days Notice to Nunavut Water Board in accordance with Water Licence 2AM-WTP-1826. December 2019.
- Agnico Eagle. 2019e. Whale Tail Pit Landfill Design and Waste Management Plan. April 2019. Version 2.
- Agnico Eagle. 2019f. Whale Tail Pit Conceptual Fish Habitat Offsetting Plan. April 2019.
- Agnico Eagle. 2020a. Whale Tail Pit Water Management Plan. July 2020. Version 5.
- Agnico Eagle. 2020b. Whale Tail Waste Rock Management Plan. July 2020. Version 6.
- Agnico Eagle. 2020c. Whale Tail Pit Haul Road Management Plan. April 2020. Version 3.



- Azimuth. 2016. Whale Tail Pit Core Receiving Environment Monitoring Program (CREMP): 2014-2015 Baseline Studies. Prepared for Agnico Eagle Mines Ltd., by Azimuth Consulting Group Partnership. January 2016.
- Boyd, Donald W. 1973. Normal freezing and thawing degree-days for Canada 1931-1960. Environment Canada Atmospheric Environment.
- CCME (Canadian Council of Ministers of the Environment). 1999 (with updates to 2015). Canadian Environmental Quality Guidelines for the Protection of Aquatic Life Summary Table. Available at: http://st-ts.ccme.ca/. Accessed: February 2016.
- CCME. 2004. Canadian Sediment Quality Guidelines for the Protection of Aquatic Life Summary Table Update 2004.
- CESCC (Canadian Endangered Species Conservation Council). 2011. Wild species 2010: The General Status of Species in Canada. National General Status Working Group: 302 pp.
- CIRNAC (Aboriginal Affairs and Northern Development Canada). 2016. Indigenous and Northern Affairs Canada Review of Agnico Eagle Mines Ltd.'s Application to Amend Water Licence #2BE-MEA1318, Amendment #4. Dated November 7, 2016.
- COSEWIC (Committee on the Status of Endangered Wildlife in Canada). 2016. Wildlife Species Search. Available at: www.cosewic.gc.ca. Accessed: January 2016.
- DFO. 2010. DFO Protocol for Winter Withdrawal from Ice-covered Waterbodies in the Northwest Territories and Nunavut.
- Dougan and Associates. 2017. Whale Tail Pit, V-Zone and Whale Tail Road Project Area Terrestrial Baseline Characterization Report.
- Golder (Golder Associates Ltd.). 2002. Summary Report on Summer 2002 Field Geotechnical Studies, Meadowbank Project, Nunavut. 2002.
- Golder. 2005. Static Test Results for Overburden, Mine Site Infrastructure Rock, Pit Rock, and Tailings, Meadowbank Gold Project, Nunavut, September 2005.
- Golder. 2016. Evaluation of the Geochemical Properties of Waste Rock, Ore, Tailing, Overburden and Sediment from the Whale Tail Pit and Road Aggregate Materials. Document in progress. Report to Agnico Eagle Mines Ltd., April 2016.
- Golder. 2017. Whale Tail Lake Thermal Assessment Technical Memorandum. Prepared for Agnico Eagle Mines Limited. Ref No. 1665859-085-TM-Rev0-5100. February 22, 2017.
- Golder. 2018a. Terrestrial Environment FEIS Addendum Volume 5. Report to Agnico Eagle Mines Ltd. November, 2018.
- Golder. 2018b. Whale Tail Post-Closure Pit Lake Thermal Assessment Technical Memorandum. Prepared for Agnico Eagle Mines Limited. Ref No. 1789310-174-TM-Rev0. July 2018.
- Golder. 2018c. Evaluation of the Geochemical Properties of Waste Rock, Ore, Tailings, Overburden and Sediment Report. Prepared for Agnico Eagle Mines Limited. Ref No. 1789310_182_RPT_RevC. October 2018.

- Golder. 2019a. Updated Hydrogeological Assessment, Whale Tail Pit, Expansion Project Technical Memorandum. Prepared for Agnico Eagle Mines Limited. Ref No. 18108905-291-TM-Rev0. May 2019.
- Golder. 2019b. Whale Tail Pit-Expansion Project 2019 Mean Annual Water Balance Update Report. Prepared for Agnico Eagle Mines Limited. Ref. No. 18108905-294-RPT-RevA. April 2019.
- Golder. 2019c. Mine Site and Downstream Receiving Water Quality Predictions Report. Prepared for Agnico Eagle Mines Limited. Ref No. 18108905-308-RPT-RevA. May 2019.
- Golder. 2019d. Whale Tail Lake Thermal Assessment Report. Prepared for Agnico Eagle Mines Limited. Ref No. 18108905-276-RPT-Rev0. April 2019.
- Health Canada. 2014. Summary of Guidelines for Canadian Drinking Water Quality. Prepared by the Federal-Provincial Subcommittee on Drinking Water of the Federal-Provincial-Territorial Committee on Environmental and Occupational Health.
- Knight Piesold. 2015a. Whale Tail Pit Permafrost and Hydrogeological Characterization. Document NB101-00622/04-A-01. Technical Memorandum to Agnico Eagle Mines Ltd. November 24, 2015. 82 p.
- Knight Piesold. 2017. Geomechanical Site Investigation Summary. Document NB101-622/13-1 Rev. 0. Report to Agnico Eagle Mines Ltd. November 14, 2017.
- MEND (Mine Environment Neutral Drainage Program). 2012. Report 1.61.5c Cold Regions Cover System Design Technical Guidance Document.
- MVLWB/AANDC (Mackenzie Valley Land and Water Board/Aboriginal Affairs and Northern Development Canada, now Crown-Indigenous Relations and Northern Affairs Canada (CIRNAC)). 2013. Guidelines for the Closure and Reclamation of Advanced Mineral Exploration and Mine Sites in the Northwest Territories. November 2013.
- Nagy, J.A., D.L. Johnson, N.C. Larter, M.W. Campbell, A.E. Derocher, A. Kelly, M. Dumond, D. Allaire, and B. Croft. 2011. Subpopulation structure of caribou (Rangifer tarandus L.) in arctic and subarctic Canada. Ecological Applications, 21(6), pp.2334-2348.
- Natural Resources Canada (NRC). 2010. National Building Code of Canada 2010. Accessed online: https://nrc.canada.ca/en/certifications-evaluations-standards/codes-canada/codes-canada-publications/national-building-code-canada-2010
- NIRB (Nunavut Impact Review Board). 2017. Final Hearing Report, Agnico Eagle Mines Ltd., Whale Tail Pit Project, NIRB File No. 16MN056
- SNC-Lavalin (SNC). 2015. Geotechnical and Water Management Infrastructure Whale Tail Project Permitting Level Engineering. Document 627215-100-40ER-004. Report to Agnico Eagle Mines Ltd. December 11, 2015. 67 p.
- Woo MK. 2011. Linking Runoff to Groundwater in Permafrost Terrain. J.A.A. Jones (ed.), Sustaining Groundwater Resources, International Year of Planet Earth, 119 DOI 10.1007/978-90-481-3426-7_8, Springer Science+Business Media B.V. 2011. Pp 119-129.

APPENDIX A – REGULATORY INSTRUMENTS

Table A-1: Primary Applicable Acts, Regulations, and Guidelines Applicable to Closure and Reclamation

Acts	Regulations	Guidelines
Federal		
Canadian Environmental Protection Act (1999 c.33)	Storage Tank Systems for Petroleum Products and Allied Petroleum Products Regulations (SOR/2008-197)	Canadian Council of the Ministers of Environment - Environmental Code of Practice for Aboveground and Underground Storage Tank Systems Containing Petroleum and Allied Petroleum Products
	Environmental Emergency Regulations (SOR/2003-307)	,
	Interprovincial Movement of Hazardous Waste and Hazardous Recyclable Material Regulations (SOR/2002-301)	Notice with respect to substances in the National Pollutant Release Inventory
	Release and Environmental Emergency Notification Regulations	Canada-Wide Standards for Particulate Matter (PM) and Ozone
	(SOR/2011-90)	Canada-Wide Standards for Petroleum Hydrocarbons (PHC) In Soil
Canada Wildlife Act (1985 w9)		
Species at Risk Act (2002 c.29)		Species at Risk Policies
Canadian Transportation Accident Investigation and Safety Board Act (S.C. 1989, c. 3)	Transportation Safety Board Regulations (SOR/92-446)	
Navigable Waters Protection Act (R.S. 1985 c. N-22)	Navigable Waters Works Regulations (C.R.C., c. 1232)	
	Navigable Waters Bridges Regulations (C.R.C., c. 1231)	
Fisheries Act (R.S.C. c. F-14)	Metal Mining Effluent Regulations (SOR/ 2002-2222)	The Policy for the Management of Fish Habitat
35. (1) No person shall carry on any work, undertaking or activity that	Marine Mammal Regulations (SOR/93-56)	The Fisheries Protection Policy Statement, 2013
results in serious harm to fish that are part of a commercial, recreational or Aboriginal fishery, or to fish that support such a fishery.		Fisheries Productivity Investment Policy: A Proponent's Guide to Offsetting
Projects that have the potential to obstruct fish passage, modify flow or result in the entrainment of fish may also cause serious harm to fish. In these situations, an authorization under Subsection 35(2) is required.		
Proponents are responsible for avoiding and mitigating serious harm to fish that are part of or support commercial, recreational or Aboriginal fisheries. When proponents are unable to completely avoid or mitigate serious harm to fish, their projects will normally require authorization under Subsection 35(2).		
Canada Labour Code (R.S.C., 1985, c. L-2)	Canada Labour Standards Regulations (C.R.C., c. 986)	
	Canada Occupational Health and Safety Regulations (SOR/86 304)	
Territorial Lands Act (R.S. 1985, c. T-7)	Northwest Territories and Nunavut Mining Regulations (C.R.C., c. 1516)	
	Territorial Land Use Regulations (C.R.C. 1524)	



Acts	Regulations	Guidelines
	Territorial Quarrying Regulations (C.R.C. c. 1527)	
Nunavut Waters and Nunavut Surface Rights Tribunal Act (2002, c. 10)	Northwest Territories Waters Regulations (SOR/93/303)	
Nunavut Act (1993 c.28)	Nunavut Archaeological and Paleontological Sites Regulations (SOR/2001-220)	
Nunavut Land Claims Agreement Act (1993, c. 29)		
Territorial – Nunavut		
Environmental Protection Act (RSNWT (Nu) 1988, c E-7)	Spill Contingency Planning and Reporting Regulations (NWT Reg	Guideline on Dust Suppression
	(Nu) 068-93)	Guideline for the General Management of Hazardous Waste in Nunavut
		Environmental Guideline for Waste Asbestos
		Guideline for Industrial Waste Discharges in Nunavut
		Guideline for Industrial Projects on Commissioner's Land
Historical Resources Act (RSNWT (Nu) 1988, c H-3)		
Territorial Parks Act (RSNWT (Nu) 1988, c T-4)	Territorial Parks Regulations (RRNWT (Nu) 1990 c T-13)	
Wildlife Act (RSNWT (Nu) 1988, c W-4)	Wildlife General Regulations (NWT Reg (Nu) 026-92)	
	Wildlife Licenses and Permits Regulations (NWT Reg (Nu) 027-92)	
	Wildlife Management Barren-Ground Caribou Areas Regulations (NWT Reg (Nu) 099-98)	
	Wildlife Management Zones Regulations (RRNWT (Nu) 1990 c W-17)	
	Wildlife Regions Regulations (NWT Reg (Nu) 108-98)	
Commissioner's Land Act (RSNWT 1988, c C-11)	Commissioner's Land Regulations (RRNWT 1990, c C-13)	
Mine Health and Safety Act (SNWT (Nu) 1994, c 25)	Mine Health and Safety Regulations (NWT Reg (Nu) 125-95)	



Table A-2: List of Existing Licenses/Permits for the Project

Permit/License	Туре	Licensor	Approved Ops	Status	Begin of Term	End of Term	Comments
66H/8-02-1	Land Lease	CIRNAC	Whale Tail Pit Haul Road	Active	1-Jan-16	30-Dec-26	
66H/8-01-1	Land Use Lease	CIRNAC	Quarries/eskers along Haul Road, Communication tower, Inug Boat Launch	Active	1-Jan-16	31-Dec-26	
11-HCAA-CA7-00006	Letter of Advice	DFO	Construction at Amaruq Exploration Access Road	Active	14-Mar-16		No end term
16-HCAA-00370	Authorization	DFO	Development of Whale Tail Pit in Whale Tail Lake	Active	23-Jul-18	31-Dec-23	
WL-2019-025	Wildlife Research Permit	GN	Document the presence of terrestrial wildlife and critical habitat areas.	Active	15-May-19	14-May-20	Ongoing renewal
Memorandum of Understanding	Wildlife Research	GN	Participation in the Kivalliq Ungulate Monitoring Program along with the GN.	Active	1-Mar-17	1-Mar-20	Ongoing negotiation
IIBA	Inuit Impact Benefit Agreement	KIA	Whale Tail Inuit Impact Benefit Agreement	Active	15-June-17		End date is Project Termination Date as identified in the Production Lease.
Mine Water Comp Agrmt	Water Compensation Agreement	KIA	Compensation for water consumption at Whale Tail site and any changes in water quality, quantity or flow due to project activities	Active	29-May-18	22-Jul-26	
KVCL314C01	Commercial Lease	KIA	Construction and operations at Whale Tail site as per 2018-2019 Workplan	Active	15-Aug-15	15-Aug-25	Negotiation ongoing for Production Lease
KVRW15F01	Right of Way	KIA	Whale Tail Pit Haul Road (Amaruq Road Lease)	Active	30-Nov-18	30-Nov-28	
KVCA15Q01	Quarry Permit	KIA	Esker 7	Active	21-Aug-19	21-Aug-22	
KVCA15Q02	Quarry Permit	KIA	Eskers 5&6	Active	17-Nov-19	19-Nov-22	
KVCA17Q01	Quarry Permit	KIA	Quarry 1	Active			No more royalties to be paid as Quarry 1 is part of pit footprint
KVCA18Q01	Quarry Permit	KIA	Quarry km 10.5	Active	18-May-18	18-May-23	
	Subsurface Production Lease	NTI	Mining of Whale Tail Pit	Ongoing			Negotiation ongoing with NTI for Lease

Permit/License	Туре	Licensor	Approved Ops	Status	Begin of Term	End of Term	Comments
Project Certificate No.008 – Amendment 1	Project Certificate	NIRB	Approval for the Whale Tail Pit and Haul Road Project to proceed subject to its Terms & Conditions	Active	15-Mar-18		
2BB-MEA1828	Water Licence Type B	NWB	Amaruq Exploration Activities	Active	7-Mar-18	6-Mar-28	
2AM-WTP1830	Water Licence Type A	NWB	Whale Tail Pit Project	Active	29-May-18	27-Mar-30	

CIRNAC = Crown-Indigenous Relations and Northern Affairs Canada (formally Indigenous and Northern Affairs Canada); DFO = Fisheries and Oceans Canada; GN = Government on Nunavut; KIA = Kivalliq Inuit Association; NTI = Nunavut Tunngavik Incorporated; NWB = Nunavut Water Board



Table A-3: Primary Project Approval Requirements

Permit/Approval Legislation	Administering Agency	Project Activity
Conformity Determination NuPPA, Nunavut Agreement (Article 11)	NPC	Project approval – allow project to proceed to screening
Project Certificate NuPPA, Nunavut Agreement (Article 12)	NIRB	Project approval
Inuit Impact and Benefit Agreement Nunavut Agreement (Article 26)	KIA	Project commencement
Mineral Production Lease	NTI	Required for mineral production
Inuit Water Rights Compensation Agreement Nunavut Agreement (Article 20)	KIA	May be required
Water Licence Nunavut Waters and Nunavut Surface Rights Tribunal Act	NWB	Required for water use and waste disposal
Class 1/Class 2 Archaeology Permit Nunavut Archaeological and Paleontological Sites Regulations	GN-CH	Required to conduct archaeology research and to mitigate archaeological sites to allow development to occur
IOL – Commercial Land Use Lease or Right of Way Nunavut Agreement	KIA	Long-term land tenure required for land use on Inuit Owned Lands; land required for infrastructure, roads and activities associated with construction, operations, and closure phases
IOL – Quarry Lease/Permit Nunavut Agreement	KIA	Required for quarrying of material on Inuit Owned Lands during construction, operation and closure
Crown Land – Lease/Land Use Permit Territorial Lands Act Territorial Land Use Regulations	CIRNAC	Required for quarrying of material on Crown land during construction, operation and closure
Approval and/or Exemption Navigable Waters Protection Act (sections 5, 22 and 23)	тс	Construction of works in navigable waters. Prescriptions of Sections 22 and 23 of the Navigable Waters Protection Act will be followed as necessary.
Fisheries Authorization for Harmful Alteration Disruption or Destruction (HADD) of Fish or Fish Habitat Fisheries Act (section 35)	DFO	Required if HADD cannot be avoided; if HADD can be avoided, DFO may provide a letter of advice outlining best management practices
Schedule II Authorization Metal and Diamond Mining Effluent Regulations	ECCC	Required for Schedule II designation.



Permit/Approval Legislation	Administering Agency	Project Activity
Licence for a Factory and Magazine Explosives Act and Regulations	NRCan	Required for construction of explosives factories and magazine(s) and storage of explosives
Permit to Store Detonators Explosives Use Act Mine Health and Safety Act and Regulations	Nunavut Mine Health and Safety Nunavut Workers Compensation Board	Required to store detonators in a magazine
Explosive Use Permit Explosives Use Act Mine Health and Safety Act and Regulations	Nunavut Mine Health and Safety Nunavut Workers Compensation Board	A permit is required to use explosives unless used in accordance with the regulations
Spill Contingency Plan Approval Environmental Protection Act Spill Contingency Planning and Reporting Regulations	GN-DoE	A Spill Contingency Plan must be filed with the Chief Environmental Protection Officer to store fuel in an above-ground facility with a 20,000 L capacity or greater
Wildlife Research Permit Wildlife Act	GN-DoE	Required to conduct some of the wildlife monitoring activities

CIRNAC = Crown-Indigenous Relations and Northern Affairs Canada (formally Indigenous and Northern Affairs Canada); CH: Culture & Heritage; DFO = Fisheries and Oceans Canada; DoE: Department of Environment; GN = Government on Nunavut; KIA = Kivalliq Inuit Association; NRCan = Natural Resources Canada; NTI = Nunavut Tunngavik Incorporated; NWB = Nunavut Water Board; TC = Transport Canada



APPENDIX B – SITE HISTORY

July 2020

Table B-1: Summary of 2003 to 2020 Regulatory History

Date	Activity
March 31, 2003 to May 2016	Refer to the Approved Project (FEIS Volume 2, Appendix 2-C) for history of Project
June 30, 2016	 Submission of the Whale Tail Pit and Haul Road Final Environmental Impact Statement and Type A Water Licence to the Nunavut Impact Review Board (NIRB) and Nunavut Water Board (NWB)
April 27-29 and May 1-2, 2017	NIRB and NWB conduct a joint Technical Meeting and Pre-hearing Conference in Baker Lake
June 8, 2017	NIRB and NWB jointly release a Technical Meeting and Pre-hearing Conference Decision Report
September 19-22, 2017	NIRB Final Hearing held in Baker Lake
September 26-27, 2017	NWB Public Hearing held in Baker Lake
February 15, 2018	Ministers' Acceptance of the NIRB Final Hearing Report for the Whale Tail Pit Project
March 15, 2018	NIRB Project Certificate [No. 008] issued for the Whale Tail Pit Project
July 11, 2018	Minister Approved NWB Type A Water Licence 2AM-WTP1826 for the Whale Tail Pit Project
October 15, 2018	Agnico Eagle notification of Self Assessment to Nunavut Planning Commission for the Whale Tail Pit Expansion
October 16, 2018	NPC Referral to NIRB
October 19, 2018	 NIRB Receipt of Conformity Determination and Information Request for Agnico Eagle Mines Limited's Request for Reconsideration of Whale Tail Pit Project Certificate for the "Whale Tail Expansion" Project Proposal.
December 20, 2018	Submission of the Whale Tail Pit Expansion Final Environmental Impact Statement to the NIRB
May 16, 2019	Submission of the Whale Tail Pit Expansion Type A Water Licence Amendment to the NWB
June 11-13, 2019	NIRB Technical Meeting in Baker Lake
August 26-29, 2019	NIRB Final Hearing held in Baker Lake
October 29-30, 2019	NWB conduct Technical Meeting and Pre-hearing Conference in Baker Lake (Yelllowknife)
January 22, 2020	Ministers' Acceptance of the NIRB Final Hearing Report for the Whale Tail Pit Expansion Project
February 12-13, 2020	NWB Public Hearing held in Baker Lake
February 19, 2020	NIRB Project Certificate [No. 008] Amendment 1 issued for the Whale Tail Pit Project
May 12, 2020	Minister Approved NWB Type A Water Licence Amendment 2AM-WTP1830 for the Whale Tail Pit Project



APPENDIX C – LESSONS LEARNED FROM OTHER PROJECTS

Development	Activity Which Led to Lesson	Lesson Learned	Adaptive Management Result
Ekati, Diavik, and Snap Lake mine sites	Open pit mining	Wildlife injury or mortality may occur by entering the open pit	A rock berm(s) will be constructed around the open pit during the operations stage
Ekati, Diavik, and Snap Lake mine sites	Mine site infrastructure	Wildlife injury or mortality may occur by entering mine site facilities	Disturbed areas will be re-contoured at closure reducing hazards to wildlife
Meadowbank mine site	Landfill located within WRSF	Birds or wildlife injury or mortality by entering the landfill	Landfill will be located within the WRSF and covered at closure reducing hazards to birds and wildlife
	WRSF thermal cover	Thermal cover placement and thermistors installation during operations as progressive reclamation to verify the predicted performance of the cover	Thermal cover will be placed and thermistors will be installed during operations to monitor cover performance and adapt the cover design as needed
Meliadine mine site	Saline water management strategy	Handling brackish and brine groundwater	Brackish and brine water will be managed separately to obtain better treatment results
Ekati and Diavik mines, Back River, Hope Bay, Horizon and Kearl Projects	Fish offsetting multiple accounts analysis	A variety of offsetting methods have been used for major projects in Canada; identifying offsetting options can be a challenge in the North because of the pristine environment	The selected offsetting measure will be a cost- effective method or concept that has been previously approved for developments in Nunavut; the selected offsetting measure will provide gains in fisheries productivity that will exceed losses incurred by the Project

APPENDIX D – GLOSSARY OF TERMS AND DEFINITIONS

Glossary of Terms and Definitions

Term	Definition	
Active layer	The layer of ground above the permafrost which thaws and freezes annually.	
Acid rock drainage (ARD)	Acidic pH rock drainage due to the oxidation of sulphide minerals that includes natural acidic drainage from rock not related to mining activity; an acidic pH is defined as a value less than 6.0.	
Advanced mineral exploration	Any appurtenant undertaking in which the proponent requires a Type A or Type B water licence to carry out the proposed activities.	
Quarries and Esker Sites	Site from where soils and aggregates are obtained for use in earthworks construction.	
Care and maintenance	The status of a mine when it undergoes a temporary closure.	
Closure goal	The guiding statement that provides the vision and purpose of reclamation. Attainment of the closure goal happens when the proponent has satisfied all closure objectives. By its nature, the closure goal is a broad, high-level statement and not directly measurable.	
Closure principles	The four core closure principles are 1) physical stability, 2) chemical stability, 3) no long-term active care requirements, and 4) future use (including aesthetics and values). The principles guide the selection of closure objectives.	
Closure objectives	Statements that describe what the selected closure activities are aiming to achieve; they are guided by the closure principles. Closure objectives are typically specific to project components, are measurable and achievable, and allow for the development of closure criteria.	
Closure options	A set of proposed alternatives for closing and reclaiming each mine component. The closure options are evaluated to determine the selected closure activity, which must be approved by the NWB.	
Closure criteria	Standards that measure the success of selected closure activities in meeting closure objectives. Closure criteria may have a temporal component (e.g., a standard may need to be met for a pre-defined number of years). Closure criteria can be site-specific or adopted from territorial/federal or other standards and can be narrative statements or numerical values.	
Contaminant	1) any physical, chemical, biological or radiological substance in the air, soil, or water that has an adverse effect; and 2) any chemical substance with a concentration that exceeds background levels, or which is no naturally occurring in the environment.	
Effluent	Contact water flows that must be treated before being discharged to the environment.	
Engagement	The communication and outreach activities a proponent undertakes with affected communities and Aboriginal organizations/governments prior to and during the operation of a project, including closure and reclamation phases.	
Environmental Site Assessment (ESA)	Phase I ESA: A review of available information to determine the likelihood of actual or potential environmental impacts. Phase II ESA: An intrusive investigation involving sampling and testing to better define the nature and scope of any environmental impacts.	
Explosives	Gunpowder, blasting powder, nitroglycerine, gun-cotton, dynamite, blasting gelatin, gelignite, fulminate of mercury or of other metals and every other substance made, manufactured or used with a view to produce a violent effect by explosion.	
Kinetic test	A geochemical procedure for characterizing the chemical status of a sample through time during continued exposure to a known set of environmental conditions, such as a humidity cell.	
Landfarm	Infrastructure that uses biological and physical processes to treat (remove contaminants) contaminated soil.	
Land owner	The responsible authority with administrative control and ownership of a type of land classified as crowland, commissioners land or Inuit Owned Land. a. Crown land is land belonging to Her Majesty or in respect of which Government has the power of disposition. In Nunavut, this power rests with Aboriginal Affairs and Northern Development Canada (AANDC). b. Commissions land is land belonging to the Commissioner for the Government of Nunavut; which typically is land within an established municipality administered by a Municipal Corporation and/or the Department of Community Government and Services (CGS)	



July 2020 108

Term	Definition
	 Inuit Owned Land (IOL) are those lands vested in the Designated Inuit Organization (DIO) pursuant the Nunavut Land Claims Agreement. For this Project the DIO is the Kivalliq Inuit Association.
Land use permit	For Crown land a Class A Permit or Class B Permit as required by the Territorial Land Use Regulations SOR/82-217, s.1; SOR/88-169, s.2 administered by AANDC Lands Department. For IOLs- Land Use Licence I, II or III or Commercial Lease I, II, III as defined by the DIO. For Commissioners land - a permit or lease as required by the Municipal Land Administration Policy.
Leachate	Water or other liquid that has washed (leached) from a solid material, such as a layer of soil or water; leachate may contain contaminants.
Long-term active care	A post-closure mine site is in long-term active care when sustained monitoring and maintenance of active facilities is required (e.g., for more than 25 years). This should be avoided whenever possible.
Metal leaching (ML)	The release of a metal from its solid-phase mineral into mine site drainage; described by concentrations in static tests and by metal release rates obtained from kinetic tests.
Passive long-term care	Occasional monitoring coupled with infrequent maintenance or repairs that takes place following reclamation in the post closure phase of the mine site. Many mine sites require ongoing passive care, which can be an acceptable practice.
Ore	Rock that is considered economic according to the parameters used in the ore reserve estimate. Ore will be processed at an existing Meadowbank mineral processing plant after it is mined from the Project open pit.
Overburden	A general term referring to soil and broken rock, lying above ore and mine rock, that can usually be removed without blasting; at mines in soft sedimentary rock like coal, overburden can be synonymous with mine rock.
Potentially acid generating (PAG)	Rock with an NP/AP ratio less than 2 as determined by static tests, as defined by MEND (2009). PAG rock can also be operationally defined based on the results of static testing such as ABA and NAG testing.
Permafrost	Bedrock or soil that maintains a temperature at or below 0° C for a continuous period of two years or more.
Progressive reclamation	Selected closure activities that can be taken at advanced mineral exploration and mine sites before permanent closure. Progressive reclamation takes advantage of cost and operating efficiencies by using the resources available from an operation to reduce the overall reclamation costs incurred. It enhances environmental protection and shortens the timeframe for achieving the closure objectives.
Proponent	Applicant for, or a holder of, a water licence and/or land use permit.
Reclamation	The process of returning a disturbed site to its natural state or which prepares it for other productive uses that prevents or minimizes any adverse effects on the environment or threats to human health and safety.
Reclamation research	Literature reviews, laboratory or pilot-scale tests, engineering studies, and other methods of resolving uncertainties. Proponents conduct reclamation research to answer questions pertaining to environmental risks; the design of reclamation research plans aims to provide data and information which will reduce uncertainties for closure options, selected closure activities, and/or closure criteria.
Remediation	The removal, reduction, or neutralization of substances, wastes, or hazardous material from a site in order to prevent or minimize any adverse effects on the environment and public safety now or in the future.
Risk assessment	Analysis of potential threats and options for mitigation for a given site, component, or condition. Risk assessments consider factors such as risk acceptability, public perception of risk, socio-economic impacts, benefits, and technical feasibility. It forms the basis for risk management.
Salvageable Materials	Decommissioned materials which can be sold or reused elsewhere.
Security deposit	Funds held by the Crown (Aboriginal Affairs and Northern Development Canada) or land owner that can be used in the case of abandonment of an undertaking to reclaim the site or carry out any ongoing measures that may remain to be taken after the abandonment of the undertaking.
Selected closure activity	The closure and reclamation activity chosen from the closure options for each Project component.
Stakeholders	Industry, federal agencies, the territorial government, Aboriginal organizations/governments, land owners, affected communities, and other parties with an interest in the Project.
Talik	Unfrozen ground surrounded by permafrost.



INTERIM CLOSURE AND RECLAMATION PLAN

Term	Definition	
Traditional Knowledge	Accumulative, collective body of knowledge, experience, and values built up by a group of people through generations of living in close contact with nature. It builds upon the historic experiences of a people and adapts to social, economic, environmental, spiritual, and political change.	
Type A water licence	A Type A water licence is required if the use is of a type set out in column 2 of Schedule 2 and satisfies a criterion set out in column 5 in respect of an undertaking set out in column 1 of the Nunavut Water Regulations SOR/2013-69 (Note: despite definition of Type B water licence item a), a Type A licence is the appropriate licence for a use of waters if a Type A licence is required for another use of waters, or a deposit of waste, in respect of the same undertaking.)	
Type B water licence	A Type B water licence required if a. The use is of a type set out in column2 of Schedule 2 and satisfies a criterion set out in column 4 in respect of an undertaking set out in column 1, or b. The use satisfies the criterion set out in paragraph 4(1)(a) but does not satisfy one or more criterion set out in paragraphs 4(1)(b) to (d) of the Nunavut Water Regulations SOR/2013-69	
Waste rock	All unprocessed rock materials that a mining operation produces.	

APPENDIX E – LIST OF ACRONYMS, ABBREVIATIONS, UNITS AND SYMBOLS

Acronym/Abbreviation	Definition
AANDC	Aboriginal Affairs and Northern Development Canada
Agnico Eagle	Agnico Eagle Mines Limited – Meadowbank Division
ARD	Acid Rock Drainage
ANFO	Ammonium Nitrate/Fuel Oil
AWAR	All-weather Access Road
CESCC	Canadian Endangered Species Conservation Council
CFR	Cemented Rock Fill Plant
CRP	Conceptual Closure and Reclamation Plan
CREMP	Core Receiving Environment Monitoring Program
DFO	Fisheries and Oceans Canada
FEIS	Final Environmental Impact Statement
Golder	Golder Associates Ltd.
GN	Government of Nunavut
GSP	Groundwater Storage Pond
HADD	Harmful Alteration Disruption or Destruction
нто	Hunters and Trappers Organizations
INAC	Indian and Northern Affairs Canada
ICRP	Interim Conceptual Closure and Reclamation Plan
IOL	Inuit Owned Land
IQ	Inuit Qaujimajatuqangit
ISQG	Interim Sediment Quality Guidelines
KIA	Kivalliq Inuit Association
LSA	Local Study Area
ML	Metal Leaching
MVLWB	Mackenzie Valley Land and Water Board
NIRB	Nunavut Impact Review Board
NML	Non-Metal Leaching
NPAG	non-Potentially Acid-Generating
NTI	Nunavut Tunngavik Incorporated
NWB	Nunavut Water Board
OS	Overburden Stockpile
O-WTP	Operation Water Treatment Plant
PAG	Potentially Acid-Generating
PEL	Probable effect level
PGA	Horizontal peak ground acceleration
Project	Whale Tail Gold Project
PEL	Probable Effect Level
RSA	Regional Study Area
SNC	SNC-Lavalin
SWSP	Storm Water Storage Pond
TDS	Total Dissolved Solids
TSF	Tailings Storage Facility
TSS	Total Suspended Solids
WRSF	Waste Rock Storage Facility



List of Units and Symbols

ist of Offics and Symbols	T	1	
centimetre	cm	megawatt	MW
cubic centimetre	cm3	metre	m
cubic metre	m³	metres above sea level	masl
Cubic metre per tonne	m³/t	metres per minute	m/min
day	d	metres per second	m/s
days per week	d/wk.	metric ton (tonne)	t
days per year	d/y	milligram	mg
degrees Celsius	°C	milligrams per litre	mg/L
gram	g	millilitre	mL
grams per litre	g/L	millimetre	mm
grams per tonne	g/t	million	М
greater than	> (use only in tables)	Million cubic meters	Mm³
hectare (10 000 m²)	ha	million tonnes	Mt
hour	h (not hr)	month	mo.
hours per day	h/d	parts per billion	ppb
hours per week	h/wk.	parts per million	ppm
hours per year	h/y	percent	%
inch	"(symbol, not ")	pound	lbs.
kilogram	kg	second (time) (not sec)	S
kilograms per cubic metre	kg/m³	square centimetre	cm ²
kilograms per hour	kg/h	square kilometre	km²
kilograms per square metre	kg/m²	square metre	m ²
kilometre	km	Tonnes per day	t/day
kilometres per hour	km/h	Tonnes per cubic metre	t/m³
less than	< (use only in tables)	week	wk.
litre	L	year	У
litres per minute	L/m	watts per square metre per day	W/m²/d¹

APPENDIX F - RECLAIM

SUMMARY OF COSTS

	COMPONENT		LAND	
CAPITAL COSTS	NAME	COST	LIABILITY	WATER LIABILITY
OPEN PIT WT		\$35,345	\$0	\$35,345
OPEN PIT IVR		\$8,401,400	\$0	\$8,401,400
UNDERGROUND MINE		\$786,699	\$241,799	\$544,900
TAILINGS FACILITY		\$0	\$0	\$0
ROCK PILE WT		\$5,932,400	\$2,936,200	\$2,996,200
ROCK PILE IVR		\$3,441,000	\$1,705,500	\$1,735,500
BUILDINGS AND EQUIPMENT		\$3,774,657	\$1,119,742	\$2,654,916
CHEMICALS AND CONTAMINATED SOIL MANAG	SEME	\$899,779	\$384,775	\$515,003
SURFACE AND GROUNDWATER MANAGEMENT		\$6,495,673	-	\$6,495,673
INTERIM CARE AND MAINTENANCE	<u>-</u>	\$947,781		\$947,781
su	BTOTAL: Capital Costs	\$30,714,735	\$6,388,016	\$24,326,719
PE	RCENT OF SUBTOTAL		21%	79%

INDIRECT COSTS		COST	LAND LIABILITY	WATER LIABILITY
MOBILIZATION/DEMOBILIZATION		\$7,401,348	\$1,539,324	\$5,862,024
POST-CLOSURE MONITORING AND MAINTENANCE		\$2,718,710	\$565,434	\$2,153,276
ENGINEERING	5%	\$1,535,737	\$319,401	\$1,216,336
PROJECT MANAGEMENT	5%	\$1,535,737	\$319,401	\$1,216,336
HEALTH AND SAFETY PLANS/MONITORING & QA/QC	1%	\$307,147	\$63,880	\$243,267
BONDING/INSURANCE	1%	\$307,147	\$63,880	\$243,267
CONTINGENCY	20%	\$6,142,947	\$1,277,603	\$4,865,344
MARKET PRICE FACTOR ADJUSTMENT	0%	\$0	\$0	\$0
SUBTOTAL: Indir	ect Costs	\$19,948,773	\$4,148,924	\$15,799,850
TOTAL COSTS		\$50,663,508	\$10,536,940	\$40,126,568

Note: Some of the existing underground workings from Amaruq exploration are covered under this RECLAIM estimate, remaining components are covered under Type B land and water permits

2	Open Pit Name:	Whale Tail Pit			Pit # <u>1</u>			
ACTIVITY/MATERIAL	Notes	Uni	nits Quant	Cost	Unit Cost	% Cost Land	Land Cost	Water Cost
CONTROL ACCESS				•				
Fence			m	#N/A	\$0.00	\$0	\$0	\$0
Signs	Assumed - as per Phase	1 approved RECLAIM ea	ach	20 SH	\$37.08	\$742	\$0	\$742
Berm at crest		oad - as per Phase 1 approved RECLAIM r ach block 5m base, 1 m crest width, 1 m	m3	#N/A	\$0.00	\$0	\$0	\$0
	high, 2H:1V slopes and 3	0m long - as per Phase 1 approved						
Block roads	RECLAIM	r	m3	270 RB1H	\$17.05	\$4,604	\$0	
Other				#N/A	\$0.00	\$0	\$0	\$0
STABILITY STUDY								
Conduct stability and setback study		allo	low	1 EA	\$20,000.00	\$20,000	\$0	\$20,000
STABILIZE SLOPES								
Off-load crest, soil A		r	m3	#N/A	\$0.00	\$0	\$0	\$0
Off-load crest, soil B		r	m3	#N/A	\$0.00	\$0	\$0	\$0
Doze/trim overburden at crest		r	m3	#N/A	\$0.00	\$0	\$0	\$0
Drill & blast pit crest		r	m3	#N/A	\$0.00	\$0	\$0	\$0
Buttress slope		r	m3	#N/A	\$0.00	\$0	\$0	\$0
Other				#N/A	\$0.00	\$0	\$0	\$0
COVER/CONTOUR SLOPES								

Place fill, soil A		m3	#N/A	\$0.00	\$0	\$0	\$0
Place fill, soil B		m3	#N/A	\$0.00	\$0	\$0	\$0
Rip rap		m3	#N/A	\$0.00	\$0	\$0	\$0
Vegetate slopes		ha	#N/A	\$0.00	\$0	\$0	\$0
Vegetate pit floor		ha	#N/A	\$0.00	\$0	\$0	\$0
Other			#N/A	\$0.00	\$0	\$0	\$0
CONSTRUCT DIVERSION DITCHES							
Excavate ditches -soil	covered under Water Management	m3	#N/A	\$0.00	\$0	\$0	\$0
Excavate ditches -rock	· ·	m3	#N/A	\$0.00	\$0	\$0	\$0
Rip rap in channel base		m3	#N/A	\$0.00	\$0	\$0	\$0
CONSTRUCT SPILLWAY							
Formation of the state of the s			*****	***			
Excavate channel		m3	#N/A	\$0.00	\$0	\$0	\$0
Concrete		m3	#N/A	\$0.00	\$0	\$0	\$0
Rip rap		m3	#N/A	\$0.00	\$0	\$0	\$0
Other RECLAIM QUARRIES			#N/A	\$0.00	\$0	\$0	\$0
Signs		m3	#N/A	\$0.00	\$0	\$0	\$0
Berm at crest		m3	#N/A #N/A	\$0.00	\$0 \$0	\$0 \$0	\$0
			#N/A	\$0.00	\$0	\$0	\$0
Barrier to Access Road		m3			\$0 \$0	\$0 \$0	\$0 \$0
Stabilization of quarry walls FLOOD PIT-Capital		m3	#N/A	\$0.00	\$0	\$0	\$0
Remove stationary equipment (sump pumps) and dewatering							
pipeline	from Meadowbank estimate - as per Phase 1 approved RECLAIM	Allow	1 AE	\$10,000.00	\$10,000	\$0	\$10,000
	ironi Meadowbank estimate - as per Phase Tapproved RECLAIM						
Remove dewatering pipeline		m	#N/A #N/A	\$0.00	\$0 \$0	\$0 \$0	\$0 \$0
Remove power lines Construct diversion ditches		each m3	#N/A #N/A	\$0.00 \$0.00	\$0 \$0	\$0 \$0	\$0 \$0
						\$0 \$0	
-Ditch, mat'l A		m3	#N/A	\$0.00	\$0		\$0
-Ditch, mat'l B Construct embankment/dam		m3	#N/A #N/A	\$0.00 \$0.00	\$0 \$0	\$0 \$0	\$0 \$0
Construct embankmen/dam		m3	#N/A	\$0.00	\$0	\$0	\$ 0
		each			\$0	\$0	\$0
Supply/install pump station and piping system (including pumps)	Included in IVR Pit		#N/A	\$0.00			
Supply/install piping system		m	#N/A	\$0.00	\$0	\$0	\$0
Remove pump post-closure		each	#N/A	\$0.00	\$0	\$0	\$0
Remove pipeline post-closure FLOOD PIT-Annual Cost		m	#N/A	\$0.00	\$0	\$0	\$0
	associated cost is included under IVR Pit estimate		#N/A	\$0.00	\$0	\$0	\$0
Operate pumps to flood pit Maintain pump/pipeline	accounts cost is included under 1911 it estimate	each allow	#N/A #N/A	\$0.00	\$0 \$0	\$0 \$0	\$0 \$0
Labour: fuel management, commissioning/decom		\$/h	#N/A	\$0.00	\$0 \$0	\$0 \$0	\$0
Chemical addition, kg/m3 of water		tonne	#N/A #N/A	\$0.00	\$0 \$0	\$0 \$0	\$0 \$0
Chemical addition, kg/ms of water Chemicals, purchase and shipping		tonne	#N/A #N/A	\$0.00	\$0 \$0	\$0 \$0	\$0 \$0
Passive/biological additives		\$/ha	#N/A #N/A	\$0.00	\$0 \$0	\$0 \$0	\$0
Passive additives purchase and shipping		tonne	#N/A	\$0.00	\$0	\$0	\$0
Other- Pump operation cost		m3	#N/A #N/A	\$0.00	\$0 \$0	\$0 \$0	\$0
Other-1 ump operation cost		IIIO		pumping costs	\$0	φυ	φU
Number of years of pump flooding	pits flooding (total period 2026 - 2042) - approximately 16 years	years	Ailluai	pamping costs	90		
Number of years of purify flooding	pilo nooding (total period 2020 = 2042) = approximately 16 years	years	Total	pumping costs	\$0	\$0	\$0
			. Otal	Total	\$35,345	\$0	\$35,345
				% of Total	ψου,υπο	0%	100%
				/0 OI TOtal		0,3	10070

Note: No water purchase is needed for back-flooding

Open Pit Name	: IVR Pit			Pit # <u>2</u>			
ACTIVITY/MATERIAL CONTROL ACCESS	Notes	Units	Quantity Code	Unit Cost	% Cost Land	Land Cost	Water Cost
Fence		m	#N/A	\$0.00	\$0	\$0	\$0
Signs	Assumed As indicated in Section 5.2.2.5 of the ICRP and consistent with the Approved Project, berms will be constructed around the perimeter of the pit at a given setback in accordance with applicable mine regulations and rock mechanics studies conducted for pit stability during the operations stage. Based on above, no additional closure activities have been included in the ICRP for the open pits perimeter; only monitoring of the existing	each	15 SH	\$37.08	\$556	\$0	\$556
Berm at crest	berms will be carried out (Section 5.2.2.4 of the ICRP).	m3	#N/A	\$0.00	\$0	\$0	\$0
Block roads Other	Assumed: 4 entrances, each block 5m base, 1 m crest width, 1 m high, 2H:1V slopes and 30m long	m3	360 RB1H #N/A	\$17.05 \$0.00	\$6,138 \$0	\$0 \$0	\$6,138 \$0
STABILITY STUDY			#N/A	\$0.00	\$0	\$0	\$0
Conduct stability and setback study		allow	1 EA	\$20,000.00	\$20,000	\$0	\$20,000
STABILIZE SLOPES Off-load crest, soil A			//51/6	***	\$0	\$0	\$0
Off-load crest, soil A Off-load crest, soil B		m3 m3	#N/A #N/A	\$0.00 \$0.00	\$0 \$0	\$0	\$0
Doze/trim overburden at crest	Exposed pit walls (above flooded water level) will be mined at flatter slopes that can support cover placement - this will be an operations	m3	#N/A	\$0.00	\$0	\$0	\$0
Drill & blast pit crest	cost, not closure	m3	#N/A	\$0.00	\$0	\$0	\$0
Buttress slope		m3	#N/A	\$0.00	\$0 \$0	\$0	\$0
Other COVER/CONTOUR SLOPES		m3	#N/A	\$0.00	\$0	\$0	\$0
	As indicated in Section 5.2.2.4 of the ICRP, the water quality modelling has determined that, due to arenic leaching from the lithologies in the IVR PIt high walls, rehabilitation of the exposed walls is needed to meet the water quality criteria. The exposed walls above the final water level (i.e., above 15.3 5 masl) will be mined at a flatter angle so that they can be covered with overburden after closure. Erosion protection will be placed over the cover. The above has also been discussed in the Technical Comment responses and has been circulated to CIRNACIKWIA. One meter overburden cover will be placed on the exposed pit walls. The volume used in the cost estimate is e-exposed area above 153.5						
Place and compact overburden cover Geotextile	masl (67600 m²) x 1 m.	m3	67600 SB3L 67600 GSTL	\$5.10	\$344,760 \$232,544	\$0	\$344,760
Rip rap	Assumed placement of 0.3 m of rip rap	m2 m3	20280 RR1L	\$3.44 \$13.50	\$232,544	\$0 \$0	\$232,544 \$273,780
Vegetate slopes		ha	#N/A	\$0.00	\$0	\$0	\$0
Vegetate pit floor		ha	#N/A	\$0.00	\$0	\$0	\$0
Other CONSTRUCT DIVERSION DITCHES			#N/A	\$0.00	\$0	\$0	\$0
Excavate ditches -soil		m3	#N/A	\$0.00	\$0	\$0	\$0
Excavate ditches -rock		m3	#N/A	\$0.00	\$0	\$0	\$0
Rip rap in channel base		m3	#N/A	\$0.00	\$0	\$0	\$0
CONSTRUCT SPILLWAY							
Excavate channel		m3	#N/A	\$0.00	\$0	\$0	\$0
Concrete Rip rap		m3 m3	#N/A #N/A	\$0.00 \$0.00	\$0 \$0	\$0 \$0	\$0 \$0
Other		IIIO	#N/A	\$0.00	\$0	\$0	\$0
RECLAIM QUARRIES							
Signs Berm at crest		m3 m3	#N/A #N/A	\$0.00 \$0.00	\$0 \$0	\$0 \$0	\$0 \$0
Barrier to Access Road		m3	#N/A	\$0.00	\$0	\$0	\$0
Stabilization of quarry walls		m3	#N/A	\$0.00	\$0	\$0	\$0
FLOOD PIT-Capital Remove stationary equipment (sump pumps) and dewatering							
pipeline	from Meadowbank estimate	Allow	1 AE	\$10,000.00	\$10,000	\$0	\$10,000
Remove dewatering pipeline		m	#N/A	\$0.00	\$0	\$0	\$0
Remove power lines Construct diversion ditches		each m3	#N/A #N/A	\$0.00 \$0.00	\$0 \$0	\$0 \$0	\$0 \$0
-Ditch, mat'l A		m3	#N/A	\$0.00	\$0	\$0	\$0
-Ditch, mat'l B		m3 m3	#N/A #N/A	\$0.00 \$0.00	\$0 \$0	\$0 \$0	\$0 \$0
Construct embankment/dam Supply/install pump station and piping system (including pumps)	This allowance is to supply/install the pumping and piping system to flood both pits. As indicated in Section 5.2.2.5 of the ICRP, the dewatered Whale Tail Pit and IVR Pit area will be filled with a combination of natural runoff and contact water from the entire site and water pumped from Whale Tail Lake (South Basin). Pump sizing for flooding and a more accurate estimate for the duration of flooding will be established during the detailed design phase of the Project to optimize pumping costs and to reduce potential impacts to Mammoth Lake as also indicated in Section 5.2.5 of the ICRP.	each	1 AE	\$800,000.00	\$800,000	\$0	\$800,000
Relocate pipeline system	allowance to relocate system from U/G flooding to IVR Pit flooding	Allow	1 AE	\$75,000.00	\$75,000	\$0	\$75,000
Remove pump post-closure		each	#N/A #N/A	\$0.00	\$0 \$0	\$0 \$0	\$0
Remove pipeline post-closure FLOOD PIT-Annual Cost		m	#N/A	\$0.00	\$0	\$0	\$0
Operate pumps to flood pit	Average annual pumping - 53,856,637 m3 over 17 years	m3	3,254,227 POCL	\$0.12	\$390,507	\$0	\$390,507
Maintain pump/pipeline		allow	#N/A	\$0.00	\$0	\$0	\$0
Labour: fuel management, commissioning/decom Chemical addition, kg/m3 of water	water used to flood mine workings, no treatment required	\$/h tonne	#N/A #N/A	\$0.00 \$0.00	\$0 \$0	\$0 \$0	\$0 \$0
Chemicals, purchase and shipping	2 1	tonne	#N/A	\$0.00	\$0	\$0	\$0
Passive/biological additives		\$/ha	#N/A	\$0.00	\$0	\$0	\$0
Passive additives purchase and shipping Other- Pump operation cost		tonne m3	#N/A #N/A	\$0.00 \$0.00	\$0 \$0	\$0 \$0	\$0 \$0
Garde 1 drip operation code				al pumping costs	\$390,507	φU	\$0
Number of years of pump flooding	pits flooding (total period 2026 - 2042) - approximately 16 years	years	17				
			Tota	l pumping costs Total	\$6,638,622 \$8,401,400	\$0 \$0	\$6,638,622 \$8,401,400
				% of Total	20, 101, 100	0%	100%
				_			

Note: No water purchase is needed for back-flooding

Reclaim 7.0 Project: 2019-12-20

	e Whale Tail and IVR			UG Mine #				
ACTIVITY/MATERIAL	Notes	Unit	Cost Qty Code	Unit Cost		% Land	Land Cost	Water Cost
CONTROL ACCESS								
Fence		m	#N/A	\$0.00	\$0		\$0	\$1
Signs		each	#N/A	\$0.00	\$0		\$0	\$0
Block roads		m3	#N/A	\$0.00	\$0		\$0	\$0
Berm		m3	#N/A	\$0.00	\$0		\$0	\$0
Concrete wall in portals	Annual Fundamental NAMP Materilliance 2000 MEA4 020	m3	#N/A	\$0.00	\$0		\$0	\$0
Backfill portal	as per Amaruq Exploration NWB Water Licence 2BB-MEA1828 Fill box cut with ore and cover with NPAG waste rock	m3	12,000 POR	\$30.00	\$360,000		\$0	\$360,000
Cap raise WT# 1	as per Amaruq Exploration NWB Water Licence 2BB-MEA1828	each	1 MBK	\$79,590.60	\$79,591	100%	\$79,591	\$(
Cap raise WT #2	as per Amaruq Exploration NWB Water Licence 2BB-MEA1828	each	1 MBK	\$79,590.60		100%	\$79,591	\$0
	Ventilation shaft IVR #1 - area assumed (21 m²)							
	The raise will be capped with reinforced concrete plug constructed at Meadowbank and transported to site via flat bed truck (as indicated below). It was assumed that ore-cast concrete slabs will be constructed at Meadowbank. As indicated below, a	m2	21 SRL	\$645.00	\$13,545	100%	\$13,545	\$0
Cap Raise IVR #1	total of 10 hours were included for the transportation of the caps (IVR # 1 and #2) to site including load and.unload (2 hours were included for transportation).							
Cap Raise IVR #1	Area preparation for capping	ha	0.01 SCFYL	\$4,300.00	\$43	100%	\$43	\$0
Cap Raise IVR #1	Drilling for rebar dowels installation (drilling equipment included under Cap raises WT#1 and WT#2 above)	hr	8 lab-sH	\$49.60	\$397	100%	\$397	\$0
Cap Raise IVR #1	Cast and place concrete including rebar dowels installation	m3	10 CSFS	\$1,000.00	\$10,000	100%	\$10,000	so
Oup Maise Wit #1	Ventilation shaft IVR #2 - area assumed (21 m²)	1110	10 03F3	\$1,000.00	\$10,000	100 /6	\$10,000	φι
	The raise will be capped with reinforced concrete plug constructed at Meadowbank							
	and transported to site via flat bed truck (as indicated below). It was assumed that pre-cast concrete slabs will be constructed at Meadowbank. As indicated below, a total of 10 hours were included for the transportation of the caps (WR # 1 and #2) to	m2	21 SRL	\$645.00	\$13,545	100%	\$13,545	\$0
Cap shaft IVR #2	site including load and unload (2 hours were included for transportation).							
Cap Raise IVR #2	Area preparation for capping	ha	0.01 SCFYL	\$4,300.00	\$43	100%	\$43	\$0
	Drilling for rebar dowels installation (drilling equipment included under Cap raises	hr	8 lab-sH	\$49.60	\$397	100%	\$397	\$0
Cap Raise IVR #2 Cap Raise IVR #2	WT#1 and WT#2 above)		10 CSFS	\$1,000,00	\$10,000		\$10,000	\$0
Remove temporary main ventilation system	Cast and place concrete including rebar dowels installation at exploration ramp/portal	m3 LS	10 CSFS 1 AE	\$10,000.00			\$10,000	\$0
romoto temporary main tomación bystom	assumed that concrete caps will be constructed at Meadowbank and			\$10,000.00	\$10,000		\$10,000	•
Cap raises transportation to site via flat bed truck	transported to site including load and unload	hours	10 hiabL	\$155.00	\$1,550	100%	\$1,550	\$0
Backfill adits		m3	#N/A	\$0.00	\$0		\$0	\$0
Backfill open stope		m3	#N/A	\$0.00	\$0		\$0	\$0
Concrete cap over open stope		m3	#N/A	\$0.00	\$0		\$0	\$0
Other			#N/A	\$0.00	\$0		\$0	\$0
REMOVE HAZARDOUS MATERIALS - they will be managed on an a	ongoing basis and consequently, there will be relatively little accumulation of these mat	ariale on-eita	at closure					
		bildia oli-alto	at oloouro					
Remove hazardous materials (fluids, batteries, etc.) and stockpile				*40.00	67.050	500/	00.500	80 500
Remove hazardous materials (fluids, batteries, etc.) and stockpile them on surface, U/G labor	allowance for six shifts - 2 people	manhours	144 mechL	\$49.00 \$31.00	\$7,056 \$2,076	50%	\$3,528 \$1,488	
Remove hazardous materials (fluids, batteries, etc.) and stockpile them on surface, U/G labor Remove contaminated soils, U/G labor				\$49.00 \$31.00 \$175.00	\$7,056 \$2,976 \$8.400	50% 50% 50%	\$3,528 \$1,488 \$4,200	\$1,488
Remove hazardous materials (fluids, batteries, etc.) and stockpile them on surface, U/G labor	allowance for six shifts - 2 people allowance for four shifts with 2 laborers allowance for four shifts with loader, including operator and fuel soils suitable for remediation in the Whale Tail landfarm will be sent to this facility for remediation - assumed. A LS of \$10,000 was provided in the previous RECLAMI. In this version the allowance of \$10,000 is presented in terms of volume	manhours manhours	144 mechL 96 lab-us	\$31.00	\$2,976	50%	\$1,488	\$1,488
Remove hazardous materials (fluids, batteries, etc.) and stockpile them on surface, U/G labor Remove contaminated soils, U/G labor	allowance for six shifts - 2 people allowance for four shifts with 2 laborers allowance for four shifts with 2 laborers allowance for four shifts with loader, including operator and fuel soils suitable for remediation in the Whale Tall landfarm will be sent to this facility for remediation - assumed. ALS of \$10,000 was provided in the previous RECLAIM. In his version the allowance of \$10,000 is presented in terms of volume to address CIRNAC's question. The unit rate used in the estimate is from RECLAIM which is representative of the local market.	manhours manhours	144 mechL 96 lab-us	\$31.00	\$2,976	50% 50%	\$1,488	\$1,488 \$4,200
Remove hazardous materials (fluids, batteries, etc.) and stockpile them on surface, U/G labor Remove contaminated soils, U/G labor Remove contaminated soils, equipment Disposal of contaminated soils	allowance for six shifts -2 people allowance for four shifts with 2 laborers allowance for four shifts with 2 laborers allowance for four shifts with loader, including operator and fuel soils suitable for remediation in the Whale Tail landfarm will be sent to this facility for remediation - assumed. ALS of \$10,000 was provided in the previous RECLAIM. In this version the allowance of \$10,000 is presented in terms of volume to address CIRNAC's question. The unit rate used in the estimate is from RECLAIM	manhours manhours hours	144 mechL 96 lab-us 48 load-sl	\$31.00 \$175.00	\$2,976 \$8,400	50% 50%	\$1,488 \$4,200	\$3,528 \$1,488 \$4,200 \$5,000
Remove hazardous materials (fluids, batteries, etc.) and stockpile them on surface, U/G labor Remove contaminated soils, U/G labor Remove contaminated soils, equipment Disposal of contaminated soils Removal of remediated soils Waste oils	allowance for six shifts - 2 people allowance for four shifts with 2 laborers allowance for four shifts with 2 laborers allowance for four shifts with loader, including operator and fuel soils suitable for remediation in the Whale Tail landfarm will be sent to this facility for remediation in the Whale Tail landfarm will be sent to this facility for remediation - assumed. A LS of \$10,000 was provided in the previous RECLAMI. In this version the allowance of \$10,000 is presented in terms of volume to address CIRNAC's question. The unit rate used in the estimate is from RECLAMI which is representative of the local market.	manhours manhours hours	144 mechL 96 lab-us 48 load-sl 213 CSRL 213 SB3L 1,000 ORL	\$31.00 \$175.00 \$47.00 \$5.10 \$0.43	\$2,976 \$8,400 \$10,000	50% 50% 50%	\$1,488 \$4,200 \$5,000	\$1,488 \$4,200 \$5,000 \$543
Remove hazardous materials (fluids, batteries, etc.) and stockpile them on surface, U/G labor Remove contaminated soils, U/G labor Remove contaminated soils, equipment Disposal of contaminated soils Removal of remediated soils Waste oils Unused fuel	allowance for six shifts - 2 people allowance for four shifts with 2 laborers allowance for four shifts with 12 laborers allowance for four shifts with bader, including operator and fuel soils suitable for remediation in the Whale Tail landfarm will be sent to this facility for remediation - assumed. A LS of \$10,000 was provided in the previous RECLAIM. In this version the allowance of \$10,000 is presented in terms of volume to address CRNAC's question. The unit rate used in the estimate is from RECLAIM which is representative of the local market. removal of remediated soils from Whale Tail landfarm - remediated soils to be used for reclamation activities. Burn at on-site incinerator - allowance assumed to be used for the reclamation of other project components	manhours manhours hours m3 itre litre	144 mechL 96 lab-us 48 load-sl 213 CSRL 213 SB3L 1,000 ORL ORL	\$31.00 \$175.00 \$47.00 \$5.10 \$0.43 \$0.43	\$2,976 \$8,400 \$10,000 \$1,085 \$430 \$0	50% 50% 50% 50%	\$1,488 \$4,200 \$5,000 \$543 \$215 \$0	\$1,488 \$4,200 \$5,000 \$543 \$215 \$0
Remove hazardous materials (fluids, batteries, etc.) and stockpile them on surface, U/G labor Remove contaminated soils, U/G labor Remove contaminated soils, equipment Disposal of contaminated soils Removal of remediated soils Waste oils	allowance for six shifts - 2 people allowance for four shifts with 2 laborers allowance for four shifts with 12 laborers allowance for four shifts with 18 laborers allowance for four shifts with lader; including operator and fuel soils suitable for remediation - assured. A LS of \$10,000 was provided in the previous RECLAIM. In this version the allowance of \$10,000 is presented in terms of volume to address CRNAC's question. The unit rate used in the estimate is from RECLAIM which is representative of the local market. removal of remediated soils from Whale Tail landfarm - remediated soils to be used for reclamation activities. Burn at on-site incinerator - allowance assumed to be used for the reclamation of other project components includes fee and transportation to be removed for disposal by licensed handler - allowance. A LS of \$10,000 was	manhours manhours hours m3 m3 litre	144 mechL 96 lab-us 48 load-sl 213 CSRL 213 SB3L 1,000 ORL	\$31.00 \$175.00 \$47.00 \$5.10 \$0.43	\$2,976 \$8,400 \$10,000 \$1,085 \$430	50% 50% 50%	\$1,488 \$4,200 \$5,000 \$543 \$215	\$1,488 \$4,200
Remove hazardous materials (fluids, batteries, etc.) and stockpile them on surface, U/O labor Remove contaminated soils, U/G labor Remove contaminated soils, equipment Disposal of contaminated soils Removal of remediated soils Waste oils Unused fuel Waste batteries	allowance for six shifts - 2 people allowance for four shifts with 2 laborers allowance for four shifts with 1 laborers allowance for four shifts with bader, including operator and fuel soils suitable for remediation in the Whale Tail landfarm will be sent to this facility for remediation - assumed. A LS of \$10,000 is provided in the previous RECLAIM. In this version the allowance of \$10,000 is presented in terms of volume to address CIRNAC's question. The unit rate used in the estimate is from RECLAIM which is representative of the local market. removal of remediated soils from Whale Tail landfarm - remediated soils to be used for reclamation activities. Burn at on-site incinerator - allowance assumed to be used for the reclamation of other project components includes fee and transportation to be removed for disposal by licensed handler - allowance. A LS of \$10,000 is provided in the previous RECLAIM. In this version the allowance of \$10,000 is presented in terms of volume to address CIRNAC's question. The unit rate used in	manhours manhours hours m3 itre litre	144 mechL 96 lab-us 48 load-sl 213 CSRL 213 SB3L 1,000 ORL ORL	\$31.00 \$175.00 \$47.00 \$5.10 \$0.43 \$0.43	\$2,976 \$8,400 \$10,000 \$1,085 \$430 \$0	50% 50% 50% 50%	\$1,488 \$4,200 \$5,000 \$543 \$215 \$0	\$1,488 \$4,200 \$5,000 \$542 \$215 \$0
Remove hazardous materials (fluids, batteries, etc.) and stockpile them on surface, U/G labor Remove contaminated soils, U/G labor Remove contaminated soils, equipment Disposal of contaminated soils Removal of remediated soils Waste oils Unused fuel Waste batteries Disposal of hazardous materials and soils contaminated with heavy hydrocarbons	allowance for six shifts - 2 people allowance for four shifts with 2 laborers allowance for four shifts with loader, including operator and fuel soils suitable for remediation in the Whale Tail landfarm will be sent to this facility for remediation in the Whale Tail landfarm will be sent to this facility for remediation - assumed. A LS of \$10,000 was provided in the previous RECLAMM in this version the allowance of \$10,000 is presented in terms of volume to address CIRNAC's question. The unit rate used in the estimate is from RECLAMM which is representative of the local market. removal of remediated soils from Whale Tail landfarm - remediated soils to be used for reclamation activities Burn at on-site incinerator - allowance assumed to be used for the reclamation of other project components includes fee and transportation to be removed for disposal by licensed handler - allowance. A LS of \$10,000 was provided in the previous RECLAMM. In this version the allowance of \$10,000 is	manhours manhours hours m3 itre litre	144 mechL 96 lab-us 48 load-sl 213 CSRL 213 SB3L 1,000 ORL ORL 500 PCRH	\$31.00 \$175.00 \$47.00 \$5.10 \$0.43 \$0.43	\$2,976 \$8,400 \$10,000 \$1,085 \$430 \$0	50% 50% 50% 50%	\$1,488 \$4,200 \$5,000 \$543 \$215 \$0	\$1,488 \$4,200 \$5,000 \$543 \$218 \$0 \$625
Remove hazardous materials (fluids, batteries, etc.) and stockpile them on surface, U/G labor Remove contaminated soils, U/G labor Remove contaminated soils, equipment Disposal of contaminated soils Removal of remediated soils Waste oils Unused fuel Waste batteries Disposal of hazardous materials and soils contaminated with heavy hydrocarbons Remove/decontam, stationary & elect. equip	allowance for six shifts - 2 people allowance for four shifts with 2 laborers allowance for four shifts with 1 laborers allowance for four shifts with 1 laborer, including operator and fuel soils suitable for remediation in the Whale Tail landfarm will be sent to this facility for remediation - assumed. A.L.S. of \$10,000 was provided in the previous RECLAM, in this version the allowance of \$10,000 is presented in terms of volume to address CRNAC's question. The until rate used in the estimate is from RECLAM which is representative of the local market. removal of remediated soils from Whale Tail landfarm - remediated soils to be used for reclamation activities. Burn at on-site incinerator - allowance assumed to be used for the reclamation of other project components includes fee and transportation to be removed for disposal by licensed handler - allowance. A.L.S. of \$10,000 is presented in terms of volume to address CIRNAC's question. The unit rate used in the estimate is as per chemicals tab for same activity. The assumed volume of 85 m² corresponds to 30% of light fraction.	manhours manhours hours hours m3 m3 itte litre kg m3 each	144 mechL 96 lab-us 48 load-sl 213 CSRL 213 SB3L 1,000 ORL 500 PCRH	\$31.00 \$175.00 \$47.00 \$5.10 \$0.43 \$0.43 \$2.50 \$5.50 \$0.00	\$2,976 \$8,400 \$10,000 \$1,085 \$430 \$1,250 \$10,000 \$0	50% 50% 50% 50% 50%	\$1,488 \$4,200 \$5,000 \$543 \$215 \$0 \$625 \$5,000 \$0	\$1,488 \$4,200 \$5,000 \$54 \$218 \$628 \$5,000 \$6
Remove hazardous materials (fluids, batteries, etc.) and stockpile them on surface, U/G labor Remove contaminated soils, U/G labor Remove contaminated soils, equipment Disposal of contaminated soils Removal of remediated soils Waste oils Unused fuel Waste batteries Disposal of hazardous materials and soils contaminated with heavy hydrocarbons	allowance for six shifts - 2 people allowance for four shifts with 2 labores allowance for four shifts with 10 labores allowance for four shifts with loader, including operator and fuel soils suitable for remediation in the Whale Tail landfarm will be sent to this facility for remediation in the Whale Tail landfarm will be sent to this facility for remediation - assumed. A LS of \$10,000 was provided in the previous RECLAIM. In this version the allowance of \$10,000 is presented in terms of volume to address CIRNAC's question. The unit rate used in the estimate is from RECLAIM which is representative of the local market. removal of remediated soils from Whale Tail landfarm - remediated soils to be used for reclamation activities. Burn at on-site incinerator - allowance assumed to be used for the reclamation of other project components includes fee and transportation to be removed for disposal by licensed handler - allowance. A LS of \$10,000 was provided in the previous RECLAIM. In this version the allowance of \$10,000 is presented in terms of volume to address CIRNAC's question. The unit rate used in the estimate is as per chemicals tab for same activity. The assumed volume of 65 m² corresponds to 30% of light fraction.	manhours hours manhours hours ma ma ma ilite litre kg	144 mechL 96 lab-us 48 load-sl 213 CSRL 213 SB3L 1,000 ORL ORL 500 PCRH	\$31.00 \$175.00 \$47.00 \$5.10 \$0.43 \$0.43 \$2.50	\$2,976 \$8,400 \$10,000 \$1,085 \$430 \$1,250	50% 50% 50% 50% 50%	\$1,488 \$4,200 \$5,000 \$543 \$215 \$0 \$625	\$1,488 \$4,200 \$5,000 \$54 \$218 \$628 \$5,000 \$6
Remove hazardous materials (fluids, batteries, etc.) and stockpile them on surface, U/O labor Remove contaminated soils, U/G labor Remove contaminated soils, equipment Disposal of contaminated soils Removal of remediated soils Waste oils Unused fuel Waste batteries Disposal of hazardous materials and soils contaminated with heavy hydrocarbons Remove/decontam, stationary & elect. equip Remove/decontam, mobile equipment Remove mics. haz mat & explosives	allowance for six shifts - 2 people allowance for four shifts with 2 laborers allowance for four shifts with 1 laborers allowance for four shifts with bader, including operator and fuel soils suitable for remediation in the Whale Tail landfarm will be sent to this facility for remediation - assumed. A LS of \$10,000 iss provided in the previous RECLAIM. In this version the allowance of \$10,000 is presented in terms of volume to address CIRNAC's question. The unit rate used in the estimate is from RECLAIM which is representative of the local market. removal of remediated soils from Whale Tail landfarm - remediated soils to be used for reclamation activities. Burn at on-site incinerator - allowance assumed to be used for the reclamation of other project components includes fee and transportation to be removed for disposal by licensed handler - allowance. A LS of \$10,000 is presented in the remot volume to address CIRNAC's question. The unit rate used in the estimate is as per chemicals tab for same activity. The assumed volume of 65 m² corresponds to 30% of light fraction.	manhours manhours hours m3 m3 litre kg m3 each each kg	144 mechL 96 lab-us 48 load-sl 213 CSRL 213 SB3L 1,000 ORL 500 PCRH 65 AE #N/A #N/A #N/A	\$31.00 \$175.00 \$47.00 \$5.10 \$0.43 \$0.43 \$2.50 \$0.00 \$0.00 \$0.00 \$0.00	\$2,976 \$8,400 \$10,000 \$1,085 \$430 \$0 \$1,250 \$10,000 \$0 \$0 \$0	50% 50% 50% 50% 50%	\$1,488 \$4,200 \$5,000 \$543 \$215 \$0 \$625 \$5,000 \$0 \$0 \$0 \$0	\$1,488 \$4,200 \$5,000 \$542 \$218 \$0 \$625 \$5,000 \$0 \$5,000
Remove hazardous materials (fluids, batteries, etc.) and stockpile them on surface, U/G labor Remove contaminated soils, U/G labor Remove contaminated soils, equipment Disposal of contaminated soils Removal of remediated soils Waste oils Unused fuel Waste batteries Disposal of hazardous materials and soils contaminated with heavy hydrocarbons Remove/decontam. stationary & elect. equip Remove/decontam. mobile equipment Remove misc. haz. mat & explosives Other	allowance for six shifts - 2 people allowance for four shifts with 2 laborers allowance for four shifts with 2 laborers allowance for four shifts with loader, including operator and fuel soils suitable for remediation in the Whale Tall landfarm will be sent to this facility for remediation - assumed. ALS of \$10,000 was provided in the previous RECLAIM. In this version the allowance of \$10,000 is presented in terms of volume to address CIRNAC's question. The unit rate used in the estimate is from RECLAIM which is representative of the local market. removal of remediated soils from Whale Tail landfarm - remediated soils to be used for reclamation activities. Burn at on-site incinerator - allowance assumed to be used for the reclamation of other project components includes fee and transportation to be removed for disposal by licensed handler - allowance. ALS of \$10,000 was provided in the previous RECLAIM. In this version the allowance of \$10,000 is presented in terms of volume to address CIRNAC's question. The unit rate used in the estimate is as per chemicals tab for same activity. The assumed volume of 65 m² corresponds to 30% of light fraction.	manhours manhours hours m3 m3 litre litre kg m3 each each	144 mechL 96 lab-us 48 load-sl 213 CSRL 213 SB3L 1,000 ORL ORL 500 PCRH	\$31.00 \$175.00 \$47.00 \$5.10 \$0.43 \$0.43 \$2.50 \$155.00 \$0.00 \$0.00	\$2,976 \$8,400 \$10,000 \$1,085 \$430 \$0 \$1,250 \$10,000 \$0 \$0	50% 50% 50% 50% 50%	\$1,488 \$4,200 \$5,000 \$543 \$215 \$0 \$625 \$5,000 \$0	\$1,488 \$4,200 \$5,000 \$542 \$218 \$0 \$625 \$5,000 \$0 \$5,000
Remove hazardous materials (fluids, batteries, etc.) and stockpile them on surface, U/G labor Remove contaminated soils, U/G labor Remove contaminated soils, equipment Disposal of contaminated soils Removal of remediated soils Waste oils Unused fuel Waste batteries Disposal of hazardous materials and soils contaminated with heavy hydrocarbons Remove/decontam. stationary & elect. equip Remove (decontam. mobile equipment Remove misc. haz. mat & explosives Other INSTALL BULKHEADS - not required	allowance for six shifts - 2 people allowance for four shifts with 2 laborers allowance for four shifts with 1 laborers allowance for four shifts with bader, including operator and fuel soils suitable for remediation in the Whale Tail landfarm will be sent to this facility for remediation - assumed. A LS of \$10,000 iss provided in the previous RECLAIM. In this version the allowance of \$10,000 is presented in terms of volume to address CIRNAC's question. The unit rate used in the estimate is from RECLAIM which is representative of the local market. removal of remediated soils from Whale Tail landfarm - remediated soils to be used for reclamation activities. Burn at on-site incinerator - allowance assumed to be used for the reclamation of other project components includes fee and transportation to be removed for disposal by licensed handler - allowance. A LS of \$10,000 is presented in the remot volume to address CIRNAC's question. The unit rate used in the estimate is as per chemicals tab for same activity. The assumed volume of 65 m² corresponds to 30% of light fraction.	manhours manhours hours m3 m3 iltre litre kg m3 each each kg LS	144 mechL 96 lab-us 48 load-sl 213 CSRL 213 SB3L 1,000 ORL ORL 500 PCRH 65 AE #N/A #N/A #N/A	\$31.00 \$175.00 \$47.00 \$5.10 \$0.43 \$0.43 \$2.50 \$0.00 \$0.00 \$0.00 \$5.000 \$5.000.00	\$2,976 \$8.400 \$10,000 \$1,085 \$430 \$0 \$1,250 \$10,000 \$0 \$5,000	50% 50% 50% 50% 50%	\$1,488 \$4,200 \$5,000 \$543 \$215 \$0 \$625 \$5,000 \$0 \$0 \$2,500	\$1,488 \$4,200 \$5,000 \$543 \$216 \$625 \$5,000 \$0 \$0 \$2,500
Remove hazardous materials (fluids, batteries, etc.) and stockpile them on surface, U/G labor Remove contaminated soils, U/G labor Remove contaminated soils, equipment Disposal of contaminated soils Removal of remediated soils Waste oils Unused fuel Waste batteries Disposal of hazardous materials and soils contaminated with heavy hydrocarbons Remove/decontam. stationary & elect. equip Remove/decontam. mobile equipment Remove insc. haz. mat & explosives Other INSTALL BULKHEADS - not required Bulkheads to control water flow	allowance for six shifts - 2 people allowance for four shifts with 2 laborers allowance for four shifts with 1 laborers allowance for four shifts with bader, including operator and fuel soils suitable for remediation in the Whale Tail landfarm will be sent to this facility for remediation - assumed. A LS of \$10,000 iss provided in the previous RECLAIM. In this version the allowance of \$10,000 is presented in terms of volume to address CIRNAC's question. The unit rate used in the estimate is from RECLAIM which is representative of the local market. removal of remediated soils from Whale Tail landfarm - remediated soils to be used for reclamation activities. Burn at on-site incinerator - allowance assumed to be used for the reclamation of other project components includes fee and transportation to be removed for disposal by licensed handler - allowance. A LS of \$10,000 is presented in the remot volume to address CIRNAC's question. The unit rate used in the estimate is as per chemicals tab for same activity. The assumed volume of 65 m² corresponds to 30% of light fraction.	manhours manhours hours hours hours hours manhours hours manhours manhours manhours hours little little kg manhours kg LS each each kg LS each	144 mechL 96 lab-us 48 load-sl 213 CSRL 213 SB3L 1,000 ORL 500 PCRH 65 AE #N/A #N/A 1 AE	\$31.00 \$175.00 \$47.00 \$5.10 \$0.43 \$0.43 \$2.50 \$0.00 \$0.00 \$0.00 \$0.00 \$5,000.00	\$10,000 \$1,000 \$1,000 \$1,000 \$1,000 \$1,250 \$10,000 \$0 \$5,000	50% 50% 50% 50% 50%	\$1,488 \$4,200 \$5,000 \$543 \$215 \$0 \$625 \$5,000 \$0 \$2,500	\$1,488 \$4,200 \$5,000 \$543 \$215 \$625 \$5,000 \$0 \$2,500
Remove hazardous materials (fluids, batteries, etc.) and stockpile them on surface, U/G labor Remove contaminated soils, U/G labor Remove contaminated soils, equipment Disposal of contaminated soils Removal of remediated soils Waste oils Unused fuel Waste batteries Disposal of hazardous materials and soils contaminated with heavy hydrocarbons Remove/decontam. stationary & elect. equip Remove/decontam. mobile equipment Remove misc. haz mat & explosives Other INSTALL BULKHEADS - not required Bulkheads to control water flow Grout bulkhead	allowance for six shifts - 2 people allowance for four shifts with 2 laborers allowance for four shifts with 1 laborers allowance for four shifts with bader, including operator and fuel soils suitable for remediation in the Whale Tail landfarm will be sent to this facility for remediation - assumed. A LS of \$10,000 iss provided in the previous RECLAIM. In this version the allowance of \$10,000 is presented in terms of volume to address CIRNAC's question. The unit rate used in the estimate is from RECLAIM which is representative of the local market. removal of remediated soils from Whale Tail landfarm - remediated soils to be used for reclamation activities. Burn at on-site incinerator - allowance assumed to be used for the reclamation of other project components includes fee and transportation to be removed for disposal by licensed handler - allowance. A LS of \$10,000 is presented in the remot volume to address CIRNAC's question. The unit rate used in the estimate is as per chemicals tab for same activity. The assumed volume of 65 m² corresponds to 30% of light fraction.	manhours manhours hours m3 m3 iltre litre kg m3 each each kg LS	144 mechL 96 lab-us 48 load-sl 213 CSRL 213 SB3L 1,000 ORL ORL 500 PCRH 65 AE #N/A #N/A #N/A	\$31.00 \$175.00 \$47.00 \$5.10 \$0.43 \$0.43 \$2.50 \$0.00 \$0.00 \$0.00 \$5.000 \$5.000.00	\$2,976 \$8.400 \$10,000 \$1,085 \$430 \$0 \$1,250 \$10,000 \$0 \$5,000	50% 50% 50% 50% 50%	\$1,488 \$4,200 \$5,000 \$543 \$215 \$0 \$625 \$5,000 \$0 \$0 \$2,500	\$1,488 \$4,200 \$5,000 \$543 \$215 \$625 \$5,000 \$0 \$2,500
Remove hazardous materials (fluids, batteries, etc.) and stockpile them on surface, U/G labor Remove contaminated soils, U/G labor Remove contaminated soils, equipment Disposal of contaminated soils Removal of remediated soils Waste oils Unused fuel Waste batteries Disposal of hazardous materials and soils contaminated with heavy hydrocarbons Remove/decontam. stationary & elect. equip Remove/decontam. mobile equipment Remove misc. haz. mat & explosives Other INSTALL BULKHEADS - not required Bulkhead to control water flow Group MINE	allowance for six shifts - 2 people allowance for four shifts with 2 laborers allowance for four shifts with 2 laborers allowance for four shifts with clader, including operator and fuel soils suitable for remediation in the Whale Tail landfarm will be sent to this facility for remediation - assumed. A LS of \$10,000 was provided in the previous RECLAIM. In his version the allowance of \$10,000 is presented in terms of volume to address CIRNAC's question. The unit rate used in the estimate is from RECLAIM which is representative of the local market. removal of remediated soils from Whale Tail landfarm - remediated soils to be used for reclamation activities Burn at on-site incinerator - allowance assumed to be used for the reclamation of other project components includes fee and transportation to be removed for disposal by licensed handler - allowance. A LS of \$10,000 was provided in the previous RECLAIM. In this version the allowance of \$10,000 is presented in terms of volume to address CIRNAC's question. The unit rate used in the estimate is as per chemicals tab for same activity. The assumed volume of 65 m² corresponds to 30% of light fraction. assumed of no value and left in place assumed of no value and left in place included above allowance - includes fee and transportation	manhours hours hours hours hours hours hours manhours hours man	144 mechL 96 lab-us 48 load-sl 213 CSRL 213 SB3L 1,000 ORL ORL 500 PCRH 65 AE #N/A #N/A 1 AE #N/A	\$31.00 \$175.00 \$47.00 \$5.10 \$0.43 \$0.43 \$2.50 \$0.00 \$0.00 \$0.00 \$5.000.00 \$5.000.00	\$2,976 \$8,400 \$10,000 \$1,085 \$430 \$0 \$1,250 \$10,000 \$0 \$5,000 \$0 \$5,000	50% 50% 50% 50% 50%	\$1,488 \$4,200 \$5,000 \$543 \$215 \$0 \$625 \$5,000 \$0 \$2,500 \$0	\$1,488 \$4,200 \$5,000 \$543 \$215 \$0 \$625 \$5,000 \$5,000 \$2,500 \$2,500 \$2,500
Remove hazardous materials (fluids, batteries, etc.) and stockpile them on surface, U/G labor Remove contaminated soils, U/G labor Remove contaminated soils, equipment Disposal of contaminated soils Removal of remediated soils Waste oils Unused fuel Waste batteries Disposal of hazardous materials and soils contaminated with heavy hydrocarbons Remove/decontam, stationary & elect. equip Remove/decontam, mobile equipment Remove misc. haz. mat & explosives Other INSTALL BULKHEADS - not required Bulkheads to control water flow Grout bulkhead FLOOD MINE Relocate dewatering pumping system	allowance for six shifts - 2 people allowance for four shifts with 2 laborers allowance for four shifts with 1 laborers allowance for four shifts with 1 laborer, including operator and fuel soils suitable for remediation in the Whale Tail landfarm will be sent to this RecIlty for remediation - assumed. A LS of \$10,000 was provided in the previous RECLAMI. In this version the allowance of \$10,000 is presented in terms of volume to address CRNAC's question. The unit rate used in the estimate is from RECLAMI which is representative of the local market. removal of remediated soils from Whale Tail landfarm - remediated soils to be used for reclamation activities. Burn at on-site incinerator - allowance assumed to be used for the reclamation of other project components includes fee and transportation to be removed for disposal by licensed handler - allowance. A LS of \$10,000 is presented in terms of volume to address CIRNAC's question. The unit rate used in the estimate is as per chemicals tab for same activity. The assumed volume of 85 m² corresponds to 30% of light fraction. assumed of no value and left in place included above allowance - includes fee and transportation	manhours hours hours hours hours hours hours manhours made made hours hours made made hours hour	144 mechL 96 lab-us 48 load-sl 213 CSRL 213 SB3L 1,000 ORL 500 PCRH 65 AE #N/A #N/A 1 AE #N/A	\$31.00 \$175.00 \$47.00 \$5.10 \$0.43 \$0.43 \$2.50 \$0.00 \$0.00 \$0.00 \$5.000.00 \$5.000.00 \$5.000.00	\$10,000 \$1,085 \$430 \$1,250 \$10,000 \$0 \$0 \$5,000 \$0 \$1,000	50% 50% 50% 50% 50%	\$1,488 \$4,200 \$5,000 \$543 \$215 \$0 \$625 \$5,000 \$0 \$2,500 \$0	\$1,488 \$4,200 \$5,000 \$543 \$215 \$625 \$5,000 \$625 \$5,000 \$625 \$625 \$625 \$625 \$625 \$625 \$625 \$625
Remove hazardous materials (fluids, batteries, etc.) and stockpile them on surface, U/G labor Remove contaminated soils, U/G labor Remove contaminated soils, equipment Disposal of contaminated soils Removal of remediated soils Waste oils Unused fuel Waste batteries Disposal of hazardous materials and soils contaminated with heavy hydrocarbons Remove/decontam. stationary & elect. equip Remove/decontam. mobile equipment Remove misc. haz. mat & explosives Other INSTALL BULKHEADS - not required Bulkheads to control water flow Grout bulkhead FLOOD MINE Relocate dewatering pumping system Supply/install pump station and piping system (including pumps)	allowance for six shifts - 2 people allowance for four shifts with 2 laborers allowance for four shifts with 2 laborers allowance for four shifts with clader, including operator and fuel soils suitable for remediation in the Whale Tail landfarm will be sent to this facility for remediation - assumed. A LS of \$10,000 was provided in the previous RECLAIM. In his version the allowance of \$10,000 is presented in terms of volume to address CIRNAC's question. The unit rate used in the estimate is from RECLAIM which is representative of the local market. removal of remediated soils from Whale Tail landfarm - remediated soils to be used for reclamation activities Burn at on-site incinerator - allowance assumed to be used for the reclamation of other project components includes fee and transportation to be removed for disposal by licensed handler - allowance. A LS of \$10,000 was provided in the previous RECLAIM. In this version the allowance of \$10,000 is presented in terms of volume to address CIRNAC's question. The unit rate used in the estimate is as per chemicals tab for same activity. The assumed volume of 65 m² corresponds to 30% of light fraction. assumed of no value and left in place assumed of no value and left in place included above allowance - includes fee and transportation	manhours hours hours hours hours hours hours manhours hours man and ma	144 mechL 96 lab-us 48 load-sl 213 CSRL 213 SB3L 1,000 ORL ORL 500 PCRH 65 AE #N/A #N/A #N/A #N/A	\$31.00 \$175.00 \$47.00 \$5.10 \$0.43 \$0.43 \$0.43 \$2.50 \$0.00 \$0.00 \$0.00 \$5.000.00 \$5.000.00 \$0.00	\$10,000 \$10,000 \$1,085 \$430 \$1,250 \$10,000 \$0 \$5,000 \$10,000 \$0 \$10,000 \$0 \$0 \$0 \$0 \$0 \$0 \$0 \$0 \$0 \$0 \$0 \$0	50% 50% 50% 50% 50%	\$1,488 \$4,200 \$5,000 \$543 \$215 \$625 \$5,000 \$0 \$2,500 \$0 \$2,500	\$1,488 \$4,200 \$5,000 \$542 \$218 \$628 \$5,000 \$0 \$0 \$1,000 \$1
Remove hazardous materials (fluids, batteries, etc.) and stockpile them on surface, U/G labor Remove contaminated soils, U/G labor Remove contaminated soils, equipment Disposal of contaminated soils Removal of remediated soils Waste oils Unused fuel Waste batteries Disposal of hazardous materials and soils contaminated with heavy hydrocarbons Remove/decontam. stationary & elect. equip Remove/decontam. stationary & elect. equip Remove/decontam. stationary & elect. equip Remove mics. Taz. mat & explosives Other INSTALL BULKHEADS - not required Bulkheads to control water flow Grout bulkhead FLOOD MINE Relocate dewatering pumping system Supply/install pump station and piping system (including pumps) Supply/install pump station and piping system (including pumps)	allowance for six shifts - 2 people allowance for four shifts with 2 laborers allowance for four shifts with 1 laborers allowance for four shifts with 1 laborer, including operator and fuel soils suitable for remediation in the Whale Tail landfarm will be sent to this RecIlty for remediation - assumed. A LS of \$10,000 was provided in the previous RECLAMI. In this version the allowance of \$10,000 is presented in terms of volume to address CRNAC's question. The unit rate used in the estimate is from RECLAMI which is representative of the local market. removal of remediated soils from Whale Tail landfarm - remediated soils to be used for reclamation activities. Burn at on-site incinerator - allowance assumed to be used for the reclamation of other project components includes fee and transportation to be removed for disposal by licensed handler - allowance. A LS of \$10,000 is presented in terms of volume to address CIRNAC's question. The unit rate used in the estimate is as per chemicals tab for same activity. The assumed volume of 85 m² corresponds to 30% of light fraction. assumed of no value and left in place included above allowance - includes fee and transportation	manhours hours hours hours m3 m3 litre litre kg each each m3 LS each each	144 mechL 96 lab-us 48 load-sl 213 CSRL 213 SB3L 1,000 ORL 500 PCRH 65 AE #N/A #N/A #N/A 1 AE	\$31.00 \$175.00 \$47.00 \$5.10 \$0.43 \$0.43 \$2.50 \$0.00 \$0.00 \$0.00 \$5.000.00 \$5.000.00 \$0.00	\$10,000 \$1,085 \$430 \$1,250 \$10,000 \$0 \$5,000 \$0 \$10,000 \$0 \$10,000 \$0 \$0 \$0 \$0 \$0 \$0 \$0 \$0 \$0 \$0 \$0 \$0	50% 50% 50% 50% 50%	\$1,488 \$4,200 \$5,000 \$543 \$215 \$0 \$625 \$5,000 \$0 \$0 \$2,500 \$0 \$0 \$0 \$0 \$0 \$0 \$0 \$0 \$0 \$0 \$0 \$0 \$	\$1,488 \$4,200 \$5,000 \$545 \$218 \$625 \$5,000 \$625 \$5,000 \$625 \$625 \$625 \$625 \$625 \$625 \$625 \$625
Remove hazardous materials (fluids, batteries, etc.) and stockpile them on surface, U/G labor Remove contaminated soils, U/G labor Remove contaminated soils, equipment Disposal of contaminated soils Removal of remediated soils Waste oils Unused fuel Waste batteries Disposal of hazardous materials and soils contaminated with heavy hydrocarbons Remove/decontam, stationary & elect. equip Remove/decontam, mobile equipment Remove misc. haz mat & explosives Other INSTALL BULKHEADS - not required Bulkheads to control water flow Grout bulkhead FLOOD MINE Relocate dewatering pumping system Supply/install piump station and piping system (including pumps) Supply/install piping system Operate pumps to flood workings	allowance for six shifts - 2 people allowance for four shifts with 2 laborers allowance for four shifts with 1 laborers allowance for four shifts with 1 laborer, including operator and fuel soils suitable for remediation in the Whale Tail landfarm will be sent to this RecIlty for remediation - assumed. A LS of \$10,000 was provided in the previous RECLAMI. In this version the allowance of \$10,000 is presented in terms of volume to address CRNAC's question. The unit rate used in the estimate is from RECLAMI which is representative of the local market. removal of remediated soils from Whale Tail landfarm - remediated soils to be used for reclamation activities. Burn at on-site incinerator - allowance assumed to be used for the reclamation of other project components includes fee and transportation to be removed for disposal by licensed handler - allowance. A LS of \$10,000 is presented in terms of volume to address CIRNAC's question. The unit rate used in the estimate is as per chemicals tab for same activity. The assumed volume of 85 m² corresponds to 30% of light fraction. assumed of no value and left in place included above allowance - includes fee and transportation	manhours hours hours hours m3 m3 litre litre kg each each m3 LS each each	144 mechL 96 lab-us 48 load-sl 213 CSRL 213 SB3L 1,000 ORL 500 PCRH 65 AE #N/A #N/A 1 AE #N/A 1 AE #N/A 1 #N/A 1 #N/A #N/A	\$31.00 \$175.00 \$47.00 \$5.10 \$0.43 \$0.43 \$2.50 \$0.00 \$0.00 \$0.00 \$5.000.00 \$5.000.00 \$0.00	\$2,976 \$8,400 \$10,000 \$1,085 \$430 \$1,250 \$10,000 \$0 \$5,000 \$10,000 \$0 \$10,000 \$0 \$10,000 \$10,0	50% 50% 50% 50% 50%	\$1,488 \$4,200 \$5,000 \$543 \$215 \$0 \$625 \$5,000 \$0 \$2,500 \$0 \$0 \$0 \$0 \$0 \$0 \$0 \$0 \$0 \$0 \$0 \$0 \$	\$1,486 \$4,200 \$5,000 \$542 \$216 \$625 \$5,000 \$625 \$2,500 \$10,000 \$625 \$10,000 \$625 \$10,000 \$625 \$10,000 \$625 \$10,000 \$625 \$10,000 \$625 \$10,000 \$
Remove hazardous materials (fluids, batteries, etc.) and stockpile them on surface, U/O labor Remove contaminated soils, U/G labor Remove contaminated soils, equipment Disposal of contaminated soils Removal of remediated soils Waste oils Unused fuel Waste batteries Disposal of hazardous materials and soils contaminated with heavy hydrocarbons Remove/decontam, stationary & elect, equip Remove/decontam, stationary & elect, equip Remove/decontam, stationary & elect, equip Remove mics, haz, mat & explosives Other INSTALL BULKHEADS - not required Bulkheads to control water flow Grout bulkhead FLOOD MINE Relocate dewatering pumpin system Supply/install piping system Operate pumps to flood workings Other	allowance for six shifts - 2 people allowance for four shifts with 2 laborers allowance for four shifts with 1 laborers allowance for four shifts with 1 laborer, including operator and fuel soils suitable for remediation in the Whale Tail landfarm will be sent to this RecIlty for remediation - assumed. A LS of \$10,000 was provided in the previous RECLAMI. In this version the allowance of \$10,000 is presented in terms of volume to address CRNAC's question. The unit rate used in the estimate is from RECLAMI which is representative of the local market. removal of remediated soils from Whale Tail landfarm - remediated soils to be used for reclamation activities. Burn at on-site incinerator - allowance assumed to be used for the reclamation of other project components includes fee and transportation to be removed for disposal by licensed handler - allowance. A LS of \$10,000 is presented in terms of volume to address CIRNAC's question. The unit rate used in the estimate is as per chemicals tab for same activity. The assumed volume of 85 m² corresponds to 30% of light fraction. assumed of no value and left in place included above allowance - includes fee and transportation	manhours hours hours hours m3 m3 litre litre kg each each m3 LS each each	144 mechL 96 lab-us 48 load-sl 213 CSRL 213 SB3L 1,000 ORL 500 PCRH 65 AE #N/A #N/A #N/A 1 AE	\$31.00 \$175.00 \$47.00 \$5.10 \$0.43 \$0.43 \$2.50 \$0.00 \$0.00 \$0.00 \$5.000.00 \$5.000.00 \$0.00	\$10,000 \$1,085 \$430 \$1,250 \$10,000 \$0 \$5,000 \$0 \$10,000 \$0 \$10,000 \$0 \$0 \$0 \$0 \$0 \$0 \$0 \$0 \$0 \$0 \$0 \$0	50% 50% 50% 50% 50%	\$1,488 \$4,200 \$5,000 \$543 \$215 \$0 \$625 \$5,000 \$0 \$0 \$0 \$0 \$0 \$0 \$0 \$0 \$0 \$0 \$0 \$0	\$1,486 \$4,200 \$5,000 \$542 \$216 \$625 \$5,000 \$625 \$2,500 \$10,000 \$625 \$10,000 \$625 \$10,000 \$625 \$10,000 \$625 \$10,000 \$625 \$10,000 \$625 \$10,000 \$
Remove hazardous materials (fluids, batteries, etc.) and stockpile them on surface, U/G labor Remove contaminated soils, U/G labor Remove contaminated soils, equipment Disposal of contaminated soils Removal of remediated soils Waste oils Unused fuel Waste batteries Disposal of hazardous materials and soils contaminated with heavy hydrocarbons Remove/decontam, stationary & elect. equip Remove/decontam, mobile equipment Remove misc. haz mat & explosives Other INSTALL BULKHEADS - not required Bulkheads to control water flow Grout bulkhead FLOOD MINE Relocate dewatering pumping system Supply/install piump station and piping system (including pumps) Supply/install piping system Operate pumps to flood workings	allowance for six shifts - 2 people allowance for four shifts with 2 laborers allowance for four shifts with 1 laborers allowance for four shifts with 1 laborer, including operator and fuel soils suitable for remediation in the Whale Tail landfarm will be sent to this RecIlty for remediation - assumed. A LS of \$10,000 was provided in the previous RECLAMI. In this version the allowance of \$10,000 is presented in terms of volume to address CRNAC's question. The unit rate used in the estimate is from RECLAMI which is representative of the local market. removal of remediated soils from Whale Tail landfarm - remediated soils to be used for reclamation activities. Burn at on-site incinerator - allowance assumed to be used for the reclamation of other project components includes fee and transportation to be removed for disposal by licensed handler - allowance. A LS of \$10,000 is presented in terms of volume to address CIRNAC's question. The unit rate used in the estimate is as per chemicals tab for same activity. The assumed volume of 85 m² corresponds to 30% of light fraction. assumed of no value and left in place included above allowance - includes fee and transportation	manhours hours hours hours m3 m3 litre litre kg each each m3 LS each each	144 mechL 96 lab-us 48 load-sl 213 CSRL 213 SB3L 1,000 ORL 500 PCRH 65 AE #N/A #N/A 1 AE #N/A 1 #N/A 1 #N/A 1 #N/A 1,265,012 POCL #N/A	\$31.00 \$175.00 \$47.00 \$5.10 \$0.43 \$0.43 \$2.50 \$0.00 \$0	\$2,976 \$8,400 \$10,000 \$1,085 \$430 \$1,250 \$10,000 \$0 \$5,000 \$10,000 \$0 \$10,000 \$0 \$10,000 \$10,0	50% 50% 50% 50% 50%	\$1,488 \$4,200 \$5,000 \$543 \$215 \$0 \$625 \$5,000 \$0 \$0 \$2,500 \$0 \$0 \$0 \$0 \$0 \$0 \$0 \$0 \$0 \$0 \$0 \$0 \$	\$1,486 \$4,200 \$5,000 \$542 \$216 \$1,500 \$10,000 \$10,000 \$151,800 \$151,800 \$151,800
Remove hazardous materials (fluids, batteries, etc.) and stockpile them on surface, U/G labor Remove contaminated soils, U/G labor Remove contaminated soils, equipment Disposal of contaminated soils Removal of remediated soils Waste oils Unused fuel Waste batteries Disposal of hazardous materials and soils contaminated with heavy hydrocarbons Remove/decontam, stationary & elect. equip Remove/decontam, mobile equipment Remove misc. haz. mat & explosives Other INSTALL BULKHEADS - not required Bulkheads to control water flow Grout bulkhead FLOOD MINE Relocate dewatering pumping system Supply/install pump station and piping system (including pumps) Supply/install piping system Operate pumps to flood workings Other INSTALL GROUNDWATER COLLECTION SYSTEM - not required.	allowance for six shifts - 2 people allowance for four shifts with 2 laborers allowance for four shifts with 1 laborers allowance for four shifts with 1 laborer, including operator and fuel soils suitable for remediation in the Whale Tail landfarm will be sent to this RecIlty for remediation - assumed. A LS of \$10,000 was provided in the previous RECLAMI. In this version the allowance of \$10,000 is presented in terms of volume to address CRNAC's question. The unit rate used in the estimate is from RECLAMI which is representative of the local market. removal of remediated soils from Whale Tail landfarm - remediated soils to be used for reclamation activities. Burn at on-site incinerator - allowance assumed to be used for the reclamation of other project components includes fee and transportation to be removed for disposal by licensed handler - allowance. A LS of \$10,000 is presented in terms of volume to address CIRNAC's question. The unit rate used in the estimate is as per chemicals tab for same activity. The assumed volume of 85 m² corresponds to 30% of light fraction. assumed of no value and left in place included above allowance - includes fee and transportation	manhours manhours hours hours hours hours hours magnification magnificat	144 mechL 96 lab-us 48 load-sl 213 CSRL 213 SB3L 1,000 ORL 500 PCRH 65 AE #N/A #N/A #N/A 1 AE #N/A #N/A 1,265,012 POCL #N/A #N/A	\$31.00 \$175.00 \$47.00 \$5.10 \$0.43 \$0.43 \$2.50 \$155.00 \$0.00	\$10,000 \$1,085 \$430 \$1,250 \$10,000 \$0 \$5,000 \$0 \$10,000 \$0 \$151,801 \$0 \$0 \$0 \$0 \$0 \$0 \$0 \$0 \$0 \$0 \$0 \$0 \$0	50% 50% 50% 50% 50%	\$1,488 \$4,200 \$5,000 \$543 \$215 \$625 \$5,000 \$0 \$0 \$0 \$0 \$0 \$0 \$0 \$0 \$0 \$0 \$0 \$0	\$1.486 \$4.200 \$5,000 \$542 \$216 \$626 \$5,000 \$6 \$2,500 \$10,000 \$6 \$151,800 \$6 \$151,800 \$6 \$6 \$6 \$6 \$6 \$6 \$6 \$6 \$6 \$6 \$6 \$6 \$6
Remove hazardous materials (fluids, batteries, etc.) and stockpile them on surface, U/G labor Remove contaminated soils, U/G labor Remove contaminated soils, equipment Disposal of contaminated soils Removal of remediated soils Waste oils Unused fuel Waste batteries Disposal of hazardous materials and soils contaminated with heavy hydrocarbons Remove/decontam, stationary & elect. equip Remove/decontam, stationary & elect. equip Remove/decontam, stationary & elect. equip Remove/decontam, rebile equipment Remove mics. Taz. mat & explosives Other UniSTALL BLIKHEADS - not required Bulkheads to control water flow Grout bulkhead FLOOD MINE Relocate dewatering pumping system Supply/install pump station and piping system (including pumps) Supply/install pump station and piping system (including pumps)	allowance for six shifts - 2 people allowance for four shifts with 2 laborers allowance for four shifts with 1 laborers allowance for four shifts with 1 laborer, including operator and fuel soils suitable for remediation in the Whale Tail landfarm will be sent to this RecIlty for remediation - assumed. A LS of \$10,000 was provided in the previous RECLAMI. In this version the allowance of \$10,000 is presented in terms of volume to address CRNAC's question. The unit rate used in the estimate is from RECLAMI which is representative of the local market. removal of remediated soils from Whale Tail landfarm - remediated soils to be used for reclamation activities. Burn at on-site incinerator - allowance assumed to be used for the reclamation of other project components includes fee and transportation to be removed for disposal by licensed handler - allowance. A LS of \$10,000 is presented in terms of volume to address CIRNAC's question. The unit rate used in the estimate is as per chemicals tab for same activity. The assumed volume of 85 m² corresponds to 30% of light fraction. assumed of no value and left in place included above allowance - includes fee and transportation	manhours hours hours hours manhours hours magnitude littre kg magnitude kg kg kg kg kg LS each each magnitude LS each magnitude each each each magnitude magnitude each magnitude each each each each each each each eac	144 mechL 96 lab-us 48 load-sl 213 CSRL 213 SB3L 1,000 ORL 500 PCRH 65 AE #N/A #N/A 1 AE #N/A 1 #N/A 1 #N/A 1 #N/A 1,265,012 POCL #N/A	\$31.00 \$175.00 \$47.00 \$5.10 \$0.43 \$0.43 \$2.50 \$0.00 \$0	\$10,000 \$1,085 \$430 \$1,250 \$10,000 \$0 \$0 \$5,000 \$0 \$11,000 \$0 \$11,000 \$0 \$11,000 \$0 \$11,000 \$0 \$0 \$0 \$0 \$0 \$0 \$0 \$0 \$0 \$0 \$0 \$0	50% 50% 50% 50% 50%	\$1,488 \$4,200 \$5,000 \$543 \$215 \$0 \$625 \$5,000 \$0 \$0 \$2,500 \$0 \$0 \$0 \$0 \$0 \$0 \$0 \$0 \$0 \$0 \$0 \$0 \$	\$1,484 \$4,200 \$5,000 \$21! \$15 \$62! \$5,000 \$1,500 \$1
Remove hazardous materials (fluids, batteries, etc.) and stockpile them on surface, U/G labor Remove contaminated soils, U/G labor Remove contaminated soils, equipment Disposal of contaminated soils Remove contaminated soils Remove contaminated soils Unused fuel Waste oils Unused fuel Waste batteries Disposal of hazardous materials and soils contaminated with heavy hydrocarbons Remove/decontam, stationary & elect. equip Remove/decontam, mobile equipment Remove/decontam, mobile equipment Remove/decontam, mobile equipment Remove inc. haz. mat & explosives Other INSTALL BULKHEADS - not required Bulkheads to control water flow Grout bulkhead FLOOD MINE Relocate dewatering pumping system Supply/install pump station and piping system (including pumps) Supply/install pump station and piping system (including pumps) Other INSTALL GROUNDWATER COLLECTION SYSTEM - not required Excavate/install sumps Install pumps/pipelines/power supply	allowance for six shifts - 2 people allowance for four shifts with 2 laborers allowance for four shifts with 1 laborers allowance for four shifts with 1 laborer, including operator and fuel soils suitable for remediation in the Whale Tail landfarm will be sent to this RecIlty for remediation - assumed. A LS of \$10,000 was provided in the previous RECLAMI. In this version the allowance of \$10,000 is presented in terms of volume to address CRNAC's question. The unit rate used in the estimate is from RECLAMI which is representative of the local market. removal of remediated soils from Whale Tail landfarm - remediated soils to be used for reclamation activities. Burn at on-site incinerator - allowance assumed to be used for the reclamation of other project components includes fee and transportation to be removed for disposal by licensed handler - allowance. A LS of \$10,000 is presented in terms of volume to address CIRNAC's question. The unit rate used in the estimate is as per chemicals tab for same activity. The assumed volume of 85 m² corresponds to 30% of light fraction. assumed of no value and left in place included above allowance - includes fee and transportation	manhours hours hours hours m3 m3 litre litre kg cach each m3 LS each m3 LS each m3 LS each m3 LS each m3	144 mechL 96 lab-us 48 load-sl 213 CSRL 213 SB3L 1,000 ORL 500 PCRH 65 AE #N/A #N/A #N/A 1 AE #N/A #N/A 1 AE 4N/A #N/A #N/A 1,265,012 POCL #N/A #N/A #N/A #N/A #N/A #N/A #N/A	\$31.00 \$175.00 \$47.00 \$5.10 \$0.43 \$0.43 \$2.50 \$0.00 \$0.00 \$0.00 \$0.00 \$5,000.00 \$5,000.00 \$0.00	\$10,000 \$1,000 \$1,000 \$1,000 \$1,000 \$0 \$10,000 \$0 \$10,000 \$0 \$10,000 \$0 \$10,000 \$0 \$0 \$0 \$0 \$0 \$0 \$0 \$0 \$0 \$0 \$0 \$0	50% 50% 50% 50% 50%	\$1,488 \$4,200 \$5,000 \$543 \$215 \$0 \$625 \$5,000 \$0 \$0 \$2,500 \$0 \$0 \$0 \$0 \$0 \$0 \$0 \$0 \$0 \$0 \$0 \$0 \$	\$1,484 \$4,200 \$5,000 \$21! \$15 \$62! \$5,000 \$1,500 \$1
Remove hazardous materials (fluids, batteries, etc.) and stockpile them on surface, U/G labor Remove contaminated soils, U/G labor Remove contaminated soils, equipment Disposal of contaminated soils Removal of remediated soils Waste oils Unused fuel Waste batteries Disposal of hazardous materials and soils contaminated with heavy hydrocarbons Remove/decontam, stationary & elect. equip Remove/decontam, stationary & elect. equip Remove/decontam, stationary & elect. equip Remove/decontam, rebile equipment Remove mics. Taz. mat & explosives Other UniSTALL BLIKHEADS - not required Bulkheads to control water flow Grout bulkhead FLOOD MINE Relocate dewatering pumping system Supply/install pump station and piping system (including pumps) Supply/install pump station and piping system (including pumps)	allowance for six shifts - 2 people allowance for four shifts with 2 laborers allowance for four shifts with 1 laborers allowance for four shifts with 1 laborer, including operator and fuel soils suitable for remediation in the Whale Tail landfarm will be sent to this RecIlty for remediation - assumed. A LS of \$10,000 was provided in the previous RECLAMI. In this version the allowance of \$10,000 is presented in terms of volume to address CRNAC's question. The unit rate used in the estimate is from RECLAMI which is representative of the local market. removal of remediated soils from Whale Tail landfarm - remediated soils to be used for reclamation activities. Burn at on-site incinerator - allowance assumed to be used for the reclamation of other project components includes fee and transportation to be removed for disposal by licensed handler - allowance. A LS of \$10,000 is presented in terms of volume to address CIRNAC's question. The unit rate used in the estimate is as per chemicals tab for same activity. The assumed volume of 85 m² corresponds to 30% of light fraction. assumed of no value and left in place included above allowance - includes fee and transportation	manhours hours hours hours m3 m3 litre litre kg cach each each m3 LS each m3 LS each m3 LS each m3	144 mechL 96 lab-us 48 load-sl 213 CSRL 213 SB3L 1,000 ORL 500 PCRH 65 AE #N/A #N/A #N/A 1 AE #N/A #N/A 1 AE 4N/A #N/A #N/A 1,265,012 POCL #N/A #N/A #N/A #N/A #N/A #N/A #N/A	\$31.00 \$175.00 \$47.00 \$5.10 \$0.43 \$0.43 \$2.50 \$0.00 \$0.00 \$0.00 \$0.00 \$5,000.00 \$5,000.00 \$0.00	\$10,000 \$1,000 \$1,000 \$1,000 \$1,000 \$0 \$10,000 \$0 \$10,000 \$0 \$10,000 \$0 \$10,000 \$0 \$0 \$0 \$0 \$0 \$0 \$0 \$0 \$0 \$0 \$0 \$0	50% 50% 50% 50% 50%	\$1,488 \$4,200 \$5,000 \$543 \$215 \$0 \$625 \$5,000 \$0 \$0 \$2,500 \$0 \$0 \$0 \$0 \$0 \$0 \$0 \$0 \$0 \$0 \$0 \$0 \$	\$1.488 \$4.200 \$5,000 \$545 \$215 \$625 \$5,000 \$6 \$2,500 \$10,000 \$6 \$151,800 \$6 \$6 \$6 \$6 \$6 \$6 \$6 \$6 \$6 \$6 \$6 \$6 \$6
Remove hazardous materials (fluids, batteries, etc.) and stockpile them on surface, U/O labor Remove contaminated soils, U/G labor Remove contaminated soils, U/G labor Remove contaminated soils, equipment Disposal of contaminated soils Removal of remediated soils Waste oils Unused fuel Waste batteries Disposal of hazardous materials and soils contaminated with heavy hydrocarbons Remove/decontam. stationary & elect. equip Remove/decontam. nobile equipment Remove/decontam. nobile equipment Remove/decontam. respective soils United to control water flow Grout bulkhead to control water flow Grout bulkhead to control water flow Grout bulkhead FLOOD MINE Relocate dewatering pumping system Supplyinistal pump station and piping system (including pumps) Supplyinistal pump sto flood workings Other INSTALL GROUNDWATER COLLECTION SYSTEM - not required Exavate/install sumps Install pumps/pipelines/power supply SPECIALZED ITEMS - not required Install pumps/pipelines/power supply SPECIALZED ITEMS - not required Install water quality monitoring pipes	allowance for six shifts - 2 people allowance for four shifts with 2 laborers allowance for four shifts with 1 laborers allowance for four shifts with 1 laborer, including operator and fuel soils suitable for remediation in the Whale Tail landfarm will be sent to this RecIlty for remediation - assumed. A LS of \$10,000 was provided in the previous RECLAMI. In this version the allowance of \$10,000 is presented in terms of volume to address CRNAC's question. The unit rate used in the estimate is from RECLAMI which is representative of the local market. removal of remediated soils from Whale Tail landfarm - remediated soils to be used for reclamation activities. Burn at on-site incinerator - allowance assumed to be used for the reclamation of other project components includes fee and transportation to be removed for disposal by licensed handler - allowance. A LS of \$10,000 is presented in terms of volume to address CIRNAC's question. The unit rate used in the estimate is as per chemicals tab for same activity. The assumed volume of 85 m² corresponds to 30% of light fraction. assumed of no value and left in place included above allowance - includes fee and transportation	manhours hours hours hours hours hours hours hours hours made and heach kg LS each m3 LS each m3 m5 m2 m3 m	144 mechL 96 lab-us 48 load-sl 213 CSRL 213 SB3L 1,000 ORL ORL 500 PCRH 65 AE #N/A #N/A #N/A 1 AE #N/A #N/A #N/A 1,265,012 POCL #N/A #N/A #N/A #N/A	\$31.00 \$175.00 \$47.00 \$5.10 \$0.43 \$0.43 \$2.50 \$0.00 \$0.00 \$0.00 \$5.00.00 \$0.00	\$10,000 \$1,085 \$430 \$1,250 \$10,000 \$0 \$0 \$5,000 \$0 \$151,801 \$0 \$0 \$0 \$0 \$0 \$0 \$0 \$0 \$0 \$0 \$0 \$0 \$0	50% 50% 50% 50% 50%	\$1,488 \$4,200 \$5,000 \$543 \$215 \$625 \$5,000 \$0 \$0 \$0 \$0 \$0 \$0 \$0 \$0 \$0 \$0 \$0 \$0	\$1,488 \$4,200 \$5,000 \$216 \$625 \$5,000 \$0 \$2,500 \$10,000 \$0 \$151,801 \$0 \$0 \$0 \$0 \$0 \$0 \$0 \$0 \$0 \$0 \$0 \$0 \$0
Remove hazardous materials (fluids, batteries, etc.) and stockpile them on surface, U/G labor Remove contaminated soils, U/G labor Remove contaminated soils, U/G labor Remove contaminated soils, equipment Disposal of contaminated soils Removal of remediated soils Waste oils Unused fuel Waste batteries Disposal of hazardous materials and soils contaminated with heavy hydrocarbons Remove/decontam. stationary & elect. equip Remove/decontam. mobile equipment Remove misc. haz. mat & explosives Other INSTALL BULKHEADS - not required Bulkheads to control water flow Grout bulkhead FLOOD MINE Relocate dewatering pumping system Supplylinistall pump station and piping system (including pumps) Supplylinistall pump station and piping system (including pumps) Other INSTALL GROUNDWATER COLLECTION SYSTEM - not required Excavate/install sumps Install pumping wells Install pumping wells Install pumpinglelines/power supply SPECIALZED ITEMS - not required	allowance for six shifts - 2 people allowance for four shifts with 2 laborers allowance for four shifts with 1 laborers allowance for four shifts with 1 laborer, including operator and fuel soils suitable for remediation in the Whale Tail landfarm will be sent to this RecIlty for remediation - assumed. A LS of \$10,000 was provided in the previous RECLAMI. In this version the allowance of \$10,000 is presented in terms of volume to address CRNAC's question. The unit rate used in the estimate is from RECLAMI which is representative of the local market. removal of remediated soils from Whale Tail landfarm - remediated soils to be used for reclamation activities. Burn at on-site incinerator - allowance assumed to be used for the reclamation of other project components includes fee and transportation to be removed for disposal by licensed handler - allowance. A LS of \$10,000 is presented in terms of volume to address CIRNAC's question. The unit rate used in the estimate is as per chemicals tab for same activity. The assumed volume of 85 m² corresponds to 30% of light fraction. assumed of no value and left in place included above allowance - includes fee and transportation	manhours hours hours hours hours m3 m3 litre litre kg each each m3 LS each m3 m3 m3 m3 each each m3 each each m3	144 mechL 96 lab-us 48 load-sl 213 CSRL 213 SB3L 1,000 ORL 500 PCRH 65 AE #N/A #N/A #N/A 1 AE #N/A #N/A 1,265,012 POCL #N/A #N/A #N/A #N/A #N/A #N/A #N/A #N/A	\$31.00 \$175.00 \$47.00 \$5.10 \$0.43 \$0.43 \$2.50 \$0.00 \$0	\$10,000 \$1,085 \$430 \$1,085 \$430 \$1,250 \$10,000 \$0 \$0 \$5,000 \$0 \$10,000 \$0 \$0 \$0 \$0 \$0 \$0 \$0 \$0 \$0 \$0 \$0 \$0	50% 50% 50% 50% 50%	\$1,488 \$4,200 \$5,000 \$543 \$215 \$0 \$625 \$5,000 \$0 \$0 \$0 \$0 \$0 \$0 \$0 \$0 \$0 \$0 \$0 \$0	\$1,488 \$4,200 \$5,000 \$543 \$215 \$625 \$5,000 \$5,000 \$5,000 \$10,000 \$10,000 \$151,800 \$5,0
Remove hazardous materials (fluids, batteries, etc.) and stockpile them on surface, U/G labor Remove contaminated soils, U/G labor Remove contaminated soils, equipment Disposal of contaminated soils Remove contaminated soils Remove contaminated soils Remove contaminated soils Waste oils Unused fuel Waste batteries Disposal of hazardous materials and soils contaminated with heavy hydrocarbons Remove/decontam, stationary & elect. equip Remove/decontam, mobile equipment Remove misc. haz mat & explosives Other INSTALL BULKHEADS - not required Bulkheads to control water flow Grout bulkhead FLOOD MINE Remove misc. haz mat & explosives Other Supply/install pump station and piping system (including pumps) Supply/install pump station and piping system (including pumps) Cher NSTALL GOUNDWATER COLLECTION SYSTEM - not required Excavate/install sumps to flood workings Other INSTALL SULKHEADS - not required Install pumping wells install pumping wells install pumping install pumping wells install pumping lipse install purment pumping system linstall water quality monitoring pipes install permanent pumping system	allowance for six shifts - 2 people allowance for four shifts with 2 laborers allowance for four shifts with 1 laborers allowance for four shifts with 1 laborer, including operator and fuel soils suitable for remediation in the Whale Tail landfarm will be sent to this RecIlty for remediation - assumed. A LS of \$10,000 was provided in the previous RECLAMI. In this version the allowance of \$10,000 is presented in terms of volume to address CRNAC's question. The unit rate used in the estimate is from RECLAMI which is representative of the local market. removal of remediated soils from Whale Tail landfarm - remediated soils to be used for reclamation activities. Burn at on-site incinerator - allowance assumed to be used for the reclamation of other project components includes fee and transportation to be removed for disposal by licensed handler - allowance. A LS of \$10,000 is presented in terms of volume to address CIRNAC's question. The unit rate used in the estimate is as per chemicals tab for same activity. The assumed volume of 85 m² corresponds to 30% of light fraction. assumed of no value and left in place included above allowance - includes fee and transportation	manhours hours hours hours hours m3 m3 litre litre kg each each m3 LS each m3 m3 m3 m3 each each m3 each each m3	144 mechL 96 lab-us 48 load-sl 213 CSRL 213 SB3L 1,000 ORL 500 PCRH 65 AE #N/A #N/A #N/A #N/A 1 AE #N/A	\$31.00 \$175.00 \$47.00 \$5.10 \$0.43 \$0.43 \$2.50 \$0.00 \$0	\$10,000 \$1,085 \$430 \$1,085 \$430 \$1,250 \$10,000 \$0 \$5,000 \$151,801 \$0 \$151,801 \$0 \$0 \$151,801 \$0 \$0 \$0 \$0 \$0 \$0 \$0 \$0 \$0 \$0 \$0 \$0 \$0	50% 50% 50% 50% 50%	\$1,488 \$4,200 \$5,000 \$543 \$215 \$0 \$625 \$5,000 \$0 \$0 \$2,500 \$0 \$0 \$0 \$0 \$0 \$0 \$0 \$0 \$0 \$0 \$0 \$0 \$	\$1,488 \$4,200 \$5,000 \$543 \$215 \$0

				Cost			%		
ACTIVITY/MATERIAL	Notes	Units	Quantity	Code	Unit Cost			Land Cost	Water Cos
STABILIZE SLOPES - Amaruq Exploration Waste Rock Stockpile	as per NWB Water Licence 2BB-MEA1828								
Flatten slopes with dozer	Contouring of Waste Rock - Grading within Operations Pad	m3	266,000	DR	\$1.50	\$399,000	50%	\$199,500	\$199,5
Flatten "bubble dump" areas		m3		#N/A	\$0.00	\$0		\$0	
Divert runon, ditch mat'l A		m3		#N/A	\$0.00	\$0		\$0	
Divert runon, ditch mat'l B		m3		#N/A	\$0.00	\$0		\$0	
Toe buttress, drain mat'l		m3		#N/A	\$0.00	\$0		\$0	
Toe buttress, fill mat'l A		m3		#N/A	\$0.00	\$0		\$0	
Toe buttress, fill mat'l B		m3		#N/A	\$0.00	\$0		\$0	
COVER ROCK PILE									
Subgrade preparation - doze surface		m3		#N/A	\$0.00	\$0		\$0	
Thermal cover - excavate,haul,spread&compact	Assumes that 80% of the cover will be placed during operations as progressive reclamation. The remaining 20% will be placed at closure. Closure cover thickness will be 4.7 m and will be constructed with NPAG/NML waste rock. The ultimate configuration of the stockpile was used for the estimate. The total cover volume for Whale Tail WRSFstockpile is estimated at 6,190,000 m². 20% of the total volume - to be placed at closure - does not correspond to the worst case scenario. Year 2023 is the worst scenario. Agrico Eagle is committed to place the cover during operations and considers that 20% is a reasonable assumption. Note that the 20% assumption was used and has been accepted in Phase 1 approved RECLAIM. SB1L unit cost is adequate for this operation. Note that this unit cost was used and has been accepted in Phase 1 approved RECLAIM.	m3	1,238,000	SB1L	\$4.30	\$5,323,400	50%	\$2,661,700	\$2,661,7
Darla sauce australia band 0 sauced		0		410.174	60.00	***			
Rock cover - excavate, haul & spread		m3		#N/A	\$0.00	\$0		\$0	:
Excavate downslope drainage channel & chute		m3		#N/A	\$0.00	\$0		\$0	;
Rip rap drainage channel and chute		m3		#N/A	\$0.00	\$0		\$0	
Vegetate Other		ha		#N/A #N/A	\$0.00 \$0.00	\$0 \$0		\$0 \$0	;
VERY LOW PERMEABILITY COVER (in addition	to shove)			#19/7	\$0.00	φυ		φυ	
Liner subgrade preparation - compact	to above)	m2		#N/A	\$0.00	\$0		\$0	
Supply geomembrane		m2		#N/A	\$0.00	\$0		\$0	
Install geomembrane		m2		#N/A	\$0.00	\$0		\$0	
Protective cover - excavate,haul,spread&compact		m3		#N/A	\$0.00	\$0		\$0	:
Vegetate		ha		#N/A	\$0.00	\$0		\$0	
Install infiltration/seepage instrumentation		allow		#N/A	\$0.00	\$0		\$0	
CONSTRUCT DIVERSION DITCHES									
Excavate ditches -soil		m3		#N/A	\$0.00	\$0		\$0	
Excavate ditches -rock		m3		#N/A	\$0.00	\$0		\$0	
Rip rap in channel base		m3		#N/A	\$0.00	\$0		\$0	
CONSTRUCT SEEPAGE COLLECTION POND									
Excavate seepage collection pond		m3		#N/A	\$0.00	\$0		\$0	
Doze & spread excavated material		m3		#N/A	\$0.00	\$0		\$0	
Vegetate spread material		ha		#N/A	\$0.00	\$0		\$0	
Bedding layer		m3 m2		#N/A #N/A	\$0.00 \$0.00	\$0 \$0		\$0 \$0	
Supply geomembrane Install geomembrane		m2		#N/A	\$0.00	\$0		\$0 \$0	
Erosion protection layer		m3		#N/A	\$0.00	\$0		\$0	
INSTALL GROUNDWATER COLLECTION SYST	EM			,,,,,,,	\$0.00	\$ 0			
Excavate/install sumps		m3		#N/A	\$0.00	\$0		\$0	
Install pumping wells		m3		#N/A	\$0.00	\$0		\$0	
Install pumps/pipelines/power supply		allow		#N/A	\$0.00	\$0		\$0	
RELOCATE DUMPS									
Load, haul, dump or doze		m3		#N/A	\$0.00	\$0		\$0	
Add lime		tonne		#N/A	\$0.00	\$0		\$0	
Contour reclaimed area		ha		#N/A	\$0.00	\$0		\$0	
044	Waste Rock Survey (500 samples) - as per Phase 1 approved RECLAIM				*400.000.00	6400 000	F00/	650.000	650.0
Other	RECLAIM	allow	1	1 #N/A	\$100,000.00	\$100,000	50%	\$50,000	\$50,0
SPECIALIZED ITEMS	thermistors to be installed assume 5 - as per Phase 1 approved RECLAIM As discussed in the ICRP, thermistors will be installed in the Whale Tail WRSF to verify the predicted performance of the cover during operations and at closure. Shallow thermistor strings will also be installed to verify that the active layer depth does not exceed the thickness of the cover layer. The assumed 5 thermistors at closure (in addition to the ones installed during operations) includes shallow thermistors. The locations for the thermistors (and quantity) will be determined during								
Install permanent instrumentation	the final detailed design stage.	Allow	1.2	2 AE	\$50,000.00	\$60,000		\$0	\$60,0
Waste Rock Testing - Amaruq Exploration Waste	on new America Fundamentian NIM/D Matter Livery ADD NIFE (1999)						F00:	00=00=	
Rock Stockpile	as per Amaruq Exploration NWB Water Licence 2BB-MEA1828	each	1	I #N/A	\$50,000.00	\$50,000	50%	\$25,000	\$25,0
TREAT ROCK PILE SEEPAGE - "It is included on HEAP LEACH SEEPAGE TREATMENT - Cyanide									
Cyanide destruction water treatment pumping	, DOWN	m3		#N/A	\$0.00	\$0		\$0	
Cyanide destruction water treatment pumping Reagents		tonnes		#N/A	\$0.00	\$0 \$0		\$0 \$0	
Electrician/mechanic to maintain treatment plant		allow		#N/A	\$0.00	\$0		\$0 \$0	
		allow		#N/A	\$0.00	\$0		\$0	
					Annual treatment costs	\$0			
Equipment maintenance and parts									
		years							
Equipment maintenance and parts		years			Total treatment costs	\$0	_		:
Equipment maintenance and parts Number of years of treatment HEAP LEACH SEEPAGE TREATMENT - ARD/M	<u>.</u>								
Equipment maintenance and parts Number of years of treatment	n	years		#N/A	Total treatment costs	\$0 \$0 \$5,932,400			

Note:

*For construction of passive treatment system refer to "Water Management". ARD/ML seepage treatment becomes post-closure water treatment cost

**Heap leach ARD/ML seepage treatment becomes post-closure water treatment cost

Rock Pile Name	: IVF	t			<u>1</u>				
ACTIVITY/MATERIAL	Notes	Units	Quantity	Cost			% Land La	nd Cost N	Nater Cost
STABILIZE SLOPES									
Flatten slopes with dozer		m3		#N/A	\$0.00	\$0		\$0	\$0
Flatten "bubble dump" areas		m3		#N/A		\$0		\$0	\$0
Divert runon, ditch mat'l A		m3		#N/A	\$0.00	\$0		\$0	\$0
Divert runon, ditch mat'l B		m3		#N/A		\$0		\$0	\$0
Toe buttress, drain mat'l		m3		#N/A		\$0		\$0	\$0
Toe buttress, fill mat'l A		m3		#N/A		\$0		\$0	\$0
Toe buttress, fill mat'l B COVER ROCK PILE		m3		#N/A	\$0.00	\$0		\$0	\$0
Subgrade preparation - doze surface		m3		#N/A	\$0.00	\$0		\$0	\$0
Thermal cover - excavate, haul, spread&compact	Assumes that 80% of the cover will be placed during operations as progressive reclamation. The remaining 20% will be placed at closure. Closure cover tokeness will be 4.7 m and will be constructed with NPAG/NML waste rock. The utilinate configuration of the stockpile was used for the estimate. The total cover volume for IVR WRSF-stockpile is estimated at 3.850,000 m². 20% of the total volume - to be placed at closure - does not correspond to the worst case scenario. Year 2023 is the worst scenario. Agrino Eagle is committed to place the cover during operations and considers that 20% is a reasonable assumption. Note that the 20% assumption was used and has been accepted in Phase 1 approved RECLAIM. SB1L unit cost is adequate for this operation. Note that this unit cost was used and has been accepted in Phase 1 approved RECLAIM.		770,000 :		\$4.30	\$3,311,000	50% \$		\$1,655,500
Rock cover - excavate, haul & spread		m3		#N/A	\$0.00	\$0		\$0	\$0
Excavate downslope drainage channel & chute		m3		#N/A		\$0		\$0	\$0
Rip rap drainage channel and chute		m3		#N/A	\$0.00	\$0		\$0	\$0
Vegetate		ha		#N/A		\$0		\$0	\$0
Other VERY LOW PERMEABILITY COVER (in addition to about the control of the contro	nuo)			#N/A	\$0.00	\$0		\$0	\$0
Liner subgrade preparation - compact	ove)	m2		#N/A	\$0.00	\$0		\$0	\$0
Supply geomembrane		m2		#N/A		\$0		\$0	\$0
Install geomembrane		m2		#N/A	\$0.00	\$0		\$0	\$0
Protective cover - excavate,haul,spread&compact		m3		#N/A		\$0		\$0	\$0
Vegetate		ha		#N/A		\$0		\$0	\$0
Install infiltration/seepage instrumentation CONSTRUCT DIVERSION DITCHES		allow		#N/A	\$0.00	\$0		\$0	\$0
Excavate ditches -soil		m3		#N/A	\$0.00	\$0		\$0	\$0
Excavate ditches -rock		m3		#N/A		\$0		\$0	\$0
Rip rap in channel base		m3		#N/A	\$0.00	\$0		\$0	\$0
CONSTRUCT SEEPAGE COLLECTION POND		0		44.174	60.00				
Excavate seepage collection pond Doze & spread excavated material		m3 m3		#N/A #N/A		\$0 \$0		\$0 \$0	\$0 \$0
Vegetate spread material		ha		#N/A		\$0		\$0	\$0
Bedding layer		m3		#N/A		\$0		\$0	\$0
Supply geomembrane		m2		#N/A		\$0		\$0	\$0
Install geomembrane		m2		#N/A		\$0 \$0		\$0 \$0	\$0
Erosion protection layer INSTALL GROUNDWATER COLLECTION SYSTEM		m3		#N/A	\$0.00	Φ0		\$0	\$0
Excavate/install sumps		m3		#N/A	\$0.00	\$0		\$0	\$0
Install pumping wells		m3		#N/A	\$0.00	\$0		\$0	\$0
Install pumps/pipelines/power supply		allow		#N/A	\$0.00	\$0		\$0	\$0
RELOCATE DUMPS		m3		#N/A	\$0.00	\$0		\$0	\$0
Load, haul, dump or doze Add lime		tonne		#N/A		\$0		\$0	\$0
Contour reclaimed area		ha		#N/A		\$0		\$0	\$0
Other	Waste Rock Survey (500 samples)	allow	1	#N/A	\$100,000.00	\$100,000	50%	\$50,000	\$50,000
SPECIALIZED ITEMS	Waste Nook ourvey (500 samples)	allow		#11//	\$100,000.00	\$100,000	30 /6	φ30,000	\$30,000
	thermistors to be installed assume 5 As discussed in the ICRP, thermistors will be installed in the IVR WRSF to verify the predicted performance of the cover during operations and at closure. Shallow thermistor strings will also be installed to verify that the active layer depth does not exceed the thickness of the cover layer. The assumed 5 thermistors at closure (in addition to the ones installed during operations) includes shallow themistors. The locations for the thermistors (and quantity) will be determined during closures or the coverage of the c								
Install permanent instrumentation	the final detailed design stage.	Allow	0.6	AE	\$50,000.00	\$30,000		\$0	\$30,000
Install permanent instrumentation, drilling		each		#N/A	\$0.00	\$0		\$0	\$0
TREAT ROCK PILE SEEPAGE - "It is included on Water HEAP LEACH SEEPAGE TREATMENT - Cyanide Deto		20017			\$3.30	Ų0		ţ.	ţ.
Cyanide destruction water treatment pumping		m3		#N/A		\$0		\$0	\$0
Reagents		tonnes		#N/A		\$0		\$0	\$0
Electrician/mechanic to maintain treatment plant Equipment maintenance and parts		allow allow		#N/A #N/A		\$0 \$0		\$0 \$0	\$0 \$0
=		allow		,,197	Annual treatment costs	\$0		40	Ψ0
Number of years of treatment		years							
VE18 1510 1055					Total treatment costs	\$0			\$0
HEAP LEACH SEEPAGE TREATMENT - ARD/ML** Upgrade/modify pumping system - report to WTP		allow		#N/A	\$0.00	\$0			\$0
					Total	\$3,441,000	\$,705,500	\$1,735,500
					% of Total			49.6%	50.4%

^{*} For construction of passive treatment system refer to "Water Management". ARD/ML seepage treatment becomes post-closure water treatment cost *"Heap leach ARD/ML seepage treatment becomes post-closure water treatment cost

Reclaim 7.0 Project: Whale Tail

Inordiam area based on Figure 1.1.1 plus above assumption for increator, composter, and landfarm incrined and composter area increased and composter area as per Private 1 approved RECLAIM	Building / Equip Nam	ie:			Bldg / Equip	#:			
Comment		Notes	Units			ost Cos		Land Cost	Water Cost
The selection of the property		See Section 4.6.4 of the ICPD for mobile equipment details	allow	i	#N/A \$0.	00 \$0		\$0	\$0
Page		This allowance is to provide a conservative estimate. It assumes that the equipment will not be in good condition to be shipped offsite to the local community and therefore, it will be decontaminated and disposed on-site. Agnico Eagle will ship off-site the equipment to the local community otherwise.							
March College March Ma			manhours				50%		
Property Control Con		imate includes the Approved Project and Expansion Project. There is r	no double co				o for detai	ls.	
Chess National ST		area based on Figure 1.1.1							
March Prior Company Teachers 1997	Offices, kitchen, ERT		m2	1311 BF	IS1L \$45.	00 \$59,009	50%	\$29,504	\$29,504
Commonwhite The Commonwhit	Water and Wastewater Treatment Facilities	as per Phase 1 approved RECLAIM	m2	178 BF	IS1L \$45.	00 \$8,030	50%	\$4,015	\$4,015
Control Cont		as per Phase 1 approved RECLAIM							
Column C		- area based on Figure 1.1.1					50%		
Technology Print Section	U/G Heating Plant		m2	1800 BR	IS1H \$65.	00 \$117,000		\$0	\$117,000
Courted Teach of Plancis Section 19 19 19 19 19 19 19 19		MEA1526 area based on Figure 1.1.1							
March professor March Prof	Cement Rock Fill Plants		m2	320 BF	IS1H \$65.	00 \$20,800	50%	\$10,400	\$10,400
Comparison of the property stay of the property s		area based on Figure 1.1.1							
Machine Mach									
Additional rough for the Computation Service (1997) 200	Eval tanks	RECLAIM. It includes removal of liner system associated with the	m?	212 00	921LJ \$86	00 \$12.061	60%	ee 026	300.32
Temports Property and proposed proposed Property Temports Property Temports									
Richalten purses	Fire protection- Pumping station	as per Phase 1 approved RECLAIM	m2	30 BF	IS1H \$65.	00 \$1,933	50%	\$967	\$967
Non-non-non-companies 1,000 1,00		as per Phase 1 approved RECLAIM- Whale I all Lake/Nemo Lake							
Amber Upfrage jertings, required, nechrotion monitorial partings grings, required, nechrotion monitorial partings grings, required plants and adea on grade and parting grings, required plants and adea on grade and gr									
Blanch Exception sinker	Airstrip lighting, navigation, electrician	assumed	mandays	1	#N/A \$0.	00 \$0		\$0	\$0
Responded		Estimated area of slabs on grade							
Workers Day									
WIGH Floor Allowards Prod pumphones	Workers Dry		m2	668 BR	S1L \$45.	00 \$30,042	50%	\$15,021	\$15,021
Water Planes March	WRSF Pond, Attenuation Pond pumphouses			24 BF	IS1L \$45.	00 \$1,098	50%		\$549
MONTH Process Account In WT WRSE Grover cost In WT WRSE Grover		included in Water Management Tab							
Piezo aut outcome	LANDFILL FOR DEMOLITION WASTE		m3		EN/Δ SΩ	00 %0		¢n	90
GRADE PAID CONTROLIN PAIDS 1.1.1 - includes surrounding facilities	Place soil cover	III VVI VVICGI COVEI COSE	m3		#N/A \$0.	00 \$0		\$0	\$0
Macommontation Comprise - Man Camp same march 174406 SCPVL 50.43 577.42 50% 538.571 538.571 50% 538.571 538.571 50%			ha	i	#N/A \$0.	00 \$0		\$0	\$0
College Coll	Accommodation Complex - Main Camp		m2	179400 SC	FYL \$0.	43 \$77,142	50%	\$38,571	\$38,571
Somple Facility (March Westhouse) and as per Phase 1 approved RECLAM and 2 3909 SCPTL 50.43 51.97 50% 536 536 750 750 750 750 750 750 750 750 750 750		area as per Phase 1 approved RECLAIM							
Prover Piret and an ap per Pisses 1 approved RECLAM m2 100 SCPYL 50.43 533 50% 520									
Water teachment point Water teachment point Water	Power Plant	area as per Phase 1 approved RECLAIM	m2	216 SC	FYL \$0.	43 \$93	50%	\$46	\$46
Common Rock Fill Plants series based on Figure 1.1.1 m2 200 SCPVL 50.43 5174 50 5774	Water treatment plant		m2	1500 SC	FYL \$0.	43 \$645	50%	\$323	\$323
AN Storage Facility was part Private 1 approved RECLAM m. 2 50 SCPVL 50.43 522 50% 511 511 511 500 500 500 500 500 500 500	Emulsion Plant	area based on Figure 1.1.1	m2	1800 SC	FYL \$0.	43 \$774		\$0	\$774
Final transks on aits / Bulk feet lank									
Additional tabras									
Pisach water intake as per Phase 1 approved RECLAM Visials Tall Lake/herror Lake Information area based on Figure 1.1.1 plus above assumption for composter, and landfarm area based on Figure 1.1.1 plus above assumption for composter, and landfarm area based on Figure 1.1.1 plus above assumption for composter, and landfarm area based on Figure 1.1.1 plus above assumption for composter, and landfarm area based on Figure 1.1.1 plus above assumption for composter, and landfarm area based on Figure 1.1.1 plus above assumption for composter, and landfarm area based on Figure 1.1.1 plus above assumption for composter, and landfarm area based on Figure 1.1.1 plus above assumption for composter, and landfarm area based on Figure 1.1.1 plus above assumption for composter, and landfarm area based on Figure 1.1.1 plus above assumption for composter, and landfarm area based on Figure 1.1.1 plus above assumption for composter, and landfarm area based on Figure 1.1.1 plus above assumption for composite and	Additional tanks	Add 500 m2 for containment berm	m2	670 SC	FYL \$0.	43 \$288	50%	\$144	\$144
New principators compositer, and laindfarm incineration and compositer area no		as per Phase 1 approved RECLAIM- Whale Tail Lake/Nemo Lake							
Workers Dry area as per Phisse 1 approved RECLAIM m2 88 SCPYL \$0.43 \$358 50% \$314									
WRSF Pond, Alternation Pond pumphouses area as per Phase 1 approved RECLAIM m2 24 SCPTL 9.0.43 510 50% \$5 55 50 PUNCTURE LINES DUMPS PUNCTURE PU		area as per Phase 1 approved RECLAIM							
### PINIOTIDEE LINED SIMPS PINIOTIDEE LINED SIMPS									
Puncture liner and places soil cover m3	Others								
Remove culverts Remove	Puncture liner and place soil cover		m3		#N/A \$0.	00 \$0		\$0	\$0
As mentioned in the ICRP - Section 4.5.6 as example - Consisted with the Approved Priedt, the bridges and culvers were already designed at the exploration stage to accommodate potential for use of the exploration road as a hard road use of the resultants for their removal does not need be increased to accommodate the changes on the road due to the	RECLAIM ROADS								
Remove bridges	Remove culverts	As mentioned in the ICRP - Section 4.5.6 as example - Consisted with the Approved Project, the bridges and culters twe already designed at the exploration stage to accommodate potential for use of the exploration road as a haut road. Therefore, the estimate for their removal does not need be increased to accommodate the changes on the road due to the road upgrade. The haut road culverts and bridges have been included in the cancelled haut road (11 bridges per AEM) - as per Phase 1 approved Project. The haut road (11 bridges per AEM) - as per Phase 1 approved AEM As mentioned in the ICRP - Section 4.5.6 as example - Consisted with the Approved Project, the bridges and culverts were already designed at the exploration stage to accommodate potential for use the removal control as a final form. Therefore, the estimate for their exponential control as a final form. Therefore, the estimate for their exponential control as a final form. Therefore, the estimate for their exponential country and the properties of the control of the c	each	160 AE	:M \$4,000.	00 \$840,000		\$0	\$640,000
Scarrly roads	Remove bridges		each	11 AE	M \$50,000.	00 \$550,000		\$0	\$550,000
Scarify WT ore piles and laydown areas Scarify WT ore piles and laydown ar	Scarify roads	(15m - exploration 6.5m) + 8 km of local roads at 9.5 m width includes side slopes	ha	60.73 SC	FYL \$4,300.	00 \$261,118	50%	\$130,559	
Scarrly M ore piles and laydown areas pasd and laydown areas pasd and laydown areas pasd on Figure 1.11 ha		Phase 1 approved RECLAIM	ha	i	₩N/A \$0.	00 \$0		\$0	\$0
Scarify temporary NPAG WRSF and overburden areas Authority NPAG WRSF and overburden areas Authority NPAG WRSF and overburden areas Authority NPAG WRSF and overburden area Authority NPAG WRSF and overburden area Authority NPAG WRSF and overburden area Authority NPAG WRSF and overburden Authority NPAG WRSF Author	Scarify WT ore piles and laydown areas	pad and laydown areas - area based on Figure 1.1.1							
Vegetate Naturally re-vegetated - as per Phase 1 approved RECLAIM ha #NIA \$0.00 \$11,0400 \$0 \$110,400 \$0 \$110,400 \$0 \$110,400 \$0 \$110,400 \$0 \$10,040 \$0 \$10,040 \$0 \$10,040 \$0 \$10,040 \$0 \$0 \$10,040 \$0 \$0 \$10,040 \$0 <t< td=""><td>Scarify temporary NPAG WRSF and overburden areas</td><td>area based on Figure 1.1.1</td><td>ha</td><td>22.7 SC</td><td>FYL \$4,300.</td><td>00 \$97,610</td><td>50%</td><td>\$48,805</td><td>\$48,805</td></t<>	Scarify temporary NPAG WRSF and overburden areas	area based on Figure 1.1.1	ha	22.7 SC	FYL \$4,300.	00 \$97,610	50%	\$48,805	\$48,805
Other	Vegetate	Close and Reclaim Borrow pits for haul road construction - as per							
SPECIALIZED ITEMS #N/A \$0.00 \$0 \$0 \$0 Dispose of misc. debris and laydown area refuse #N/A \$0.00 \$0 \$0 \$0 Total \$3,774,657 \$1,119,742 \$2,654,916	Scarify areas from Amaruq Exploration - Laydown, Garage	Phase 1 approved RECLAIM							
Total \$3,774,657 \$1,119,742 \$2,654,916	SPECIALIZED ITEMS	as per NWB Water Licence 2BB-MEA1828	ha						
	Suppose of fillion, debite and idyuowiff aled refuse			1	-				

Updated Dec. 20 - 190510 2AM-WTP1826 Whale TailPit-ExpansionProject-Reclaim7.0

1 Chemicals/Soil Area Name:

Note: The procedures, equipment and packaging for clean up and removal of chemicals or contaminated soils are highly dependent on the nature of the chemicals and their existing state of containment. Government guidelines should be consulted on an individual chemical basis. Any estimate made here should be considered very rough unless specific evaluations have been conducted.

Decontaminate maintenance shop Decontaminate power plant Decontaminate power plant Decontaminate bulk fuel storage Succession					Cost			%		Water
Not required - as per Phase 1 approved RECLAIM RECLA		Notes	Units	Quantity	Code	Unit Cost	Cost	Land	Land Cost	Cost
Balzunion materials audit RECLAIM mandays mt/look S0 S0 S0 S0 S0 S0 S0 S	AZARDOUS MATERIALS AUDIT	Not required as you Dhase 4 arranged								
Bacumulation of these materials on-site at closure	azardous materials audit		mandays		#N/A	\$0.00	\$0		\$0	\$0
Decontaminate: oil, fuel tanks			they will be m	nanaged on a	an ongoir	ng basis and con	sequently, there	will be r	elatively little	•
Decontaminate maintenance shop Decontaminate power plant Decontaminate bulk fuel storage Subsequent	nvironmental technician/coordinator		mandays		#N/A	\$0.00	\$0		\$0	\$0
Decontaminate power plant	econtaminate: oil, fuel tanks		m2	1384		\$22.80	\$31,545	50%	\$15,773	\$15,773
Decontaminate bulk fuel storage above m2 \$22.80 \$1,140 50% \$50 \$20 \$1,140 50% \$50 \$20 \$20 \$1,140 50% \$50 \$20	econtaminate maintenance shop		m2	4508		\$22.80	\$102,782		\$0	\$102,782
Decontaminate ANFO plant	econtaminate power plant		m2	216		\$22.80	\$4,916	50%	\$2,458	\$2,458
Decontaminate offices/warehouse/accord m2 1204 \$22.80 \$27,466 \$0 \$27, \$27, \$27, \$27, \$27, \$27, \$27, \$27,	econtaminate bulk fuel storage	above	m2			\$22.80	\$0	50%	\$0	\$0
Removal of asbestos siding on buildings m2	econtaminate ANFO plant		m2	50		\$22.80	\$1,140	50%	\$570	\$570
Removal of friable asbestos on equipment Diter Superior Su	econtaminate offices/warehouse/accom		m2	1204		\$22.80	\$27,446		\$0	\$27,446
Chief	emoval of asbestos siding on buildings		m2		#N/A	\$0.00	\$0		\$0	\$0
HAZARDOUS MATERIALS REMOVAL they will be managed on an ongoing basis and consequently, there will be relatively little accumulation of these materials on-site at closure Waste oils allowance litre 45,000 ORL \$0.43 \$19,350 50% \$50,675 \$9, Waste fuel allowance litre 240,000 ORL \$0.43 \$103,200 50% \$51,600 \$51,000 \$10,000	emoval of friable asbestos on equipment		m2				\$0		\$0	\$0
Waste oils allowance allowance litre allowance 45,000 ORL \$0.43 \$19,350 50% \$9,675 \$9, Waste fuel allowance Waste batteries allowance allowance - includes fee and transportation allow 1 AE \$4,500.00 \$4,500 50% \$51,600										\$0
Waste fuel allowance allowance - includes fee and transportation allow litre allow 240,000 ORL allow \$0.43 \$103,200 \$50% \$51,600 \$50 \$51,600 \$51,600 \$50 \$51,600 \$51,600 \$50 \$51,600 \$50 \$51,600 \$50 \$52,250 \$22,250 \$										
Waste batteries										\$9,675
Assay & environmental lab reagents										\$51,600
Includes fee and transportation - as per Phase 1 approved RECLAIM allow 1 AE \$10,000.00 \$10,000 50% \$5,000 \$5,0		allowance - includes lee and transportation		1 F				50%		\$2,250 \$0
Machine shop paints, solvents etc.	ssay & environmental lab reagents	includes fee and transportation - as per	kg		#IN/A	\$0.00	\$0		φU	φU
Contam. soil investigation - Phase 1 approved RECLAIM allow 1 AE \$20,000.00 \$20,000 50% \$10,000 \$10, 000	achine shop paints, solvents etc.	Phase 1 approved RECLAIM	allow	1 A	AΕ	\$10,000.00	\$10,000	50%	\$5,000	\$5,000
Nuclear sources allow #N/A \$0.00 \$0 \$0 Cher hazardous materials HAZARDOUS MATERIALS Transportation to disposal facility Disposal fees business allow 1 AE \$20,000.00 \$20,000 \$0% \$10,000 \$10	lycol		allow	1 A	AΕ	\$20,000.00	\$20,000	50%	\$10,000	\$10,000
Includes fee and transportation - as per Phase 1 approved RECLAIM allow 1 AE \$20,000.00 \$20,000 50% \$10,000 \$1	rocess reagents		kg		#N/A	\$0.00	\$0		\$0	\$0
Other hazardous materials	uclear sources		allow		#N/A	\$0.00	\$0		\$0	\$0
HAZARDOUS MATERIALS Transportation to disposal facility Disposal fees Cother Contam. soil investigation - Phase 2 Contam. soil investigation - Phase 2 Contam. soil investigation - Phase 2 Contam. soil investigation - Phase 1 Excavate and transport to onsite landfarm (Site fuel, power plant, Mine maintenance shop) Assumed quantities Kg 30000 PCRL \$0.45 \$13,500 \$4,650 \$50% \$2,325 \$2, \$2, \$3000 \$40,000 \$40,000 \$40,000 \$40,000 \$50% \$20,000 \$20, \$20,000 \$20, \$20,000 \$20, \$20,						***	***	=00/	***	***
Transportation to disposal facility kg 30000 PCRL \$0.45 \$13,500 50% \$6,750 \$6, 500 \$6,750 \$6, 500 \$1,500		Phase 1 approved RECLAIM	allow	1 <i>P</i>	AE.	\$20,000.00	\$20,000	50%	\$10,000	\$10,000
Disposal fees			ka	30000 F	PCRI	\$0.45	\$13 500	50%	\$6.750	\$6,750
Other Phase 1 approved RECLAIM allow 1 AE \$40,000.00 \$40,000 50% \$20,000 \$3,750		supervision of hazmat abatement - as per								\$2,325
Contam. soil investigation - Phase 1 More money required an ESA program - as per Phase 1 approved RECLAIM allow 1 AE \$100,000.00 \$100,000 50% \$50,000 \$50, CONTAMINATED SOIL REMOVAL Excavate and transport to onsite landfarm (Site fuel, power plant, Mine maintenance shop) Assumed quantities m3 5000 SC4L \$9.30 \$46,500 50% \$23,250 \$23, Manage PHC contaminated soil in onsite	ther		allow	1 A	AΕ	\$40,000.00	\$40,000	50%	\$20,000	\$20,000
More money required an ESA program - as per Phase 1 approved RECLAIM allow 1 AE \$100,000.00 \$100,000 50% \$50,000 \$50, \$50,000 \$50, \$50,000 \$50, \$50,	ONTAMINATED SOILS									
Contam. soil investigation - Phase 2 per Phase 1 approved RECLAIM allow 1 AE \$100,000.00 \$100,000 50% \$50,000 \$50, CONTAMINATED SOIL REMOVAL Excavate and transport to onsite landfarm (Site fuel, power plant, Mine maintenance shop) Assumed quantities m3 5000 SC4L \$9.30 \$46,500 50% \$23,250 \$23, Manage PHC contaminated soil in onsite	ontam. soil investigation - Phase 1		each	1 0	CS1L	\$7,500.00	\$7,500	50%	\$3,750	\$3,750
CONTAMINATED SOIL REMOVAL Excavate and transport to onsite landfarm (Site fuel, power plant, Mine maintenance shop) Assumed quantities m3 5000 SC4L \$9.30 \$46,500 50% \$23,250 \$23, Manage PHC contaminated soil in onsite						****	****	=00/		*== ***
Excavate and transport to onsite landfarm (Site fuel, power plant, Mine maintenance shop) Assumed quantities m3 5000 SC4L \$9.30 \$46,500 50% \$23,250 \$23, Manage PHC contaminated soil in onsite	•	per Phase 1 approved RECLAIM	allow	1 <i>P</i>	AE.	\$100,000.00	\$100,000	50%	\$50,000	\$50,000
(Site fuel, power plant, Mine maintenance shop) Assumed quantities m3 5000 SC4L \$9.30 \$46,500 50% \$23,250 \$23, Manage PHC contaminated soil in onsite										
shop) Assumed quantities m3 5000 SC4L \$9.30 \$46,500 50% \$23,250 \$23, Manage PHC contaminated soil in onsite										
		Assumed quantities	m3	5000 S	SC4L	\$9.30	\$46,500	50%	\$23,250	\$23,250
landfarm m3 5000 CSRL \$47.00 \$235,000 50% \$117,500 \$117,			m3	5000 (CDI	\$47.00	\$235,000	50%	\$117,500	\$117,500
removal of remediated soils from Whale Tail		removal of remediated soils from Whale Tail	1110	0000 0	JOINE	Ψ+7.00	Ψ200,000	0070	Ψ117,000	ψ117,000
landfarm - remediated soils to be used for		landfarm - remediated soils to be used for								
		reclamation activities		5,000 S				50%		\$12,750
Reagents/stabilizing agent m2 #N/A \$0.00 \$0 \$0	eagents/stabilizing agent	All	m2		#N/A	\$0.00	\$0		\$0	\$0
Allowance for heavy oil impacts (10% of light fraction) - as per Phase 1 approved										
	xcavate and transport to offsite facility		m3	500 A	ΑE	\$155.00	\$77.500	50%	\$38.750	\$38,750
	•									\$2,375
CONTAMINATED SOIL VERY LOW PERMEABILITY COVER	ONTAMINATED SOIL VERY LOW PERM									
Supply geomembrane, HDPE, ES3, GCL m2 #N/A \$0.00 \$0 \$0									-	\$0
Upper and lower bedding layers m3 #N/A \$0.00 \$0 \$0 lnstall geomembrane, HDPE, ES3, GCL m2 #N/A \$0.00 \$0 \$0										\$0 \$0
Install geomembrane, HDPE, ES3, GCL m2 #N/A \$0.00 \$0 \$0 Erosion protection layer m3 #N/A \$0.00 \$0 \$0										\$0 \$0
Vegetate m2 #N/A \$0.00 \$0 \$0	egetate				#N/A	\$0.00	\$0		\$0	\$0
Install infiltration/seepage instrumentation allow #N/A \$0.00 \$0 \$0			allow							\$0
Other #N/A \$0.00 \$0 \$0 OTHER					#N/A	\$0.00	\$0		\$0	\$0
#N/A \$0.00 \$0 \$0	ITILIX				#N/A	\$0.00	\$0		\$0	\$0
Total \$899,779 \$384,775 \$515,0									\$384,775	\$515,003
						% of Total			43%	57%

1 Capital Expenditures and Short Term Water Treatment identified in 'Instructions' worksheet

ACTIVITY/MATERIAL	Notes	Units	Quantity	Cost Code	Unit Cost	Co
BREACH DYKE EMBANKMENT						
Remove (excavate) fill	Assumed a total of 5 breaches: 3 on Whale Tail Dyke, 1 on Mammoth Dyke, 1 on WRSF Dyke. Total dykes material will be removed and placed in the WT WRSF	m3	12,500	SC3L	\$8.90	\$111,25
2 () ()	Breach IVR retention dikes D1, D2 and S3 including IVR diversion berm. Tota		40.500	SC3L	\$8.90	\$120.15
Remove (excavate) fill	dykes material will be removed and placed in the IVR WRSF	m3	13,500			
Contour water intake area		m3		#N/A	\$0.00	\$
STABILIZE SEDIMENT PONDS/WATER MANAGEMENT PONDS	up to elevation 158 m with NPAG					
Backfill GSP-1	(pond will not be lined)	m3	235,561	SB1I	\$4.30	\$1,012,91
	up to elevation 160 m with NPAG	0	200,001	00.2	ψ1.00	Ψ1,012,01
Backfill GSP-2	(pond will not be lined)	m3	361,050	SB1L	\$4.30	\$1,552,51
	Assumed					
Backfill GSP-3	(pond will not be lined)	m3	433,260	SB1L	\$4.30	\$1,863,01
Backfill former lakes within IVR Attenuation Pond	Backfill with NPAG the former A53 lake and small lake	m3	331,300		\$4.30	\$1,424,59
Sackilli former lakes within TVIV Attendation Forid	within pond area	1113	331,300	SB1L	ψ4.30	φ1,424,0
Doze & spread excavated material		m3		#N/A	\$0.00	;
/egetate spread material		ha		#N/A	\$0.00	:
Rip rap in channel base		each		#N/A	\$0.00	5
Remove sediments from WRSF ponds and place them in the landfi	Relocate to landfill - as per Phase 1 approved RECLAIM	allow	1	AE	\$10,000.00	\$10,00
REDIRECT RUNOFF/CONSTRUCT DIVERSION DITCHES						
Excavate ditches -soi	assumed 100 m - as per Phase 1 approved RECLAIM	m3	720	SC3L	\$8.90	\$6,40
Excavate ditches -rock		m3		#N/A	\$0.00	
Stabilize side slopes		m3		#N/A	\$0.00	5
Rip rap in channel base	assumed 100 m - as per Phase 1 approved RECLAIM	m3	220	RR2L	\$14.20	\$3,12
BREACH DITCHES					,	
Excavate breaches		m3		#N/A	\$0.00	9
Backfill/recontour Amaruq Exploration diversion ditch	as per NWB Water Licence 2BB-MEA1828	m3	50	RB3H	\$17.80	\$890
Backfill/recontour	as per Phase 1 approved RECLAIM	m3	44,130	SB3L	\$5.10	\$225,063
	New IVR WRSF, expansion of WT WRSF and WT Ore Pile drainage collection					
Backfill/recontour	system, channel length measured from Figure 1.1.1 = 6700 m (assumed volume of 20,100m3). Assumed 30% of this volume was for recontour of channels to restore drainage path (remaining assumed that will be filled with sediments with time) -	m3	6,030	SB3L	\$5.10	\$30,753
	similar to Phase 1 assumption	_				
nstall flow dissipation		m3		#N/A	\$0.00	\$
Vegetate remainder of ditch		m2		#N/A	\$0.00	\$
DECOMMISSION FRESH WATER SUPPLY						
Breach embankment		m		#N/A	\$0.00	\$
Remove pump	Nemo Lake and Whale Tail (South Basin) - as per Phase 1 approved RECLAIM	LS	1	EA	\$20,000.00	\$20,00
Remove pipeline	Nemo Lake and Whale Tail (South Basin) - as per Phase 1 approved RECLAIM	LS	1	EA	\$40,000.00	\$40,00
Remove pump	Mammoth Lake (new intake, water to be used for explosive mixing)	LS	1	EA	\$10,000.00	\$10,00
Remove pipeline	to explosive mixing	LS	1	EA	\$5,000.00	\$5,00
WATER CONTROL IN RECLAMATION QUARRY						
nstall pumping system		LS		#N/A	\$0.00	5
Remove pumping system		LS		#N/A	\$0.00	5
REMOVE PIPELINES						
Remove pipes		m		#N/A	\$0.00	9
Concrete plug deep pipes		m3		#N/A	\$0.00	9
Remove discharge diffusers	2 at Whale Tail South Basin and 1 at Mammoth Lake	LS	3	#N/A	\$20,000.00	\$60,00
	2 at Whate fair Court Basinana Fat Warmhour Earle	LO	3	#IN/A	φ20,000.00	φυυ,υι
GROUNDWATER COLLECTION SYSTEM				//5.1/.5	***	
Excavate/install sumps		m3		#N/A	\$0.00	\$
nstall pumping wells		m3		#N/A	\$0.00	5
nstall pumps/pipelines/power supply		LS		#N/A	\$0.00	
CONSTRUCT CONTAMINATED WATER STORAGE POND						
Excavate pond		m3		#N/A	\$0.00	5
Doze & spread excavated material		m3		#N/A	\$0.00	5
/egetate spread material		ha		#N/A	\$0.00	
Bedding layer		m3		#N/A	\$0.00	,
Supply geomembrane		m2		#N/A	\$0.00	
nstall geomembrane		m2		#N/A	\$0.00	
Erosion protection layer		m3		#N/A	\$0.00	
CONSTRUCT PASSIVE TREATMENT SYSTEM (e.g. Constructed We	fland)	1110		#1V/A	φυ.υυ	•
CONSTRUCT PASSIVE TREATMENT SYSTEM (e.g. Constructed We Construct access roads	uana)	km		#N/A	\$0.00	,
				#N/A #N/A		
nstall HDPE piping system from collection pond		m 			\$0.00	
nter-cell flow structures		allow		#N/A	\$0.00	
nstall liners		m2		#N/A	\$0.00	
nstall growth media		m3		#N/A	\$0.00	:
Netland vegetation		ha		#N/A	\$0.00	5
CONSTRUCT WATER TREATMENT PLANT						
Build treatment plant		LS		#N/A	\$0.00	;
Build sludge containment facility		LS		#N/A	\$0.00	;

For cost of long-term/post-closure water treatment see "WATER TREATMENT" Worksheet"

1 Post Closure Water Treatment - Identified as long term/post-closure in 'Instructions' worksheet

A OTD //TV/MATERIAL				Cost		
ACTIVITY/MATERIAL	Notes	Units	Quantity	Code	Unit Cost	Cost
ADDITION OF REAGENTS TO WTP		,		// ***	***	•
H2O2		kg		#N/A	\$0.00	\$0
lime		kg		#N/A	\$0.00	\$0
ferric sulphate		kg		#N/A	\$0.00	\$0
ferrous sulphate		kg		#N/A	\$0.00	\$0
flocculents		kg		#N/A	\$0.00	\$0
Other		kg		#N/A	\$0.00	\$0
LABOUR AND SUPPLIES						
Annual fuel		litres		#N/A	\$0.00	\$0
Annual power		kW-h		#N/A	\$0.00	\$0
Electrician/mechanic to maintain treatment plant		allow		#N/A	\$0.00	\$0
Equipment maintenance and parts		allow		#N/A	\$0.00	\$0
Misc. supplies, hoses, tools		allow		#N/A	\$0.00	\$0
Communications		allow		#N/A	\$0.00	\$0
Other				#N/A	\$0.00	\$0
WATER MANAGEMENT						
Water Treatment (reagents, equip. Op., labour)		m3		#N/A	\$0.00	\$0
Water pumping from sumps and ponds to treatment plant		allow		#N/A	\$0.00	\$0
Annual Treatment Plant Servicing		manhours		#N/A	\$0.00	\$0 \$0
Treatment Plant Servicing Travel Allowance (Round Trip Flight/person)		visits		#N/A	\$0.00	\$0
WTP WATER SAMPLING AND ANALYSES				// ***	40.00	00
Sampling equipment		allow		#N/A	\$0.00	\$0
Analyses		allow		#N/A	\$0.00	\$0
Shipping to laboratory		allow		#N/A	\$0.00	\$0
Reporting		allow		#N/A	\$0.00	\$0
Other				#N/A	\$0.00	\$0
SITE ACCESS						
Road maintenance (incl. snow removal)		allow		#N/A	\$0.00	\$0
Winter road tariff		allow		#N/A	\$0.00	\$0
Truck rental		allow		#N/A	\$0.00	\$0
Air support		allow		#N/A	\$0.00	\$0
			-	Annual water treatment costs		\$0
	No treatment is required as per water quality model predictions results.See for					
Number of contractor to the standard of the st	example Sections 5.2 and 5.2.9.9 of the ICRP for additional information/details.		0			
Number of years of water treatment	IONE for additional information/details.	years	0		Total	\$(

1 Interim Care and Maintenance

ACTIVITY/MATERIAL	Notes	Units	Quantity	Cost Code	Unit Cost	Cost
INTERIM CARE & MAINTENANCE			-			
	one skilled labourer - 4 months + 12 days					
on-site caretaker	cross-shift travel, 10 hr per day	hours	1320	lab-sl	41	\$54,120
	from Amaruq Exploration NWB Water					
	Licence 2BB-MEA1828 (approximate 40%					
	to account for the works transferred from					
	licence to this estimate considering that ICM for Amaruq Exploration was 18					
on-site caretaker	months [1.5 years])	hours	120	lab-sl	41	\$4,920
extra personnel	1 - 7 - 1/	hours		lab-sl	41	\$0
-electrician		hours	0	elech	95	\$0
	maintaining pump systems - 4 months +					**
-mechanic	12 days cross-shift travel, 10 hr per day	hours	1320	mechh	72.85	\$96,162
annual fuel	as per Phase 1 approved RECLAIM	litre	10000	fcdh	1.39	\$13,900
	from Amaruq Exploration NWB Water					
	Licence 2BB-MEA1828 (approximate 40%					
	to account for the works transferred from licence to this estimate considering that					
	ICM for Amaruq Exploration was 18					
annual fuel	months [1.5 years])	litre	90	fcdh	1.39	\$125
misc. supplies	as per Phase 1 approved RECLAIM	allow	240	accmh	175	\$42,000
pick-up truck	two trucks for full summer - daily rate	each	240	days	150	\$36,000
	from Amaruq Exploration NWB Water			-		
	Licence 2BB-MEA1828 (approximate 40%					
	to account for the works transferred from					
	licence to this estimate considering that ICM for Amaruq Exploration was 18					
pick-up truck	months [1.5 years])	each	12	days	150	\$1,800
small dozer		allow		#N/A	0	\$0
small excavator		allow		#N/A	0	\$0
snow machine		allow		#N/A	0	\$0
communications		allow	1	#N/A	5000	\$5,000
	Site (\$25K) and AWR (\$2.5k) Reporting -					
SNP/AEMP water sampling & reporting	as per Phase 1 approved RECLAIM	each	1	#N/A	27500	\$27,500
	Site (\$25K) and AWR (\$1k) Reporting - as			//5.1/6	00000	#00.000
geotechnical assessment	per Phase 1 approved RECLAIM	each	1	#N/A	26000	\$26,000
interim water treatment	pit flooding, no effluent from Amaruq Exploration NWB Water	each		#N/A	0.0001	\$0
	Licence 2BB-MEA1828 (approximate 40%					
	to account for the works transferred from					
	licence to this estimate considering that					
	ICM for Amaruq Exploration was 18					
Environmental sampling & reporting	months [1.5 years])	each	6	#N/A	1000	\$6,000
	from Amaruq Exploration NWB Water Licence 2BB-MEA1828 (approximate 40%					
	to account for the works transferred from					
	licence to this estimate considering that					
	ICM for Amaruq Exploration was 18					
geotechnical assessment	months [1.5 years])	each	6	#N/A	400	\$2,400
other		each		#N/A	0	\$0
				Interim C	&M Cost	\$315,927
Number of years of IC	CM as per Phase 1 approved RECLAIM	years	3		Total	\$947,781

1 Post-Closure Monitoring & Maintenance:

	N . 4			ost		
ACTIVITY/MATERIAL	Notes	Units Q	uantity Co	ode	Unit Cost	Cost
MONITORING & INSPECTIONS						
Annual geotechnical inspection		each	1 VIS		\$11,000.00	\$11,000
Surface water sampling		each	2 WSI	Н	\$10,000.00	\$20,000
Ground water sampling		each	2 WSI	Η	\$10,000.00	\$20,000
	from Amaruq Exploration NWB Water Licence 2BB-MEA1828 (approximate 40% to account for the works transferred from licence to this estimate considering that Post- closure period was 2 years and no discount					
Surface water sampling	rate was used for Amaruq Exploration) Licence 2BB-MEA1828 (considering that Post-closure period was 2 years and no discount rate was used for Amaruq	each	0.0985 WSI	Н	\$10,000.00	\$985
Ground water sampling	Exploration) from Amaruq Exploration NWB Water Licence 2BB-MEA1828 (approximate 40% to account for the works transferred from licence to this estimate considering that Post- closure period was 2 years and no discount	each	0.28 WSI	H	\$10,000.00	\$2,800
Survey inspection	rate was used for Amaruq Exploration)	each	0.0985 AE		\$30,000.00	\$2,955
Receiving/downstream water sampling	Site (\$100K) +AWR (\$5K) - as per Phase 1	each	2 WSI	Н	\$10,000.00	\$20,000
Monitoring program	approved RECLAIM	each	1 AE		\$105,000.00	\$105,000
Survey inspection		each	#1	N/A	\$0.00	\$0
Regulatory costs*		each	#1	N/A	\$0.00	\$0
Site water monitoring (AEMP and SNP)		each	#1	N/A	\$0.00	\$0
- Active closure and flooding		each	#1	N/A	\$0.00	\$0
- Post pit flooding		each	#1	N/A	\$0.00	\$0
Air Quality Monitoring Program (AQMP)		each	#1	N/A	\$0.00	\$0
Wildlife Effects Monitoring Program (WEN	MP)	each	#1	N/A	\$0.00	\$0
Vegetation Monitoring	•	each	#1	N/A	\$0.00	\$0
Other			#1	N/A	\$0.00	\$0
COVER MAINTENANCE						
Repair erosion - infill gullies		allow	#1	N/A	\$0.00	\$0
Repair erosion - upgrade diversion ditche	es	allow	#1	N/A	\$0.00	\$0
Remove problem vegetation		allow	#1	N/A	\$0.00	\$0
Repair animal damage		allow	#1	N/A	\$0.00	\$0
Repair/upgrade access controls		allow	#1	N/A	\$0.00	\$0
Other			#1	N/A	\$0.00	\$0
SPILLWAY MAINTENANCE						
Repair erosion		m3	#1	N/A	\$0.00	\$0
Clear spillway		each	#1	N/A	\$0.00	\$0
CWTS MAINTENANCE						
Maintain flow, restore vegetation		allow	#1	N/A	\$0.00	\$0
WATER TREATMENT						
Water treatment - refer to water treatmen	t tab	each	1 WT	tab	\$0.00	\$0
POST-CLOSURE WATER TREATMENT						
Subtotal, Annual post-closure costs						\$182,740
Discount rate for calculation of net preser	nt value of post-closure cost, % Refer to memo on Post-Closure Monitoring		3	3.00%		
Number of years of post-closure activity	from Agnico Eagle for details			20	years	
Present Value of payment stream						\$2,718,710

^{*}Regulatory costs - annual reporting, management plans, progress reports etc.

1 Mobilization/Demobilization:

	Nataa		Quantit Cost	Unit Coot	0
ACTIVITY/MATERIAL	Notes	Units	y Code	Unit Cost	Cos
MOBILIZE HEAVY EQUIPMENT					
Excavators	assume three excavators mobilized from Baker Lake - equipment cost in transit	hrs	12 exc-s	190.00	\$2,280
Dump trucks	assume six dump trucks mobilized from Baker Lake - equipment time in transit	hrs	24 truck-s	225.00	\$5,400
Dozers	assume three dozers mobilized from Baker Lake - equipment time in transit	hrs	12 dozersL	260.00	\$3,120
Demolition shears	assume one set of shears mobilized from Baker Lake - equipment time in transit	hrs	4	200.00	\$800
Crane	assume one crane mobilized from Baker Lake - equipment time in transit	hrs	4	250.00	\$1,000
Loader	assume one loader mobilized from Baker Lake - equipment time in transit	hrs	4 load-s	175.00	\$70
Float truck	Trip out and back from Baker Lake for each piece (except trucks)	hrs	60 truck-II	300.00	\$18,000
Light duty vehicles	assume four trucks mobilized from Baker Lake - equipment time in transit	hrs	16	25.00	\$40
MOBILIZE MISC. EQUIPMENT	''				
Pump shipping		each	#N/A	0	\$1
Pipe shipping			#N/A	0	\$1
ripe shipping	An allowance to cover the cost of purchase of small	m	#IN/A	U	φı
	tools, equipment and the like as may be required to complete the decommissioning				
Minor tools and equipment	works - as per Phase 1 approved RECLAIM	allow	1 #N/A	50000	\$50,000
willor tools and equipment	Worke do per rilado i approved (Cocium	anow	1 #14/74	30000	ψ50,00
Truck tires		allow	#N/A	0	\$1
Other			#N/A	0	\$1
MOBILIZE CAMP			TI W/F		Ψ
				_	
Maintain Camp Accommodations		allow	#N/A	0	\$1
Reclamation activities		allow	#N/A	0	\$1
Long term reclamation activities (eg pump flooding)		allow	#N/A	0	\$
MOBILIZE WORKERS					
Reclamation activities - transport	as per Phase 1 approved RECLAIM - plus 30% for the Expansion Project	manhours	788 AE	3300	\$2,599,740
					+=,,-
	ten workers two hours two trips + AWR time (168+6) - as per Phase 1 approved				
Reclamation activities - travel time	RECLAIM - plus 30% for the Expansion Project	inhours	28587 AE	80	\$2,286,960
	NECEMBER Plus 30 % for the Expansion Floject				
Reclamation activities - transport	from Amaruq Exploration NWB Water Licence 2BB-MEA1828 (approximate 40% to	each	#N/A	0	\$0
Reclamation activities - travel time	account for the works transferred from licence to this estimate)	inhours	4 AE	80	\$320
recianiation activities - traver time	account for the works transferred from licence to this estimate)	illiours	4 AE	00	φ320
Long term reclamation activities (eg pump flooding) - travel time	as per Phase 1 approved RECLAIM	manhours	3370 #N/A	80	\$269,568
	as per Phase 1 approved RECLAIM - plus 30% for the Expansion Project	each	94 AE	3300	\$308,880
Long term reclamation activities (eg pump flooding) - transport Monitoring Airfare	as per mase i approved NECEMINI - plus 30 % for the Expansion moject				
9		each	#N/A	0	\$0
WORKER ACCOMODATIONS	0" (40700): AND (50)				
	Site (13786)+AWR (56) - as per Phase 1 approved RECLAIM - plus 30% for the				
DI	Expansion Project		4700F A COM	400	£4 700 400
Reclamation activities	Same unit rate is used in Meadowbank Mine financial security	man-days	17995 ACCML	100	\$1,799,460
Destauration automica	from Amaruq Exploration NWB Water Licence 2BB-MEA1828 (approximate 40% to		00 4004	400	#0.000
Reclamation activities	account for the works transferred from licence to this estimate)	man-days	88 ACCML	100	\$8,800
Long term reclamation activities (eg pump flooding)		manmonths	#N/A	0	\$0
MOBILIZE FUEL					
	assume sufficient fuel is on site to complete the work - as per Phase 1 approved			_	_
Fuel freight - reclamation activities	RECLAIM	litre	#N/A	0	\$1
F 6	assume sufficient fuel is on site to complete the work - as per Phase 1 approved	1:4	481/8	0	
Fuel freight - long term reclamation activities	RECLAIM from Amaruq Exploration NWB Water Licence 2BB-MEA1828 (approximate 40% to	litre	#N/A	U	\$0
Fuel freight - reclamation activities	account for the works transferred from licence to this estimate)	litre	10000 FCDH	1.39	\$13,900
	account for the works transferred from licence to this estimate)				
Fuel freight accommodations		litre	#N/A	0	\$0
WINTER ROAD					
Construction and operation		km	#N/A	0	\$1
Limited winter use		km	#N/A	0	\$1
Winter road tariff		km	#N/A	0	\$(
DEMORIUSE LIEANA/ FOLUBATAIT					
DEMOBILIZE HEAVY EQUIPMENT		hrs	12 exc-s	190.00	\$2,28
			0.0-3	225.00	\$5,40
Excavators	assume three excavators mobilized from Baker Lake - equipment cost in transit	hre	24 truck c	220.00	\$3,40
Excavators Dump trucks	assume six dump trucks mobilized from Baker Lake - equipment time in transit	hrs	24 truck-s	000.00	
Excavators Dump trucks Dozers	assume six dump trucks mobilized from Baker Lake - equipment time in transit assume three dozers mobilized from Baker Lake - equipment time in transit	hrs	12 dozersL	260.00	
Excavators Dump trucks Dozers Demolition shears	assume six dump trucks mobilized from Baker Lake - equipment time in transit assume three dozers mobilized from Baker Lake - equipment time in transit assume one set of shears mobilized from Baker Lake - equipment time in transit	hrs hrs	12 dozersL 4	200.00	\$80
Excavators Dump trucks Dozers Demolition shears Crane	assume six dump trucks mobilized from Baker Lake - equipment time in transit assume three dozers mobilized from Baker Lake - equipment time in transit assume one set of shears mobilized from Baker Lake - equipment time in transit assume one crane mobilized from Baker Lake - equipment time in transit	hrs hrs hrs	12 dozersL 4 4	200.00 250.00	\$800 \$1,000
Excavators Dump trucks Dozers Demolition shears Crane	assume six dump trucks mobilized from Baker Lake - equipment time in transit assume three dozers mobilized from Baker Lake - equipment time in transit assume one set of shears mobilized from Baker Lake - equipment time in transit	hrs hrs	12 dozersL 4	200.00	\$800 \$1,000
Excavators Dump trucks Dozers Demolition shears Crane Loader	assume six dump trucks mobilized from Baker Lake - equipment time in transit assume three dozers mobilized from Baker Lake - equipment time in transit assume one set of shears mobilized from Baker Lake - equipment time in transit assume one crane mobilized from Baker Lake - equipment time in transit	hrs hrs hrs	12 dozersL 4 4	200.00 250.00	\$800 \$1,000 \$700
Excavators Dump trucks Dozers Demolition shears Crane Loader Float truck	assume six dump trucks mobilized from Baker Lake - equipment time in transit assume three dozers mobilized from Baker Lake - equipment time in transit assume one set of shears mobilized from Baker Lake - equipment time in transit assume one crane mobilized from Baker Lake - equipment time in transit assume one loader mobilized from Baker Lake - equipment time in transit Trip out and back from Baker Lake for each piece (except trucks)	hrs hrs hrs hrs	12 dozersL 4 4 4 load-s	200.00 250.00 175.00	\$800 \$1,000 \$700 \$18,000
Excavators Dump trucks Dozers Demolition shears Crane Loader Illoat truck Light duty vehicles	assume six dump trucks mobilized from Baker Lake - equipment time in transit assume three dozers mobilized from Baker Lake - equipment time in transit assume one set of shears mobilized from Baker Lake - equipment time in transit assume one crane mobilized from Baker Lake - equipment time in transit assume one loader mobilized from Baker Lake - equipment time in transit	hrs hrs hrs hrs hrs	12 dozersL 4 4 4 load-s 60 truck-ll 16	200.00 250.00 175.00 300.00 25.00	\$800 \$1,000 \$700 \$18,000 \$400
Excavators Dump trucks Dozers Demolition shears Crane Loader Float truck Light duty vehicles	assume six dump trucks mobilized from Baker Lake - equipment time in transit assume three dozers mobilized from Baker Lake - equipment time in transit assume one set of shears mobilized from Baker Lake - equipment time in transit assume one crane mobilized from Baker Lake - equipment time in transit assume one loader mobilized from Baker Lake - equipment time in transit Trip out and back from Baker Lake for each piece (except trucks)	hrs hrs hrs hrs	12 dozersL 4 4 4 load-s 60 truck-ll	200.00 250.00 175.00 300.00	\$800 \$1,000 \$700 \$18,000
Excavators Dump trucks Dozers Demolition shears Crane Loader Float truck Light duty vehicles	assume six dump trucks mobilized from Baker Lake - equipment time in transit assume three dozers mobilized from Baker Lake - equipment time in transit assume one set of shears mobilized from Baker Lake - equipment time in transit assume one crane mobilized from Baker Lake - equipment time in transit assume one loader mobilized from Baker Lake - equipment time in transit Trip out and back from Baker Lake for each piece (except trucks)	hrs hrs hrs hrs hrs kmtonne	12 dozersL 4 4 4 load-s 60 truck-ll 16 #N/A	200.00 250.00 175.00 300.00 25.00	\$800 \$1,000 \$700 \$18,000 \$400 \$6
Excavators Dump trucks Dozers Demolition shears Crane Loader Float truck Light duty vehicles Other DEMOBILIZE CAMP	assume six dump trucks mobilized from Baker Lake - equipment time in transit assume three dozers mobilized from Baker Lake - equipment time in transit assume one set of shears mobilized from Baker Lake - equipment time in transit assume one crane mobilized from Baker Lake - equipment time in transit assume one loader mobilized from Baker Lake - equipment time in transit Trip out and back from Baker Lake for each piece (except trucks)	hrs hrs hrs hrs hrs	12 dozersL 4 4 4 load-s 60 truck-ll 16	200.00 250.00 175.00 300.00 25.00	\$800 \$1,000 \$700 \$18,000 \$400 \$6
Excavators Dump trucks Dozers Demolition shears Crane Loader Float truck Light duty vehicles Other DEMOBILIZE CAMP	assume six dump trucks mobilized from Baker Lake - equipment time in transit assume three dozers mobilized from Baker Lake - equipment time in transit assume one set of shears mobilized from Baker Lake - equipment time in transit assume one crane mobilized from Baker Lake - equipment time in transit assume one loader mobilized from Baker Lake - equipment time in transit Trip out and back from Baker Lake for each piece (except trucks)	hrs hrs hrs hrs hrs kmtonne	12 dozersL 4 4 4 load-s 60 truck-ll 16 #N/A	200.00 250.00 175.00 300.00 25.00	\$800 \$1,000 \$700 \$18,000 \$400 \$6
DEMOBILIZE HEAVY EQUIPMENT Excavators Dump trucks Dozers Demolition shears Crane Loader Float truck Light duty vehicles Other DEMOBILIZE CAMP DEMOBILIZE WORKERS	assume six dump trucks mobilized from Baker Lake - equipment time in transit assume three dozers mobilized from Baker Lake - equipment time in transit assume one set of shears mobilized from Baker Lake - equipment time in transit assume one crane mobilized from Baker Lake - equipment time in transit assume one loader mobilized from Baker Lake - equipment time in transit Trip out and back from Baker Lake for each piece (except trucks)	hrs hrs hrs hrs hrs kmtonne	12 dozersL 4 4 4 load-s 60 truck-ll 16 #N/A	200.00 250.00 175.00 300.00 25.00	\$800 \$1,000 \$700 \$18,000 \$400 \$6
Excavators Dump trucks Dozers Demolition shears Crane Loader Float truck Light duty vehicles Other DEMOBILIZE CAMP	assume six dump trucks mobilized from Baker Lake - equipment time in transit assume three dozers mobilized from Baker Lake - equipment time in transit assume one set of shears mobilized from Baker Lake - equipment time in transit assume one crane mobilized from Baker Lake - equipment time in transit assume one loader mobilized from Baker Lake - equipment time in transit Trip out and back from Baker Lake for each piece (except trucks)	hrs hrs hrs hrs hrs kmtonne	12 dozersL 4 4 4 load-s 60 truck-ll 16 #N/A	200.00 250.00 175.00 300.00 25.00	\$800 \$1,000 \$700 \$18,000 \$400 \$4
Excavators Dump trucks Dozers Demolition shears Crane Loader Float truck Light duty vehicles Other DEMOBILIZE CAMP	assume six dump trucks mobilized from Baker Lake - equipment time in transit assume three dozers mobilized from Baker Lake - equipment time in transit assume one set of shears mobilized from Baker Lake - equipment time in transit assume one crane mobilized from Baker Lake - equipment time in transit assume one loader mobilized from Baker Lake - equipment time in transit Trip out and back from Baker Lake for each piece (except trucks) assume four trucks mobilized from Baker Lake - equipment time in transit cost in mobilization of workers - as per Phase 1 approved RECLAIM	hrs hrs hrs hrs hrs kmtonne	12 dozersL 4 4 4 load-s 60 truck-ll 16 #N/A #N/A	200.00 250.00 175.00 300.00 25.00 0	\$80 \$1,00 \$70 \$18,00 \$40 \$
Excavators Dump trucks Dozers Demolition shears Crane Loader Float truck Light duty vehicles Other DEMOBILIZE CAMP DEMOBILIZE WORKERS crew travel time	assume six dump trucks mobilized from Baker Lake - equipment time in transit assume three dozers mobilized from Baker Lake - equipment time in transit assume one set of shears mobilized from Baker Lake - equipment time in transit assume one crane mobilized from Baker Lake - equipment time in transit assume one loader mobilized from Baker Lake - equipment time in transit Trip out and back from Baker Lake for each piece (except trucks) assume four trucks mobilized from Baker Lake - equipment time in transit cost in mobilization of workers - as per Phase 1 approved RECLAIM from Amaruq Exploration NWB Water Licence 2BB-MEA1828 (approximate 40% to	hrs hrs hrs hrs hrs hrs kmtonne allow	12 dozersL 4 4 4 load-s 60 truck-II 16 #N/A #N/A	200.00 250.00 175.00 300.00 25.00 0	\$800 \$1,000 \$700 \$18,000 \$400 \$4
Excavators Dump trucks Dozers Demolition shears Crane Loader Float truck Light duty vehicles DEMOBILIZE CAMP DEMOBILIZE WORKERS Crew travel time	assume six dump trucks mobilized from Baker Lake - equipment time in transit assume three dozers mobilized from Baker Lake - equipment time in transit assume one set of shears mobilized from Baker Lake - equipment time in transit assume one crane mobilized from Baker Lake - equipment time in transit assume one loader mobilized from Baker Lake - equipment time in transit Trip out and back from Baker Lake for each piece (except trucks) assume four trucks mobilized from Baker Lake - equipment time in transit cost in mobilization of workers - as per Phase 1 approved RECLAIM	hrs hrs hrs hrs hrs hrs kmtonne allow mandays manhours	12 dozersL 4 4 load-s 60 truck-ll 16 #N/A #N/A 4 #N/A	200.00 250.00 175.00 300.00 25.00 0	\$800 \$1,000 \$700 \$18,000 \$400 \$1 \$1
Excavators Dump trucks Dozers Demolition shears Crane Loader Float truck Light duty vehicles Other DEMOBILIZE CAMP DEMOBILIZE WORKERS crew travel time crew travel time crew transportation	assume six dump trucks mobilized from Baker Lake - equipment time in transit assume three dozers mobilized from Baker Lake - equipment time in transit assume one set of shears mobilized from Baker Lake - equipment time in transit assume one crane mobilized from Baker Lake - equipment time in transit assume one loader mobilized from Baker Lake - equipment time in transit Trip out and back from Baker Lake for each piece (except trucks) assume four trucks mobilized from Baker Lake - equipment time in transit cost in mobilization of workers - as per Phase 1 approved RECLAIM from Amaruq Exploration NWB Water Licence 2BB-MEA1828 (approximate 40% to	hrs hrs hrs hrs hrs hrs kmtonne allow	12 dozersL 4 4 4 load-s 60 truck-II 16 #N/A #N/A	200.00 250.00 175.00 300.00 25.00 0	\$800 \$1,000 \$700 \$18,000 \$400 \$1 \$1
Excavators Dump trucks Dozers Demolition shears Crane Loader Float truck Light duty vehicles Other DEMOBILIZE CAMP DEMOBILIZE WORKERS crew travel time crew travel time crew transportation	assume six dump trucks mobilized from Baker Lake - equipment time in transit assume three dozers mobilized from Baker Lake - equipment time in transit assume one set of shears mobilized from Baker Lake - equipment time in transit assume one crane mobilized from Baker Lake - equipment time in transit assume one loader mobilized from Baker Lake - equipment time in transit Trip out and back from Baker Lake for each piece (except trucks) assume four trucks mobilized from Baker Lake - equipment time in transit cost in mobilization of workers - as per Phase 1 approved RECLAIM from Amaruq Exploration NWB Water Licence 2BB-MEA1828 (approximate 40% to	hrs hrs hrs hrs hrs hrs kmtonne allow mandays manhours	12 dozersL 4 4 load-s 60 truck-ll 16 #N/A #N/A 4 #N/A	200.00 250.00 175.00 300.00 25.00 0	\$80 \$1,00 \$70 \$18,00 \$40 \$ \$
Excavators Dump trucks Dozers Demolition shears Crane Loader Float truck Light duty vehicles Other DEMOBILIZE CAMP	assume six dump trucks mobilized from Baker Lake - equipment time in transit assume three dozers mobilized from Baker Lake - equipment time in transit assume one set of shears mobilized from Baker Lake - equipment time in transit assume one crane mobilized from Baker Lake - equipment time in transit assume one loader mobilized from Baker Lake - equipment time in transit Trip out and back from Baker Lake for each piece (except trucks) assume four trucks mobilized from Baker Lake - equipment time in transit cost in mobilization of workers - as per Phase 1 approved RECLAIM from Amaruq Exploration NWB Water Licence 2BB-MEA1828 (approximate 40% to	hrs hrs hrs hrs hrs hrs kmtonne allow mandays manhours	12 dozersL 4 4 load-s 60 truck-ll 16 #N/A #N/A 4 #N/A #N/A	200.00 250.00 175.00 300.00 25.00 0	\$80 \$1,00 \$70 \$18,00 \$40
Excavators Dump trucks Dozers Demolition shears Crane Loader Float truck Light duty vehicles Other DEMOBILIZE CAMP DEMOBILIZE WORKERS Crew travel time crew travel time crew transportation WINTER ROAD	assume six dump trucks mobilized from Baker Lake - equipment time in transit assume three dozers mobilized from Baker Lake - equipment time in transit assume one set of shears mobilized from Baker Lake - equipment time in transit assume one crane mobilized from Baker Lake - equipment time in transit assume one loader mobilized from Baker Lake - equipment time in transit Trip out and back from Baker Lake for each piece (except trucks) assume four trucks mobilized from Baker Lake - equipment time in transit cost in mobilization of workers - as per Phase 1 approved RECLAIM from Amaruq Exploration NWB Water Licence 2BB-MEA1828 (approximate 40% to	hrs hrs hrs hrs hrs hrs kmtonne allow mandays manhours each	12 dozersL 4 4 load-s 60 truck-il 16 #N/A #N/A 4 #N/A	200.00 250.00 175.00 300.00 25.00 0	\$800 \$1,000 \$700 \$18,000 \$400 \$6 \$6 \$6 \$320 \$1

Note: Labour costs not included under mobilization - included elsewhere